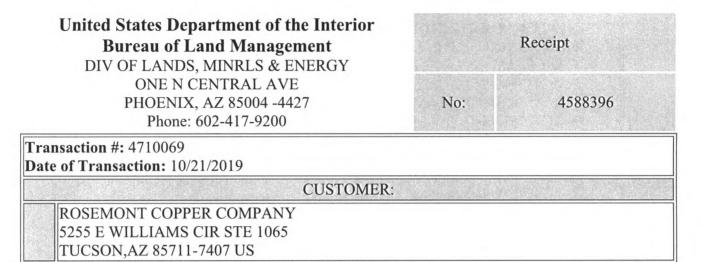
# **INITIAL RECEIPT**







LINE #	QTY	DESCRIPTION	REMARKS	UNIT PRICE	TOTAL
1	50.00	AMC457851/\$20.00, AMC457852/\$20.00,	「 <b>丁三 戸</b> のV 0 8 2019 系名 M		1000.00
2	50.00			- n/a -	2000.00

https://ilmocop0ap933.blm.doi.net/cgibin/cbsp/zorder

	LOCATABLE MINERALS / MINING CLAIMS-		
	NEW, UNADJUD, ONE OR MORE AUTH NOS /		
	NEW MINING CLAIMS LOCATION FEE		
	CASES: AMC457817/\$40.00, AMC457818/\$40.00,		
	AMC457819/\$40.00, AMC457820/\$40.00,		
	AMC457821/\$40.00, AMC457822/\$40.00,		
	AMC457823/\$40.00, AMC457824/\$40.00,		
	AMC457825/\$40.00, AMC457826/\$40.00,		
	AMC457827/\$40.00, AMC457828/\$40.00,		
	AMC457829/\$40.00, AMC457830/\$40.00,		
	AMC457831/\$40.00, AMC457832/\$40.00,		
	AMC457833/\$40.00, AMC457834/\$40.00,		
	AMC457835/\$40.00, AMC457836/\$40.00,		
	AMC457837/\$40.00, AMC457838/\$40.00,		
	AMC457839/\$40.00, AMC457840/\$40.00,		
	AMC457841/\$40.00, AMC457842/\$40.00,		
	AMC457843/\$40.00, AMC457844/\$40.00,		
	AMC457845/\$40.00, AMC457846/\$40.00,		
	AMC457847/\$40.00, AMC457848/\$40.00,		
	AMC457849/\$40.00, AMC457850/\$40.00,		
	AMC457851/\$40.00, AMC457852/\$40.00,		
	AMC457853/\$40.00, AMC457854/\$40.00,		
	AMC457855/\$40.00, AMC457856/\$40.00,		
	AMC457857/\$40.00, AMC457858/\$40.00,		
	AMC457859/\$40.00, AMC457860/\$40.00,		
	AMC457861/\$40.00, AMC457862/\$40.00,		
	AMC457863/\$40.00, AMC457864/\$40.00,		
	AMC457865/\$40.00, AMC457866/\$40.00		
3 50	0.00 LOCATABLE MINERALS / MINING CLAIMS-	- n/a -	8250.00
	NEW, UNADJUD, ONE OR MORE AUTH NOS /		
	NEW MINING CLAIMS MAINTENANCE FEE		
	<b>CASES:</b> AMC457817/\$165.00, AMC457818/\$165.00,		
	AMC457819/\$165.00, AMC457820/\$165.00,		
	AMC457821/\$165.00, AMC457822/\$165.00,		
	AMC457823/\$165.00, AMC457824/\$165.00,		
	AMC457825/\$165.00, AMC457826/\$165.00,		
	AMC457827/\$165.00, AMC457828/\$165.00,		
	AMC457829/\$165.00, AMC457830/\$165.00,		
	AMC457831/\$165.00, AMC457832/\$165.00,		and the second
	AMC457833/\$165.00, AMC457834/\$165.00,		A States
	AMC457835/\$165.00, AMC457836/\$165.00,		
	AMC457837/\$165.00, AMC457838/\$165.00, AMC457839/\$165.00, AMC457840/\$165.00		
	AMC457839/\$165.00, AMC457840/\$165.00, AMC457841/\$165.00, AMC457842/\$165.00,		
	AMC457843/\$165.00, AMC457844/\$165.00, AMC457844/\$165.00,		
	AMC457845/\$165.00, AMC457846/\$165.00, AMC457846/\$165.00,		
	AMC457847/\$165.00, AMC457848/\$165.00,		
	AMC457849/\$165.00, AMC457850/\$165.00,		
	AMC457851/\$165.00, AMC457852/\$165.00,		

https://ilmocop0ap933.blm.doi.net/cgibin/cbsp/zorder

Page 2 of 3

	TOTAL:	\$11,250.00
AMC457865/\$165.00, AMC457866/\$165.00		
AMC457863/\$165.00, AMC457864/\$165.00,		
AMC457861/\$165.00, AMC457862/\$165.00,		
AMC457859/\$165.00, AMC457860/\$165.00,		
AMC457857/\$165.00, AMC457858/\$165.00,		
AMC457855/\$165.00, AMC457856/\$165.00,		
AMC457853/\$165.00, AMC457854/\$165.00,		

		PAYMENT INFORMATION		
1	AMOUNT:	11250.00	POSTMARKED:	N/A
	TYPE:	CHECK	RECEIVED:	10/21/2019
	CHECK NO:	91792		
		FENNEMORE CRAIG 2390 E CAMELBACK RD STE 600 PHOENIX AZ 85016 US		

# REMARKS

This receipt was generated by the automated BLM Collections and Billing System and is a paper representation of a portion of the official electronic record contained therein.





LINE #	QTY	DESCRIPTION	REMARKS	UNIT PRICE	TOTAL
1	50.00	LOCATABLE MINERALS / MINING CLAIMS- NEW,UNADJUD, ONE OR MORE AUTH NOS / NEW MINING CLAIM PROCESSING FEE <b>CASES:</b> AMC457867/\$20.00, AMC457868/\$20.00, AMC457869/\$20.00, AMC457870/\$20.00, AMC457871/\$20.00, AMC457872/\$20.00, AMC457873/\$20.00, AMC457874/\$20.00, AMC457877/\$20.00, AMC457878/\$20.00, AMC457877/\$20.00, AMC457888/\$20.00, AMC457881/\$20.00, AMC457888/\$20.00, AMC457883/\$20.00, AMC457888/\$20.00, AMC457883/\$20.00, AMC457888/\$20.00, AMC457883/\$20.00, AMC457888/\$20.00, AMC457887/\$20.00, AMC457888/\$20.00, AMC457887/\$20.00, AMC457888/\$20.00, AMC457889/\$20.00, AMC457890/\$20.00, AMC457891/\$20.00, AMC457892/\$20.00, AMC457893/\$20.00, AMC457899/\$20.00, AMC457893/\$20.00, AMC457894/\$20.00, AMC457893/\$20.00, AMC457898/\$20.00, AMC457897/\$20.00, AMC457898/\$20.00, AMC457897/\$20.00, AMC457900/\$20.00, AMC457907/\$20.00, AMC457900/\$20.00, AMC457901/\$20.00, AMC457900/\$20.00, AMC457903/\$20.00, AMC457908/\$20.00, AMC457907/\$20.00, AMC457908/\$20.00, AMC457907/\$20.00, AMC457910/\$20.00, AMC457911/\$20.00, AMC457912/\$20.00, AMC457913/\$20.00, AMC457914/\$20.00, AMC457913/\$20.00, AMC457914/\$20.00, AMC457913/\$20.00, AMC457916/\$20.00, AMC457915/\$20.00, AMC457916/\$20.00,		- n/a -	1000.00
2	50.00			- n/a -	2000.00

coupt			1 450 2 01
1	LOCATABLE MINERALS / MINING CLAIMS-	I	
	NEW, UNADJUD, ONE OR MORE AUTH NOS /		
	NEW MINING CLAIMS LOCATION FEE		
	<b>CASES:</b> AMC457867/\$40.00, AMC457868/\$40.00,		Sec. 2
	AMC457869/\$40.00, AMC457870/\$40.00,		
	AMC457871/\$40.00, AMC457872/\$40.00,		
	AMC457873/\$40.00, AMC457874/\$40.00, AMC457873/\$40.00, AMC457874/\$40.00,		
	AMC457875/\$40.00, AMC457876/\$40.00, AMC457876/\$40.00,		Carlo and
	AMC457877/\$40.00, AMC457878/\$40.00,		
	AMC457879/\$40.00, AMC457880/\$40.00,		
	AMC457881/\$40.00, AMC457882/\$40.00,		
	AMC457883/\$40.00, AMC457884/\$40.00,		
	AMC457885/\$40.00, AMC457886/\$40.00,		
	AMC457887/\$40.00, AMC457888/\$40.00,		
	AMC457889/\$40.00, AMC457890/\$40.00,		
	AMC457891/\$40.00, AMC457892/\$40.00,		
	AMC457893/\$40.00, AMC457894/\$40.00,		
	AMC457895/\$40.00, AMC457896/\$40.00,		
	AMC457897/\$40.00, AMC457898/\$40.00,		
	AMC457899/\$40.00, AMC457900/\$40.00,		
	AMC457901/\$40.00, AMC457902/\$40.00,		
	AMC457903/\$40.00, AMC457904/\$40.00,		
	AMC457905/\$40.00, AMC457906/\$40.00,		en state
	AMC457907/\$40.00, AMC457908/\$40.00,		
	AMC457909/\$40.00, AMC457910/\$40.00,		10.000
	AMC457911/\$40.00, AMC457912/\$40.00,		
	AMC457913/\$40.00, AMC457914/\$40.00,		
	AMC457915/\$40.00, AMC457916/\$40.00		
3 50.0	00 LOCATABLE MINERALS / MINING CLAIMS-	- n/a -	8250.00
	NEW, UNADJUD, ONE OR MORE AUTH NOS /		
	NEW MINING CLAIMS MAINTENANCE FEE		
	<b>CASES:</b> AMC457867/\$165.00, AMC457868/\$165.00,		
	AMC457869/\$165.00, AMC457870/\$165.00,		
	AMC457871/\$165.00, AMC457872/\$165.00,		
	AMC457873/\$165.00, AMC457874/\$165.00,		
	AMC457875/\$165.00, AMC457876/\$165.00,		19 20 00
	AMC457877/\$165.00, AMC457878/\$165.00,		
	AMC457879/\$165.00, AMC457880/\$165.00,		
	AMC457881/\$165.00, AMC457882/\$165.00,		
	AMC457883/\$165.00, AMC457884/\$165.00,		
	AMC457885/\$165.00, AMC457886/\$165.00,		
	AMC457887/\$165.00, AMC457888/\$165.00,		
	AMC457889/\$165.00, AMC457890/\$165.00,		
	AMC457891/\$165.00, AMC457892/\$165.00,		
	AMC457893/\$165.00, AMC457894/\$165.00,		
	$\ A M (A 57905) (016500) A M (A 57906) (016500)$		
	AMC457895/\$165.00, AMC457896/\$165.00,	11	NACES INCOMENTATION FOR THE
	AMC457897/\$165.00, AMC457898/\$165.00,		

https://ilmocop0ap933.blm.doi.net/cgibin/cbsp/zorder


Page 2 of 3

	TOTAL:	\$11,250.00
AMC457915/\$165.00, AMC457916/\$165.00		
AMC457913/\$165.00, AMC457914/\$165.00,		
AMC457911/\$165.00, AMC457912/\$165.00,		
AMC457909/\$165.00, AMC457910/\$165.00,		
AMC457907/\$165.00, AMC457908/\$165.00,		
AMC457905/\$165.00, AMC457906/\$165.00,		
AMC457903/\$165.00, AMC457904/\$165.00,		

		PAYMENT INFORMATION		
1	AMOUNT:	11250.00	POSTMARKED:	N/A
	TYPE:	CHECK	RECEIVED:	10/21/2019
	CHECK NO:	91792		
		FENNEMORE CRAIG PC 2394 E CAMELBACK RD STE 600 PHOENIX AZ 85016 US		

REMARKS

This receipt was generated by the automated BLM Collections and Billing System and is a paper representation of a portion of the official electronic record contained therein.



LINE #	QTY	DESCRIPTION	REMARKS	UNIT PRICE	TOTAL
1	50.00	LOCATABLE MINERALS / MINING CLAIMS- NEW, UNADJUD, ONE OR MORE AUTH NOS / NEW MINING CLAIM PROCESSING FEE CASES: AMC457917/\$20.00, AMC457918/\$20.00, AMC457919/\$20.00, AMC457920/\$20.00, AMC457921/\$20.00, AMC457922/\$20.00, AMC457923/\$20.00, AMC457924/\$20.00, AMC457927/\$20.00, AMC457928/\$20.00, AMC457927/\$20.00, AMC457930/\$20.00, AMC457931/\$20.00, AMC457930/\$20.00, AMC457933/\$20.00, AMC457934/\$20.00, AMC457933/\$20.00, AMC457938/\$20.00, AMC457937/\$20.00, AMC457938/\$20.00, AMC457937/\$20.00, AMC457938/\$20.00, AMC457937/\$20.00, AMC457940/\$20.00, AMC457941/\$20.00, AMC457940/\$20.00, AMC457941/\$20.00, AMC457942/\$20.00, AMC457941/\$20.00, AMC457944/\$20.00, AMC457943/\$20.00, AMC457944/\$20.00, AMC457945/\$20.00, AMC457948/\$20.00, AMC457947/\$20.00, AMC457950/\$20.00, AMC457951/\$20.00, AMC457950/\$20.00, AMC457955/\$20.00, AMC457956/\$20.00, AMC457957/\$20.00, AMC457960/\$20.00, AMC457961/\$20.00, AMC457960/\$20.00, AMC457961/\$20.00, AMC457964/\$20.00, AMC457961/\$20.00, AMC457964/\$20.00, AMC457963/\$20.00, AMC457966/\$20.00, AMC457965/\$20.00, AMC457966/\$20.00, AMC457965/\$20.00, AMC457966/\$20.00,		- n/a -	1000.00
2	50.00			- n/a -	2000.00

3

t			Page 2 of 3
	LOCATABLE MINERALS / MINING CLAIMS- NEW,UNADJUD, ONE OR MORE AUTH NOS / NEW MINING CLAIMS LOCATION FEE <b>CASES:</b> AMC457917/\$40.00, AMC457918/\$40.00, AMC457919/\$40.00, AMC457920/\$40.00, AMC457921/\$40.00, AMC457922/\$40.00, AMC457923/\$40.00, AMC457926/\$40.00, AMC457925/\$40.00, AMC457926/\$40.00, AMC457927/\$40.00, AMC457930/\$40.00, AMC457931/\$40.00, AMC457932/\$40.00, AMC457933/\$40.00, AMC457934/\$40.00, AMC457935/\$40.00, AMC457936/\$40.00, AMC457937/\$40.00, AMC457938/\$40.00, AMC457937/\$40.00, AMC457940/\$40.00, AMC457941/\$40.00, AMC457942/\$40.00, AMC457943/\$40.00, AMC457942/\$40.00, AMC457945/\$40.00, AMC457946/\$40.00, AMC457945/\$40.00, AMC457946/\$40.00, AMC457947/\$40.00, AMC457950/\$40.00, AMC457951/\$40.00, AMC457950/\$40.00, AMC457951/\$40.00, AMC457956/\$40.00, AMC457955/\$40.00, AMC457956/\$40.00, AMC457957/\$40.00, AMC457956/\$40.00, AMC457957/\$40.00, AMC457956/\$40.00, AMC457957/\$40.00, AMC457960/\$40.00, AMC457957/\$40.00, AMC457960/\$40.00, AMC457957/\$40.00, AMC457960/\$40.00, AMC457957/\$40.00, AMC457960/\$40.00, AMC457957/\$40.00, AMC457960/\$40.00, AMC457957/\$40.00, AMC457960/\$40.00, AMC457957/\$40.00, AMC457960/\$40.00, AMC457961/\$40.00, AMC457960/\$40.00, AMC457963/\$40.00, AMC457966/\$40.00, AMC457963/\$40.00, AMC457966/\$40.00, AMC457965/\$40.00, AMC457966/\$40.00, AMC457965/\$40.00, AMC457966/\$40.00,		
5(	0.00 LOCATABLE MINERALS / MINING CLAIMS- NEW, UNADJUD, ONE OR MORE AUTH NOS / NEW MINING CLAIMS MAINTENANCE FEE <b>CASES:</b> AMC457917/\$165.00, AMC457918/\$165.00, AMC457919/\$165.00, AMC457920/\$165.00, AMC457921/\$165.00, AMC457922/\$165.00, AMC457923/\$165.00, AMC457924/\$165.00, AMC457925/\$165.00, AMC457926/\$165.00, AMC457927/\$165.00, AMC457938/\$165.00, AMC457931/\$165.00, AMC457934/\$165.00, AMC457933/\$165.00, AMC457934/\$165.00, AMC457935/\$165.00, AMC457938/\$165.00, AMC457937/\$165.00, AMC457938/\$165.00, AMC457939/\$165.00, AMC457940/\$165.00, AMC457939/\$165.00, AMC457940/\$165.00, AMC457941/\$165.00, AMC457942/\$165.00,	- n/a -	8250.00

AMC457943/\$165.00, AMC457944/\$165.00, AMC457945/\$165.00, AMC457946/\$165.00, AMC457947/\$165.00, AMC457948/\$165.00, AMC457949/\$165.00, AMC457950/\$165.00, AMC457951/\$165.00, AMC457952/\$165.00,

	TOTAL:	\$11,250.00
AMC457965/\$165.00, AMC457966/\$165.00		
AMC457963/\$165.00, AMC457964/\$165.00,		
AMC457961/\$165.00, AMC457962/\$165.00,		
AMC457959/\$165.00, AMC457960/\$165.00,		
AMC457957/\$165.00, AMC457958/\$165.00,		
AMC457955/\$165.00, AMC457956/\$165.00,		
AMC457953/\$165.00, AMC457954/\$165.00,		

		PAYMENT INFORMATION		
1	AMOUNT:	11250.00	POSTMARKED:	N/A
	TYPE:	CHECK	RECEIVED:	10/21/2019
	CHECK NO:	91792		
		FENNEMORE CRAIG PC 2394 E CAMELBACK RD STE 600 PHOENIX AZ 85016 US	4.	

# REMARKS

This receipt was generated by the automated BLM Collections and Billing System and is a paper representation of a portion of the official electronic record contained therein.





United States Department of the Interior Bureau of Land Management DIV OF LANDS, MINRLS & ENERGY ONE N CENTRAL AVE PHOENIX, AZ 85004 -4427 Phone: 602-417-9200

<b>ie Interior</b> nent NERGY		Receipt
27	No:	4588704
CUSTOMER:		

ROSEMONT COPPER COMPANY

Date of Transaction: 10/21/2019

**Transaction #: 4710385** 

5255 E WILLIAMS CIR STE 1065 TUCSON,AZ 85711-7407 US

LINE #	QTY	DESCRIPTION	REMARKS	UNIT PRICE	TOTAL
1	22.00	LOCATABLE MINERALS / MINING CLAIMS- NEW,UNADJUD, ONE OR MORE AUTH NOS / NEW MINING CLAIM PROCESSING FEE <b>CASES:</b> AMC457967/\$20.00, AMC457968/\$20.00, AMC457969/\$20.00, AMC457970/\$20.00, AMC457971/\$20.00, AMC457972/\$20.00, AMC457973/\$20.00, AMC457974/\$20.00, AMC457975/\$20.00, AMC457976/\$20.00, AMC457977/\$20.00, AMC457978/\$20.00, AMC457979/\$20.00, AMC457980/\$20.00, AMC457981/\$20.00, AMC457982/\$20.00, AMC457983/\$20.00, AMC457984/\$20.00, AMC457985/\$20.00, AMC457988/\$20.00, AMC457987/\$20.00, AMC457988/\$20.00		- n/a -	440.00
2	22.00	LOCATABLE MINERALS / MINING CLAIMS- NEW,UNADJUD, ONE OR MORE AUTH NOS / NEW MINING CLAIMS LOCATION FEE <b>CASES:</b> AMC457967/\$40.00, AMC457968/\$40.00, AMC457969/\$40.00, AMC457970/\$40.00, AMC457971/\$40.00, AMC457972/\$40.00, AMC457973/\$40.00, AMC457974/\$40.00, AMC457975/\$40.00, AMC457976/\$40.00, AMC457977/\$40.00, AMC457978/\$40.00, AMC457979/\$40.00, AMC457980/\$40.00, AMC457981/\$40.00, AMC457982/\$40.00, AMC457983/\$40.00, AMC457984/\$40.00, AMC457985/\$40.00, AMC457986/\$40.00, AMC457987/\$40.00, AMC457988/\$40.00,		- n/a -	880.00
3	22.00			- n/a -	3630.00

Receipt	Page 2 of
LOCATABLE MINERALS / MINING CLAIMS- NEW, UNADJUD, ONE OR MORE AUTH NOS / NEW MINING CLAIMS MAINTENANCE FEE CASES: AMC457967/\$165.00, AMC457968/ \$165.00, AMC457969/\$165.00, AMC457970/\$163 AMC457971/\$165.00, AMC457972/\$165.00, AMC457973/\$165.00, AMC457974/\$165.00, AMC457977/\$165.00, AMC457976/\$165.00, AMC457977/\$165.00, AMC457978/\$165.00, AMC457981/\$165.00, AMC457980/\$165.00, AMC457983/\$165.00, AMC457984/\$165.00, AMC457983/\$165.00, AMC457984/\$165.00, AMC457985/\$165.00, AMC457986/\$165.00,	

		PAYMENT INFORMATION		
1	AMOUNT:	4950.00	POSTMARKED:	N/A
	TYPE:	CHECK	RECEIVED:	10/21/2019
	CHECK NO:	91792		
	and the provide and the state of the state o	FENNEMORE CRAIG PC 2394 E CAMELBACK RD STE 600 PHOENIX AZ 85016 US		

# REMARKS

This receipt was generated by the automated BLM Collections and Billing System and is a paper representation of a portion of the official electronic record contained therein.

# CORRESPONDENCE

# TRANSFERS

# MAINTENANCE FEES WAIVERS POL/NOI

# **MISCELLANEOUS**

# LOCATION NOTICES AMENDMENTS STATUS SHEET GEO REPORT/MTP

Data Entered: 10/8/19 Rym	MTP Checked By: 10 18 19 84 GEO Checked By: 10 18 19 84
LEAD SERIAL NUMBER: AMC 457817	thru AMC 457988
NUMBER OF CLAIMS & TYPE:	CHARGES:
LODE	Processing Fee @ $$20 = $$ 3, 440
PLACER	Location Fee @ \$40 = \$ 6, 880
ASSOCIATION PLACER	Maintenance Fee @ \$165 = \$ 38,380
MILL SITE	Add'I Maint Fee for Assoc Placer = _\$
TUNNEL SITE	SUBTOTAL \$
TOTAL ACREAGE: Per Claim	Other Fees \$
(Placer Only)	Other Fees \$
NUMBER OF LOCATORS:	TOTAL \$ 38,700_
T 195 R 15E S T 195 R 16E S	$\frac{19 - 22}{28 - 33}$ SEC $\frac{19 - 8}{28 - 33}$
TRS TRS TRS BLM [ ] FOREST SERVICE [ ] WILDERNESS AREA [ ]	SEC
T 195 R 15E S T 195 R 16E S T R 8	SEC
TRS TRS BLM [ ] FOREST SERVICE [ ] WILDERNESS AREA [ ] SPLIT ESTATE: N/A [ ] SX [ ] PX [ ] OTHER [	SEC
T       T       T       T       T       T       T       T       T       T       T       T       T       T       T       T       T       T       T       T       T       T       T       T       T       T       T       T       T       T       T       T       T       T       T       T       T       T       T       T       T       T       T       T       T       T       T       T       T       T       T       T       T       T       T       T       T       T       T       T       T       T       T       T       T       T       T       T       T       T       T       T       T       T       T       T       T       T       T       T       T       T       T       T       T       T       T       T       T       T       T       T       T       T       T       T       T       T       T       T       T       T       T       T       T       T       T       T       T       T       T       T       T       T       T       T       T       T       T	SEC
TR RSE SE SERVICE [ ]R RSE SELM [ ] FOREST SERVICE [ ]R RSE SELM [ ] ST [ ] PX [ ] OTHER [ ] ST [ ] PX [ ] OTHER [ ] SERHA [ ] Was proper Notice filed if locate SERHA [ ] Was proper Notice filed if locate SERHA [ ] Was proper Notice filed if locate SERHA [ ] VOID [ ] PARTIALLY VOID [ ] OTHER [ ]	SEC
T       T       T       T       T       T       T       T       T       T       T       T       T       T       T       T       T       T       T       T       T       T       T       T       T       T       T       T       T       T       T       T       T       T       T       T       T       T       T       T       T       T       T       T       T       T       T       T       T       T       T       T       T       T       T       T       T       T       T       T       T       T       T       T       T       T       T       T       T       T       T       T       T       T       T       T       T       T       T       T       T       T       T       T       T       T       T       T       T       T       T       T       T       T       T       T       T       T       T       T       T       T       T       T       T       T       T       T       T       T       T       T       T       T       T       T       T       T       T	SEC

DATE \_\_\_\_

INITIALS



#### LOCATION NOTICE FOR MILL SITE CLAIM

NOTICE IS HEREBY GIVEN that the RCMS-625 mill site claim

has been located by:

Rosemont Copper Company 5255 East Williams Circle Suite 1065 Tucson, Arizona 85711

	*	무	6107	四
BLM		Q		1
Date		2	130	NB
Stamp		7		Sig
		A		<u> </u>
		R	$\triangleright$	00
		0	=	
		A	N	2
			ch	

0

The general course of this claim is <u>NORTH TO SOUTH</u> and it is situated in the Rosemont Mining District in <u>Pima</u> County, Arizona. This claim is <u>660</u> feet in length and <u>330</u> feet in width, comprising approximately 5 acres. This claim is marked by five monuments, one at each corner and one at the location monument of each claim.

The location monument on which this notice is posted is situated within:

Section <u>30</u>, Township <u>18 SOUTH</u>, Range <u>16 EAST</u>, Gila & Salt River Meridian, Pima County, Arizona and this claim encompasses portions of the following quarter section(s): <u>THE SE 1/4 OF SECTION 30, T18S, R16E</u>, Gila & Salt River Meridian, Pima County, Arizona.

The location monument is set inside the <u>NORTHEAST</u> corner of the claim, approximately 1 foot <u>WEST</u> of the <u>EAST</u> line of the claim and 1 foot <u>SOUTH</u> of the <u>NORTH</u> line of the claim.

The locality of this claim with reference to some natural object or permanent monument and additional information (if any) concerning its locality are as follows:

The NORTHEAST CORNER of the claim is located 3317 feet South and 6256 feet West from the Southwest Corner of Section 21, T18S, R16E, Gila & Salt River Meridian, Pima County, Arizona.

DATED AND POSTED on the ground this

By: <u>Long Tanjula</u>

NT: Darling Geomatics

		-	-	ш	S. 19	S.20 S.29															S.20	Site				
		RCMS-699	RCMS-698	RCMS-857	<u><u></u><u></u><u></u><u></u><u></u><u></u><u></u><u></u><u></u><u></u><u></u><u></u><u></u><u></u><u></u><u></u><u></u><u></u><u></u></u>	5.29			•	R	EFE	REN	ICE						/	/	S	S.28				
RCMS-693	RCMS-692	RCMS-691	RCMS-690	RCMS-856						sw	COF	RSE	C 21	  , T1: 	ON BS, F	N, OE R16E						RCMS-689	RCMS-688	RCMS-687	RCMS-686	RCMS-685
RCMS-676	RCMS-674	RCMS-672	RCMS-670	RCMS-668			EXISTING PATEN DUNDAR	T T								RCMS-654	RCMS-652	RCMS-650	RCMS-648	RCMS-646	RCMS-644	CCMS-642	RCMS-640	RCMS-638	CMS-636	RCMS-635
RCMS-675	RCMS-673	RCMS-671	RCMS-669	RCMS-667	RCMS-666	RCMS-665	RCMS-664	RCMS-663	RCMS-662	RCMS-661	RCMS-660	RCMS-659	RCMS-658	CRCMS-657	RCMS-656	RCMS-655	RCMS-653	RCMS-651	RCMS-649	RCMS-647	RCMS-645	- DEN	RCMS-641	RCMS-639	CR949-197	
RCMS-628	RCMS-626	RCMS-624	RCMS-622	RCMS-620	RCMS-618	RCMS-616	RCMS-614	RCMS-612	RCMS-610	RCMS-608	RCMS-606	RCMS-604	RCMS-602 F	RCMS-600CRCMS-657	RCMS-598	RCMS-596	RCMS-594	RCMS-592	RCMS-590	RCMS-588	RCMS-586	A AND	RCMS-582	RCMS-580	INIE UTTIVE	
RCMS-629	RCMS-627	RCMS-625	RCMS-623	RCMS-621	RCMS-619	RCMS-617	RCMS-615	RCMS-613	RCMS-611	RCMS-609	RCMS-607	RCMS-605	RCMS-603	RCMS-601	RCMS-599	RCMS-597	RCMS-595	RCMS-593	RCMS-591	RCMS-589	RCMS-587	RONAND	RCMS-583	RCMS-581		rring
RCMS-576	RCMS-574	RCMS-572	RCMS-570	RCMS-568	RCMS-566	RCMS-564	RCMS-562	RCMS-560	TRCMS-558	PARCMS-556	RCMS-554	RCMS-552	RCMS-550	RCMS-548	RCMS-546	RCMS-544	RCMS-542	RCMS-540	RCMS-538	RCMS-536	RCMS-534	RCMS-532	RCMS-531		4	
RCMS-577	RCMS-575	RCMS-573	RCMS-571	RCMS-569	"RCMS-567	RCMS-565	RCMS-563	RCMS-56	RCMS-559	RCMS-557	RCMS-556	RCMS-553	RCMS-551	RCMS-549	RCMS-547	RCMS-545	RCMS-543	RCMS-541	RCMS-539	RCMS-537	BRCMS-535	aRCMS-533				
RCMS-528	RCMS-526	RCMS-524	RCMS-522	RCMS-520	RCMS-518 MRCMS-567	RCMS-516 88 RCMS-565	RCMS-514	RCMS-512	RCMS-510	RCMS-508	RCMS-506	RCMS-504	RCMS-502	RCMS-500 <sup>kl</sup>	RCMS-498	RCMS-496	RCMS-494	RCMS-492	RCMS-490	RCMS-488	S-485 RCMS-486	TYPI	CAL LM -	-	M DE	TAI
S-527	S-525	S-523	S-521	S-519	S-517	S-515	S-513	S-511	S-509		EXISTING	G PATEN	π	S-499	S-497	S-495	S-493	S-491	S-489	S-487	S-485		660' HTH	ST		

MILL SITE MAP

Mill Site (x) Placer ()

AMC

---

сл \_\_\_

00

330' NOT TO SCALE

### SCALE 1" = 1320 ft.

- 1. The above map depicts the <u>RCMS-625</u> mill site claim, which is located in Section(s) <u>30</u>, Township <u>18 SOUTH</u>, <u>Range 16 EAST</u>, Gila & Salt River Meridian, Pima County, Arizona.
- 2. The type of corner and location monuments used are as follows: 2"X2"X5' WOOD POSTS.
- 3. <u>The NORTHEAST CORNER of the claim is located 3317 feet South and 6256 feet West from the Southwest</u> <u>Corner of Section 21, T18S, R16E, Gila & Salt River Meridian, Pima County, Arizona</u>. The bearings of side lines are <u>NORTH</u> and <u>SOUTH</u> and the bearings of the end lines are <u>EAST</u> and <u>WEST</u>. Distances in feet between claim corners are 330 feet for end lines and 660 for side lines.

#### LOCATION NOTICE FOR MILL SITE CLAIM

NOTICE IS HEREBY GIVEN that the <u>RCMS-626</u> mill site claim

has been located by:

Rosemont Copper Company 5255 East Williams Circle Suite 1065 Tucson, Arizona 85711

BLM	(s)	문	2019	BLN
Date		R	3	2
Stamp		S		SIT
		1	_	<b>N</b>
		2	Þ	38
		0		H
		5	N	$\subseteq$

JIC

The general course of this claim is <u>SOUTH TO NORTH</u> and it is situated in the Rosemont Mining District in <u>Pima</u> County, Arizona. This claim is <u>660</u> feet in length and <u>330</u> feet in width, comprising approximately 5 acres. This claim is marked by five monuments, one at each corner and one at the location monument of each claim.

The location monument on which this notice is posted is situated within:

Section <u>30</u>, Township <u>18 SOUTH</u>, Range <u>16 EAST</u>, Gila & Salt River Meridian, Pima County, Arizona and this claim encompasses portions of the following quarter section(s): <u>THE SE 1/4 OF SECTION 30 & THE NE 1/4 OF SECTION</u> <u>30</u>, <u>T18S</u>, <u>R16E</u>, Gila & Salt River Meridian, Pima County, Arizona.

The location monument is set inside the <u>SOUTHWEST</u> corner of the claim, approximately 1 foot <u>EAST</u> of the <u>WEST</u> line of the claim and 1 foot <u>NORTH</u> of the <u>SOUTH</u> line of the claim.

The locality of this claim with reference to some natural object or permanent monument and additional information (if any) concerning its locality are as follows:

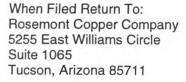
The SOUTHWEST CORNER of the claim is located 3317 feet South and 6916 feet West from the Southwest Corner of Section 21, T18S, R16E, Gila & Salt River Meridian, Pima County, Arizona.

The undersigned, as agent for and on behalf of the locator, claims the ground as described above and as set forth on the attached claim map. This mill site claim is not intended to encroach on any private fee property or federal land that is not open for location. This mill site claim has been located for the purpose of appropriating nonmineral land (if any) that may lie within the boundaries of the underlying lode claim(s). This mill site claim is not intended as an abandonment of the underlying lode claim(s).

17 day of September, 2019. DATED AND POSTED on the ground this

AGENT: Darling Geoma





RCMS-676 RCMS-693 RCMS-674 RCMS-692 RCMS-672 RCMS-691 RCMS-660 F	160-SMU	RCMS-690 RCMS-698 F	3-856 RCMS-857 F	- <u>8.19</u> 5.30	<u>5.20</u> 5.29															S.20	S.21				
_	-	CMS-690	3-856	1					R	EFE	REN	ICE		NUM	ENT			/	/	*	5.28				
VIS-676 VIS-674 VIS-672	V	œ	RCMS-856						sw	COF	R SE	C 21	  , T18 		N, OE R16E						RCMS-689	RCMS-688	RCMS-687	RCMS-686	RCMS-685
RCI RCI	10-SMD2	RCMS-670	RCMS-668		1	EXISTING PATEN DUNDARY	T T								RCMS-654	RCMS-652	RCMS-650	RCMS-648	RCMS-646	RCMS-644	RCMS-642	RCMS-640	RCMS-638	RCMS-636	RCMS-635
RCMS-675 RCMS-673 RCMS-671	1/0-5/07	RCMS-669	RCMS-667	RCMS-666	RCMS-665	RCMS-664	RCMS-663	RCMS-662	RCMS-661	RCMS-660	RCMS-659	RCMS-658	CRCMS-657	RCMS-656	RCMS-655	RCMS-653	RCMS-651	RCMS-649	RCMS-647	CRCMS-645	RCMS-643	RCMS-641	CRCMS-639	RCMS-637	
RCMS-628 RCMS-626 RCMS-624	470-CMINU	RCMS-622	RCMS-620	RCMS-618	RCMS-616	RCMS-614	RCMS-612	RCMS-610	RCMS-608	RCMS-606	RCMS-604	RCMS-602 RCMS-658	RCMS-600CRCMS-657	RCMS-598	RCMS-596	RCMS-594	RCMS-592	RCMS-590	RCMS-588		RCMS-584	RCMS-582	RAYERO	Rt	-
RCMS-629 RCMS-627 RCMS-625	670-6MDV	RCMS-623	RCMS-621	RCMS-619	RCMS-617	RCMS-615	RCMS-613	RCMS-611	RCMS-609	RCMS-607	RCMS-605	RCMS-603	RCMS-601	RCMS-599	RCMS-597	RCMS-595	RCMS-593	RCMS-591	RCMS-589	KHCW-seXI	RCMS-585	RCMS-583	Ports-bel	CENED	
RCMS-576 RCMS-574 RCMS-572	210-0000	RCMS-570	RCMS-568	RCMS-566	RCMS-564	RCMS-562	RCMS-560	STRCMS-558	BARCMS-556	RCMS-554	RCMS-552	RCMS-56d	RCMS-548	RCMS-546	RCMS-544	RCMS-542	RCMS-540	RCMS-538	RCMS-536	RCUSUN	RCMS-532	RCMS-531	HC		
RCMS-577 RCMS-575 RCMS-573	KCM3-5/3	RCMS-571	RCMS-569	RCMS-567	RCMS-565	RCMS-563	RCMS-56	RCMS-559	RCMS-557	RCMS-556	RCMS-553	RCMS-551	RCMS-549	RCMS-547	RCMS-545	RCMS-543	RCMS-541	RCMS-539	RCMS-537	BRCMS-535	RCMS-533		1		
RCMS-528 RCMS-526 RCMS-524	470-0MDV	RCMS-522	RCMS-520	RCMS-518 MarkCMS-567	RCMS-516 WRCMS-565	RCMS-514	RCMS-512	RCMS-510	RCMS-508	RCMS-506	RCMS-504	RCMS-502	RCMS-500 <sup>kl</sup>	RCMS-498	RCMS-496	RCMS-494	RCMS-492	RCMS-490	RCMS-488	- Comment	TYPIC	CAL (		M DE	TAI
S-527 S-525 S-523	1 1 1 1 1 1 1 1 1 1 1 1 1 1 1 1 1 1 1	S-521	S-519	S-517	S-515	S-513	S-511	S-509	E	EXISTING	S PATEN	π	S-499	S-497	S-495	S-493	S-491	S-489	S-487	S-485		660' # P	ST	1	

MILL SITE MAP

## SCALE 1" = 1320 ft.

AMC45

8

8

- 1. The above map depicts the <u>RCMS-626</u> mill site claim, which is located in Section(s) <u>30</u>, Township <u>18 SOUTH</u>, Range <u>16 EAST</u>, Gila & Salt River Meridian, Pima County, Arizona.
- 2. The type of corner and location monuments used are as follows: <u>2"X2"X5' WOOD POSTS</u>.
- 3. <u>The SOUTHWEST CORNER of the claim is located 3317 feet South and 6916 feet West from the Southwest</u> <u>Corner of Section 21, T18S, R16E, Gila & Salt River Meridian, Pima County, Arizona</u>. The bearings of side lines are <u>NORTH</u> and <u>SOUTH</u> and the bearings of the end lines are <u>EAST</u> and <u>WEST</u>. Distances in feet between claim corners are 330 feet for end lines and 660 for side lines.

#### LOCATION NOTICE FOR MILL SITE CLAIM

NOTICE IS HEREBY GIVEN that the RCMS-627 mill site claim

has been located by:

Rosemont Copper Company 5255 East Williams Circle Suite 1065 Tucson, Arizona 85711

BLM	咒	1019	BLN
Date	B	8	RP
Stamp			SB
	A	-	<b>AE</b>
	BZ	$\triangleright$	B
	0	=	田
	A	25	R

20

from the

S

00

The general course of this claim is <u>NORTH TO SOUTH</u> and it is situated in the Rosemont Mining District in <u>Pima</u> County, Arizona. This claim is <u>660</u> feet in length and <u>330</u> feet in width, comprising approximately 5 acres. This claim is marked by five monuments, one at each corner and one at the location monument of each claim.

The location monument on which this notice is posted is situated within:

Section <u>30</u>, Township <u>18 SOUTH</u>, Range <u>16 EAST</u>, Gila & Salt River Meridian, Pima County, Arizona and this claim encompasses portions of the following quarter section(s): <u>THE SE 1/4 OF SECTION 30, T18S, R16E</u>, Gila & Salt River Meridian, Pima County, Arizona.

The location monument is set inside the <u>NORTHWEST</u> corner of the claim, approximately 1 foot <u>EAST</u> of the <u>WEST</u> line of the claim and 1 foot <u>SOUTH</u> of the <u>NORTH</u> line of the claim.

The locality of this claim with reference to some natural object or permanent monument and additional information (if any) concerning its locality are as follows:

<u>The NORTHWEST CORNER of the claim is located 3317 feet South and 6916 feet West from the Southwest Corner</u> of Section 21, T18S, R16E, Gila & Salt River Meridian, Pima County, Arizona.

The undersigned, as agent for and on behalf of the locator, claims the ground as described above and as set forth on the attached claim map. This mill site claim is not intended to encroach on any private fee property or federal land that is not open for location. This mill site claim has been located for the purpose of appropriating nonmineral land (if any) that may lie within the boundaries of the underlying lode claim(s). This mill site claim is not intended as an abandonment of the underlying lode claim(s).

DATED AND POSTED on the ground this

day of <u>September</u>, 2019. By: <u>Finite</u> T: Darling Geomatics



Mill Site (v) Placer ()

When Filed Return To: Rosemont Copper Company 5255 East Williams Circle Suite 1065 Tucson, Arizona 85711

		665	866	157 F	- <u>\$.19</u> 5.30	\$.20 \$ 29-																<u>S.21</u> S.28				
		RCMS-699	RCMS-698	RCMS-857						R	EFE	REN	ICE						/	/						
RCMS-693	RCMS-692	RCMS-691	RCMS-690	RCMS-856						sw	COF	RSE	C 21	  , T1; 		N, OE R16E						RCMS-689	RCMS-688	RCMS-687	RCMS-686	RCMS-685
RCMS-676	RCMS-674	RCMS-672	RCMS-670	RCMS-668		1	EXISTIN PATEN DUNDAR	T - T								RCMS-654	RCMS-652	RCMS-650	RCMS-648	RCMS-646	RCMS-644	RCMS-642	RCMS-640	RCMS-638	RCMS-636	RCMS-635
RCMS-675	RCMS-673	RCMS-671	RCMS-669	RCMS-667	RCMS-666	RCMS-665	RCMS-664	RCMS-663	RCMS-662	RCMS-661	RCMS-660	RCMS-659	RCMS-658	CMS-657	RCMS-656	RCMS-655	RCMS-653	RCMS-651	RCMS-649	RCMS-647	RCMS-645	RCMS-643	RCMS-641	RCMS-639	RCMS-637	
RCMS-628	RCMS-626	RCMS-624	RCMS-622	RCMS-620	RCMS-618	RCMS-616	RCMS-614	RCMS-612	RCMS-610	RCMS-608	RCMS-606	RCMS-604	RCMS-602	RCMS-600CRCMS-657	RCMS-598	RCMS-596	RCMS-594	RCMS-592	RCMS-590	RCMS-588	RPTPED	RCMS-584	ROW-BRI RCMS-641	RCMS-580	INAZ	
RCMS-629	RCMS-627	RCMS-625	RCMS-623	RCMS-621	RCMS-619	RCMS-617	RCMS-615	RCMS-613	RCMS-611	RCMS-609	RCMS-607	RCMS-605	RCMS-603	RCMS-601	RCMS-599	RCMS-597	RCMS-595	RCMS-593	RCMS-591	RCMS-589	Vap-BABL		PCMS 589	RCMS-581	STATEO	CEVED
RCMS-576	RCMS-574	RCMS-572	RCMS-570	RCMS-568	RCMS-566	RCMS-564	RCMS-562	RCMS-56p	RCMS-558	RCMS-556	RCMS-554	RCMS-552	RCMS-550	RCMS-548	RCMS-546	RCMS-544	RCMS-542	RCMS-540	RCMS-538	RCMS-536	Rews	N	BQRs:44		FIR	
RCMS-577	RCMS-575	RCMS-573	RCMS-571	RCMS-569	RCMS-567	RCMS-565	RCMS-583	RCMS-56	RCMS-559	RCMS-557 BRCMS-556	RCMS-556	RCMS-553	RCMS-551	RCMS-549	RCMS-547	RCMS-545	RCMS-543	RCMS-541	RCMS-539	RCMS-537	"RCMS-535	&RCMS-533		4		
RCMS-528	RCMS-526	RCMS-524	RCMS-522	RCMS-520	RCMS-518 MRCMS-567	RCMS-516 RBRCMS-565	RCMS-514	RCMS-512	RCMS-510	RCMS-508	RCMS-506	RCMS-504	RCMS-502	RCMS-500	RCMS-498	RCMS-496	RCMS-494	RCMS-492	RCMS-490	RCMS-488	0,000	TYPI			IM DE	TAI
S-527	S-525	S-523	S-521	S-519	S-517	S-515 P	S-513	S-511	S-509	E	EXISTING	G PATEN	, п	S-499	S-497	S-495	S-493	S-491	S-489	S-487	S-485		660' H	ST		

MILL SITE MAP

# SCALE 1" = 1320 ft.

- 1. The above map depicts the <u>RCMS-627</u> mill site claim, which is located in Section(s) <u>30</u>, Township <u>18 SOUTH</u>, Range <u>16 EAST</u>, Gila & Salt River Meridian, Pima County, Arizona.
- 2. The type of corner and location monuments used are as follows: <u>2"X2"X5' WOOD POSTS</u>.
- 3. <u>The NORTHWEST CORNER of the claim is located 3317 feet South and 6916 feet West from the Southwest</u> <u>Corner of Section 21, T18S, R16E, Gila & Salt River Meridian, Pima County, Arizona</u>. The bearings of side lines are <u>NORTH</u> and <u>SOUTH</u> and the bearings of the end lines are <u>EAST</u> and <u>WEST</u>. Distances in feet between claim corners are 330 feet for end lines and 660 for side lines.

AMC457819

NOT TO SCALE



#### LOCATION NOTICE FOR MILL SITE CLAIM

NOTICE IS HEREBY GIVEN that the RCMS-628 mill site claim

has been located by:

Rosemont Copper Company 5255 East Williams Circle Suite 1065 Tucson, Arizona 85711

BLM	当	919	
Date	Ē	130	NB
Stamp			SIG
	N	_	
	ZF	$\triangleright$	QU
	9	**	H
	3	25	FM

D

0

5

00

2

0

The general course of this claim is <u>SOUTH TO NORTH</u> and it is situated in the Rosemont Mining District in <u>Pima</u> County, Arizona. This claim is <u>660</u> feet in length and <u>330</u> feet in width, comprising approximately 5 acres. This claim is marked by five monuments, one at each corner and one at the location monument of each claim.

The location monument on which this notice is posted is situated within:

Section <u>30</u>, Township <u>18 SOUTH</u>, Range <u>16 EAST</u>, Gila & Salt River Meridian, Pima County, Arizona and this claim encompasses portions of the following quarter section(s): <u>THE SE 1/4 OF SECTION 30 & THE NE 1/4 OF SECTION</u> <u>30</u>, <u>T18S</u>, <u>R16E</u>, Gila & Salt River Meridian, Pima County, Arizona.

The location monument is set inside the <u>SOUTHEAST</u> corner of the claim, approximately 1 foot <u>WEST</u> of the <u>EAST</u> line of the claim and 1 foot <u>NORTH</u> of the <u>SOUTH</u> line of the claim.

The locality of this claim with reference to some natural object or permanent monument and additional information (if any) concerning its locality are as follows:

The SOUTHEAST CORNER of the claim is located 3317 feet South and 6916 feet West from the Southwest Corner of Section 21, T18S, R16E, Gila & Salt River Meridian, Pima County, Arizona.

The undersigned, as agent for and on behalf of the locator, claims the ground as described above and as set forth on the attached claim map. This mill site claim is not intended to encroach on any private fee property or federal land that is not open for location. This mill site claim has been located for the purpose of appropriating nonmineral land (if any) that may lie within the boundaries of the underlying lode claim(s). This mill site claim is not intended as an abandonment of the underlying lode claim(s).

DATED AND POSTED on the ground this \_\_\_\_\_ day of \_\_\_\_\_\_ day of \_\_\_\_\_\_\_

AGENT: Darling Geomatic

		RCMS-699	RCMS-698	RCMS-857 F	<u> </u>	\$.20 \$.29-														/	5.20 5.20	<u>8.21</u> 5.28				
63	65	-	-	+	-					R	EFE	REN	ICE	MOI		IENT N, OE			/			68	88	87	1 %	35
RCMS-693	RCMS-692	RCMS-691	RCMS-690	RCMS-856						SW	COF	R SE	C 21	, <b>T1</b> 	8S, I	R16E						RCMS-689	RCMS-688	RCMS-687	RCMS-686	RCMS-685
RCMS-676	RCMS-674	RCMS-672	RCMS-670	RCMS-668		1	EXISTING PATEN DUNDAR	Т						    .		RCMS-654	RCMS-652	RCMS-650	RCMS-648	RCMS-646	RCMS-644	RCMS-642	RCMS-640	RCMS-638	RCMS-636	RCMS-635
RCMS-675	RCMS-673	RCMS-671	RCMS-669	RCMS-667	RCMS-666	RCMS-665	RCMS-664	RCMS-663	RCMS-662	RCMS-661	RCMS-660	RCMS-659	RCMS-658	SRCMS-657	RCMS-656	RCMS-655	RCMS-653	RCMS-651	RCMS-649	RCMS-647	PHOE	RCMS-643	Hendeler.	RCWS-639	Achis-65	
RCMS-628	RCMS-626	RCMS-624	RCMS-622	RCMS-620	RCMS-618	RCMS-616	RCMS-614	RCMS-612	RCMS-610	RCMS-608	RCMS-606	RCMS-604	RCMS-602 F	RCMS-600CRCMS-657	RCMS-598	RCMS-596	RCMS-594	RCMS-592	RCMS-590	RCMS-588	All Sund	RCMS-584	RCMSI582 Newsiler	BCMS-580.		EVENE
RCMS-629	RCMS-627	RCMS-625	RCMS-623	RCMS-621	RCMS-619	RCMS-617	RCMS-615	RCMS-613	RCMS-611	RCMS-609	RCMS-607	RCMS-605	RCMS-603	RCMS-601	RCMS-599	RCMS-597	RCMS-595	RCMS-593	RCMS-591	RCMS-589	ANOPI PANA	RCMS-585	Acris 58	RCMS-581	NEEDE	3
RCMS-576	RCMS-574	RCMS-572	RCMS-570	RCMS-568	RCMS-566	RCMS-564	RCMS-562	RCMS-560 RCMS-613	TRCMS-558	BARCMS-556	RCMS-554	RCMS-552	RCMS-550	RCMS-548	RCMS-546	RCMS-544	RCMS-542	RCMS-540	RCMS-538	RCMS-536	RCMS-534	RCMS-532	RCMS-534		1 *	
RCMS-577	RCMS-575	RCMS-573	RCMS-571	RCMS-569	RCMS-567	RCMS-565	RCMS-563	RCMS-56	RCMS-559	RCMS-557	RCMS-556	RCMS-553	RCMS-551	RCMS-549	RCMS-547	RCMS-545	RCMS-543	RCMS-541	RCMS-539	RCMS-537	RCMS-535	RCMS-533		1		
RCMS-528	RCMS-526	RCMS-524	RCMS-522	RCMS-520	RCMS-518 MRCMS-567	RCMS-516 RBRCMS-565	RCMS-514	RCMS-512	RCMS-510	RCMS-508	RCMS-506	RCMS-504	RCMS-502	RCMS-500 <sup>k</sup>	RCMS-498	RCMS-496	RCMS-494	RCMS-492	RCMS-490	RCMS-488	0	10.70		-	M DE	TAIL
S-527	S-525	S-523	S-521	S-519	S-517	S-515	S-513	S-511	S-509	E	XISTING	G PATEN	п	S-499	S-497	S-495	S-493	S-491	S-489	S-487	S-485	÷	EA	ST	1	
																					4	N	WE	1 HIIOS 30' O SO		

MILL SITE MAP

SCALE 1" = 1320 ft.

- 1. The above map depicts the <u>RCMS-628</u> mill site claim, which is located in Section(s) <u>30</u>, Township <u>18 SOUTH</u>, Range <u>16 EAST</u>, Gila & Salt River Meridian, Pima County, Arizona.
- 2. The type of corner and location monuments used are as follows: <u>2"X2"X5' WOOD POSTS</u>.
- 3. <u>The SOUTHEAST CORNER of the claim is located 3317 feet South and 6916 feet West from the Southwest</u> <u>Corner of Section 21, T18S, R16E, Gila & Salt River Meridian, Pima County, Arizona</u>. The bearings of side lines are <u>NORTH</u> and <u>SOUTH</u> and the bearings of the end lines are <u>EAST</u> and <u>WEST</u>. Distances in feet between claim corners are 330 feet for end lines and 660 for side lines.

#### LOCATION NOTICE FOR MILL SITE CLAIM

NOTICE IS HEREBY GIVEN that the RCMS-629 mill site claim

has been located by:

Rosemont Copper Company 5255 East Williams Circle Suite 1065 Tucson, Arizona 85711

	PHO	1019	B
BLM	9	OCT	NB
Date	$\mathbb{Z}$		Sic
Stamp	A	_	AR
	B	Þ	B
	20	-	开
		N	$\overline{\bigcirc}$
	And the second s	in.	2 1 .

D 315

The general course of this claim is NORTH TO SOUTH and it is situated in the Rosemont Mining District in Pima County, Arizona. This claim is 660 feet in length and 330 feet in width, comprising approximately 5 acres. This claim is marked by five monuments, one at each corner and one at the location monument of each claim.

The location monument on which this notice is posted is situated within:

Section 30, Township 18 SOUTH, Range 16 EAST, Gila & Salt River Meridian, Pima County, Arizona and this claim encompasses portions of the following quarter section(s): THE SE 1/4 OF SECTION 30, T18S, R16E, Gila & Salt River Meridian, Pima County, Arizona.

The location monument is set inside the NORTHEAST corner of the claim, approximately 1 foot WEST of the EAST line of the claim and 1 foot SOUTH of the NORTH line of the claim.

The locality of this claim with reference to some natural object or permanent monument and additional information (if any) concerning its locality are as follows:

10457 The NORTHEAST CORNER of the claim is located 3317 feet South and 6916 feet West from the Southwest Corner of 00 Section 21, T18S, R16E, Gila & Salt River Meridian, Pima County, Arizona. 2

The undersigned, as agent for and on behalf of the locator, claims the ground as described above and as set forth on the attached claim map. This mill site claim is not intended to encroach on any private fee property or federal land that is not open for location. This mill site claim has been located for the purpose of appropriating nonmineral land (if any) that may lie within the boundaries of the underlying lode claim(s). This mill site claim is not intended as an abandonment of the underlying lode claim(s).

day of <u>September</u> DATED AND POSTED on the ground this

AGENT: Darling Geomatics

		u.	-	L.	S.19/	S.20			_												S.20	8.21				
		RCMS-699	RCMS-698	RCMS-857	5.30	5.29				P	FEE	DEN								/	5.2	S.28				
33	8		-		•	1				I.		KEN	ICE			N, OE			/			6	1 00	N	1 o	5
RCMS-693	RCMS-692	RCMS-691	RCMS-690	RCMS-856						SW	COF	RSE	C 21	iį, ⊤18 }	8S, F	R16E						RCMS-689	RCMS-688	RCMS-687	RCMS-686	RCMS-685
RCMS-676	RCMS-674	RCMS-672	RCMS-670	RCMS-668	].		EXISTIN PATEN DUNDAR	Т								RCMS-654	RCMS-652	RCMS-650	RCMS-648	RCMS-646	Agys 1644	RCMS-642	Remered	RCMS-638	Rowersas	RCMS-635
RCMS-675	RCMS-673	RCMS-671	RCMS-669	RCMS-667	RCMS-666	RCMS-665	RCMS-664	RCMS-663	RCMS-662	RCMS-661	RCMS-660	RCMS-659	2 RCMS-658	CRCMS-657	RCMS-656	RCMS-655	RCMS-653	RCMS-651	RCMS-649	RCMS-647	ETARYª7.	RCMS-643	RCWS-FDDRgmg7840	RCMS-639	N-STA	RECEN
RCMS-628	RCMS-626	RCMS-624	RCMS-622	RCMS-620	RCMS-618	RCMS-616	RCMS-614	RCMS-612	RCMS-610	RCMS-608	RCMS-606	RCMS-604	RCMS-602	RCMS-600CRCMS-657	RCMS-598	RCMS-596	RCMS-594	RCMS-592	RCMS-590	RCMS-588	RPN-5589		Ashba	RCMS-580	E OFFIC	H
RCMS-629	RCMS-627	RCMS-625	RCMS-623	RCMS-621	RCMS-619	RCMS-617	RCMS-615	RCMS-560 RCMS-613	RCMS-611	RCMS-609	RCMS-607	RCMS-605	RCMS-603	RCMS-601	RCMS-599	RCMS-597	RCMS-595	RCMS-593	RCMS-591	RCMS-589	RCMS-587	RCMS-585	RCMS-S82	RCMS-581	Fri	
RCMS-576	RCMS-574	RCMS-572	RCMS-570	RCMS-568	RCMS-566	RCMS-564	RCMS-562	RCMS-560	STRCMS-558	BARCMS-556	RCMS-554	RCMS-552	RCMS-55d	RCMS-548	RCMS-546	RCMS-544	RCMS-542	RCMS-540	RCMS-538	RCMS-536	RCMS-534	RCMS-532	RCMS-531		-	
RCMS-577	RCMS-575	RCMS-573	RCMS-571	RCMS-569	PRCMS-567	RCMS-565	RCMS-563	RCMS-561	RCMS-559	RCMS-557	RCMS-556	RCMS-553	RCMS-551	RCMS-549	RCMS-547	RCMS-545	RCMS-543	RCMS-541	RCMS-539	RCMS-537	BRCMS-535	RCMS-533				
RCMS-528	RCMS-526	RCMS-524	RCMS-522	RCMS-520	RCMS-518 MoRCMS-567	RCMS-516 82 RCMS-565	RCMS-514	RCMS-512	RCMS-510	RCMS-508	RCMS-506	RCMS-504	RCMS-502	RCMS-500 <sup>kl</sup>	RCMS-498	RCMS-496	RCMS-494	RCMS-492	RCMS-490	RCMS-488	RCMS-486	TYPI			IM DE	TAIL
S-527	S-525	S-523	S-521	S-519	S-517	S-515	S-513	S-511	S-509	E	XISTING	G PATEN	т	S-499	S-497	S-495	S-493	S-491	S-489	S-487	S-485		660' mg	ST		

MILL SITE MAP

. ....

. . . .

SCALE 1" = 1320 ft.

- 1. The above map depicts the <u>RCMS-629</u> mill site claim, which is located in Section(s) <u>30</u>, Township <u>18 SOUTH</u>, Range <u>16 EAST</u>, Gila & Salt River Meridian, Pima County, Arizona.
- 2. The type of corner and location monuments used are as follows: <u>2"X2"X5' WOOD POSTS</u>.
- 3. <u>The NORTHEAST CORNER of the claim is located 3317 feet South and 6916 feet West from the Southwest</u> <u>Corner of Section 21, T18S, R16E, Gila & Salt River Meridian, Pima County, Arizona</u>. The bearings of side lines are <u>NORTH</u> and <u>SOUTH</u> and the bearings of the end lines are <u>EAST</u> and <u>WEST</u>. Distances in feet between claim corners are 330 feet for end lines and 660 for side lines.

AMC 45782

NOT TO SCALE

#### LOCATION NOTICE FOR MILL SITE CLAIM

NOTICE IS HEREBY GIVEN that the <u>RCMS-630</u> mill site claim

has been located by:

Rosemont Copper Company 5255 East Williams Circle Suite 1065 Tucson, Arizona 85711

DOFFICE ZONA
-----------------

Friday

AM

0

Same

The general course of this claim is <u>SOUTH TO NORTH</u> and it is situated in the Rosemont Mining District in <u>Pima</u> County, Arizona. This claim is <u>660</u> feet in length and <u>330</u> feet in width, comprising approximately 5 acres. This claim is marked by five monuments, one at each corner and one at the location monument of each claim.

The location monument on which this notice is posted is situated within:

Section <u>30</u>, Township <u>18 SOUTH</u>, Range <u>16 EAST</u>, Gila & Salt River Meridian, Pima County, Arizona and this claim encompasses portions of the following quarter section(s): <u>THE SE 1/4 OF SECTION 30 & THE NE 1/4 OF SECTION</u> <u>30, T18S, R16E</u>, Gila & Salt River Meridian, Pima County, Arizona.

The location monument is set inside the <u>SOUTHWEST</u> corner of the claim, approximately 1 foot <u>EAST</u> of the <u>WEST</u> line of the claim and 1 foot <u>NORTH</u> of the <u>SOUTH</u> line of the claim.

The locality of this claim with reference to some natural object or permanent monument and additional information (if any) concerning its locality are as follows:

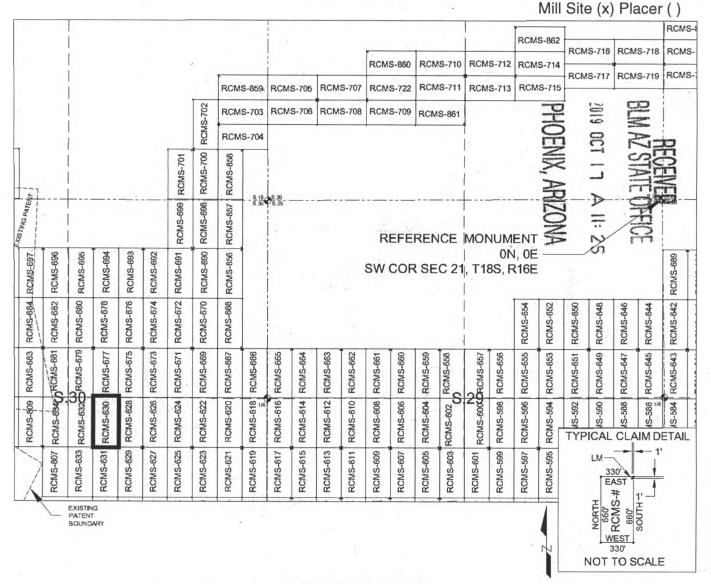
The SOUTHWEST CORNER of the claim is located 3317 feet South and 7576 feet West from the Southwest Corner of Section 21, T18S, R16E, Gila & Salt River Meridian, Pima County, Arizona.

The undersigned, as agent for and on behalf of the locator, claims the ground as described above and as set forth on the attached claim map. This mill site claim is not intended to encroach on any private fee property or federal land that is not open for location. This mill site claim has been located for the purpose of appropriating nonmineral land (if any) that may lie within the boundaries of the underlying lode claim(s). This mill site claim is not intended as an abandonment of the underlying lode claim(s).

DATED AND POSTED on the ground this 44 day of OCT, 2019.

BY: JOEL KARTCHNER	ale
AGENT: Darling Geomatics	71

1.



MILL SITE MAP

## SCALE 1" = 1320 ft.

D

300

0

1-

S

\_

 $\odot$ 

2

2

- The above map depicts the <u>RCMS-630</u> mill site claim, which is located in Section(s) <u>30</u>, Township <u>18 SOUTH</u>, Range <u>16 EAST</u>, Gila & Salt River Meridian, Pima County, Arizona.
- 2. The type of corner and location monuments used are as follows: <u>2"X2"X5' WOOD POSTS</u>.
- <u>The SOUTHWEST CORNER of the claim is located 3317 feet South and 7576 feet West from the Southwest</u> <u>Corner of Section 21, T18S, R16E, Gila & Salt River Meridian, Pima County, Arizona</u>. The bearings of side lines are <u>NORTH</u> and <u>SOUTH</u> and the bearings of the end lines are <u>EAST</u> and <u>WEST</u>. Distances in feet between claim corners are 330 feet for end lines and 660 for side lines.

#### LOCATION NOTICE FOR MILL SITE CLAIM

NOTICE IS HEREBY GIVEN that the RCMS-631 mill site claim

has been located by:

Rosemont Copper Company 5255 East Williams Circle Suite 1065 Tucson, Arizona 85711

	0	3	00
BLM	5	6107	
Date	Ē	00	RB
Stamp	$\ge$		SIG
	A	لنــ	AR
	BIZ	$\triangleright$	Se
	0		H
	A	N	2
	Tilda.	5	

D

HC.

5

00

2

The general course of this claim is <u>NORTH TO SOUTH</u> and it is situated in the Rosemont Mining District in <u>Pima</u> County, Arizona. This claim is <u>660</u> feet in length and <u>330</u> feet in width, comprising approximately 5 acres. This claim is marked by five monuments, one at each corner and one at the location monument of each claim.

The location monument on which this notice is posted is situated within:

Section <u>30</u>, Township <u>18 SOUTH</u>, Range <u>16 EAST</u>, Gila & Salt River Meridian, Pima County, Arizona and this claim encompasses portions of the following quarter section(s): <u>THE SE 1/4 OF SECTION 30, T18S, R16E</u>, Gila & Salt River Meridian, Pima County, Arizona.

The location monument is set inside the <u>NORTHWEST</u> corner of the claim, approximately 1 foot <u>EAST</u> of the <u>WEST</u> line of the claim and 1 foot <u>SOUTH</u> of the <u>NORTH</u> line of the claim.

The locality of this claim with reference to some natural object or permanent monument and additional information (if any) concerning its locality are as follows:

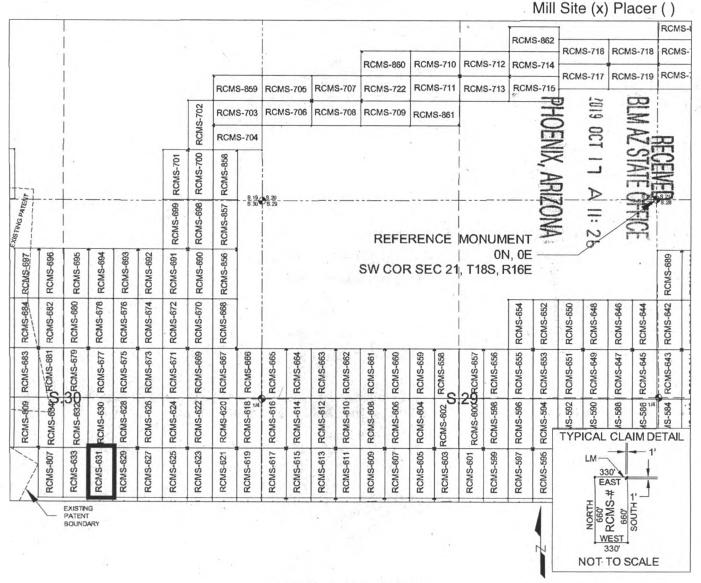
The NORTHWEST CORNER of the claim is located 3317 feet South and 7576 feet West from the Southwest Corner of Section 21, T18S, R16E, Gila & Salt River Meridian, Pima County, Arizona.

The undersigned, as agent for and on behalf of the locator, claims the ground as described above and as set forth on the attached claim map. This mill site claim is not intended to encroach on any private fee property or federal land that is not open for location. This mill site claim has been located for the purpose of appropriating nonmineral land (if any) that may lie within the boundaries of the underlying lode claim(s). This mill site claim is not intended as an abandonment of the underlying lode claim(s).

DATED AND POSTED on the ground this \_\_\_\_\_ day of \_\_\_\_\_ day of \_\_\_\_\_, 2019.

BY: JOEL KARTCHAREN AGENT: Darling Geomatics





MILL SITE MAP

## SCALE 1" = 1320 ft.

- 1. The above map depicts the <u>RCMS-631</u> mill site claim, which is located in Section(s) <u>30</u>, Township <u>18 SOUTH</u>, Range <u>16 EAST</u>, Gila & Salt River Meridian, Pima County, Arizona.
- 2. The type of corner and location monuments used are as follows: <u>2"X2"X5' WOOD POSTS</u>.
- 3. <u>The NORTHWEST CORNER of the claim is located 3317 feet South and 7576 feet West from the Southwest</u> <u>Corner of Section 21, T18S, R16E, Gila & Salt River Meridian, Pima County, Arizona</u>. The bearings of side lines are <u>NORTH</u> and <u>SOUTH</u> and the bearings of the end lines are <u>EAST</u> and <u>WEST</u>. Distances in feet between claim corners are 330 feet for end lines and 660 for side lines.

MC45782

w

#### LOCATION NOTICE FOR MILL SITE CLAIM

NOTICE IS HEREBY GIVEN that the RCMS-632 mill site claim

has been located by:

Rosemont Copper Company 5255 East Williams Circle Suite 1065 Tucson, Arizona 85711

BLM Date Stamp	PHOENIX, ARIZONA	2019 OCT 17 A 11: 2	RECEIVED BLM AZ STATE OFFICE
		5	

A

C H

S

The general course of this claim is <u>SOUTH TO NORTH</u> and it is situated in the Rosemont Mining District in <u>Pima</u> County, Arizona. This claim is <u>660</u> feet in length and <u>330</u> feet in width, comprising approximately 5 acres. This claim is marked by five monuments, one at each corner and one at the location monument of each claim.

The location monument on which this notice is posted is situated within:

Section <u>30</u>, Township <u>18 SOUTH</u>, Range <u>16 EAST</u>, Gila & Salt River Meridian, Pima County, Arizona and this claim encompasses portions of the following quarter section(s): <u>THE SE 1/4 OF SECTION 30 & THE NE 1/4 OF SECTION</u> <u>30</u>, <u>T18S</u>, <u>R16E</u>, Gila & Salt River Meridian, Pima County, Arizona.

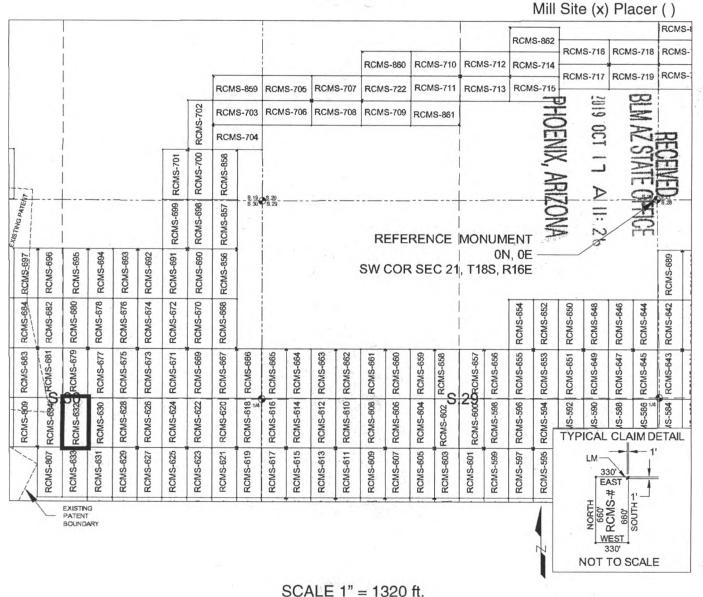
The location monument is set inside the <u>SOUTHEAST</u> corner of the claim, approximately 1 foot <u>WEST</u> of the <u>EAST</u> line of the claim and 1 foot <u>NORTH</u> of the <u>SOUTH</u> line of the claim.

The locality of this claim with reference to some natural object or permanent monument and additional information (if any) concerning its locality are as follows:

The undersigned, as agent for and on behalf of the locator, claims the ground as described above and as set forth on the attached claim map. This mill site claim is not intended to encroach on any private fee property or federal land that is not open for location. This mill site claim has been located for the purpose of appropriating nonmineral land (if any) that may lie within the boundaries of the underlying lode claim(s). This mill site claim is not intended as an abandonment of the underlying lode claim(s).

DATED AND POSTED on the ground this  $4^{th}$  day of 0cT, 2019.

BY: JOEL KARTCHNER KI AGENT: Darling Geomatics



# MILL SITE MAP

1. The above map depicts the <u>RCMS-632</u> mill site claim, which is located in Section(s) <u>30</u>, Township <u>18 SOUTH</u>, Range <u>16 EAST</u>, Gila & Salt River Meridian, Pima County, Arizona.

- 2. The type of corner and location monuments used are as follows: 2"X2"X5' WOOD POSTS.
- 3. <u>The SOUTHEAST CORNER of the claim is located 3317 feet South and 7576 feet West from the Southwest</u> <u>Corner of Section 21, T18S, R16E, Gila & Salt River Meridian, Pima County, Arizona</u>. The bearings of side lines are <u>NORTH</u> and <u>SOUTH</u> and the bearings of the end lines are <u>EAST</u> and <u>WEST</u>. Distances in feet between claim corners are 330 feet for end lines and 660 for side lines.

MC45782

100

D

#### LOCATION NOTICE FOR MILL SITE CLAIM

NOTICE IS HEREBY GIVEN that the RCMS-633 mill site claim

has been located by:

Rosemont Copper Company 5255 East Williams Circle Suite 1065 Tucson, Arizona 85711

BLM	몽	6102	
Date	Ŭ U	20	RR
Stamp	WX, /	-	STATE
	AR	Þ	EB
	20	=	Ŧ
	$\leq$	: 25	R

D

C

----

5

The general course of this claim is <u>NORTH TO SOUTH</u> and it is situated in the Rosemont Mining District in <u>Pima</u> County, Arizona. This claim is <u>660</u> feet in length and <u>330</u> feet in width, comprising approximately 5 acres. This claim is marked by five monuments, one at each corner and one at the location monument of each claim.

The location monument on which this notice is posted is situated within:

Section <u>30</u>, Township <u>18 SOUTH</u>, Range <u>16 EAST</u>, Gila & Salt River Meridian, Pima County, Arizona and this claim encompasses portions of the following quarter section(s): <u>THE SE 1/4 OF SECTION 30, T18S, R16E</u>, Gila & Salt River Meridian, Pima County, Arizona.

The location monument is set inside the <u>NORTHEAST</u> corner of the claim, approximately 1 foot <u>WEST</u> of the <u>EAST</u> line of the claim and 1 foot <u>SOUTH</u> of the <u>NORTH</u> line of the claim.

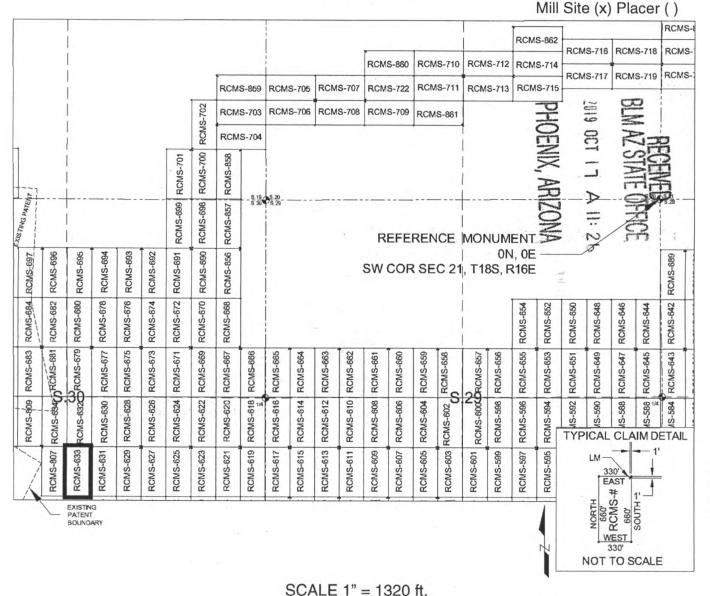
The locality of this claim with reference to some natural object or permanent monument and additional information (if any) concerning its locality are as follows:

The NORTHEAST CORNER of the claim is located 3317 feet South and 7576 feet West from the Southwest Corner of Section 21, T18S, R16E, Gila & Salt River Meridian, Pima County, Arizona.

The undersigned, as agent for and on behalf of the locator, claims the ground as described above and as set forth on the attached claim map. This mill site claim is not intended to encroach on any private fee property or federal land that is not open for location. This mill site claim has been located for the purpose of appropriating nonmineral land (if any) that may lie within the boundaries of the underlying lode claim(s). This mill site claim is not intended as an abandonment of the underlying lode claim(s).

DATED AND POSTED on the ground this 4tm day of OCT, 2019.

By: JOEL FARTCINER AGENT: Darling Geomatics



MILL SITE MAP

### 1. The above map depicts the <u>RCMS-633</u> mill site claim, which is located in Section(s) <u>30</u>, Township <u>18 SOUTH</u>, Range <u>16 EAST</u>, Gila & Salt River Meridian, Pima County, Arizona.

- 2. The type of corner and location monuments used are as follows: 2"X2"X5' WOOD POSTS.
- <u>The NORTHEAST CORNER of the claim is located 3317 feet South and 7576 feet West from the Southwest</u> <u>Corner of Section 21, T18S, R16E, Gila & Salt River Meridian, Pima County, Arizona</u>. The bearings of side lines are <u>NORTH</u> and <u>SOUTH</u> and the bearings of the end lines are <u>EAST</u> and <u>WEST</u>. Distances in feet between claim corners are 330 feet for end lines and 660 for side lines.

MC457825

D

### LOCATION NOTICE FOR MILL SITE CLAIM

NOTICE IS HEREBY GIVEN that the RCMS-634 mill site claim

has been located by:

Rosemont Copper Company 5255 East Williams Circle Suite 1065 Tucson, Arizona 85711

BLM AZ STATE OFFICE Date Stamp				
	Date	 PHOENIX, ARIZONA	OCT IT A II: 2	RECEIVED BLM AZ STATE OFFICE

0

5

00

2

The general course of this claim is <u>SOUTH TO NORTH</u> and it is situated in the Rosemont Mining District in <u>Pima</u> County, Arizona. This claim is <u>660</u> feet in length and <u>330</u> feet in width, comprising approximately 5 acres. This claim is marked by five monuments, one at each corner and one at the location monument of each claim.

The location monument on which this notice is posted is situated within:

Section <u>30</u>, Township <u>18 SOUTH</u>, Range <u>16 EAST</u>, Gila & Salt River Meridian, Pima County, Arizona and this claim encompasses portions of the following quarter section(s): <u>THE SW 1/4 OF SECTION 30</u>, <u>THE NW 1/4 OF SECTION 30</u>, <u>THE NW 1/4 OF SECTION 30</u>, <u>THE SE 1/4 OF SECTION 30 & THE NE 1/4 OF SECTION 30</u>, <u>T18S</u>, <u>R16E</u>, Gila & Salt River Meridian, Pima County, Arizona.

The location monument is set inside the <u>SOUTHWEST</u> corner of the claim, approximately 1 foot <u>EAST</u> of the <u>WEST</u> line of the claim and 1 foot <u>NORTH</u> of the <u>SOUTH</u> line of the claim.

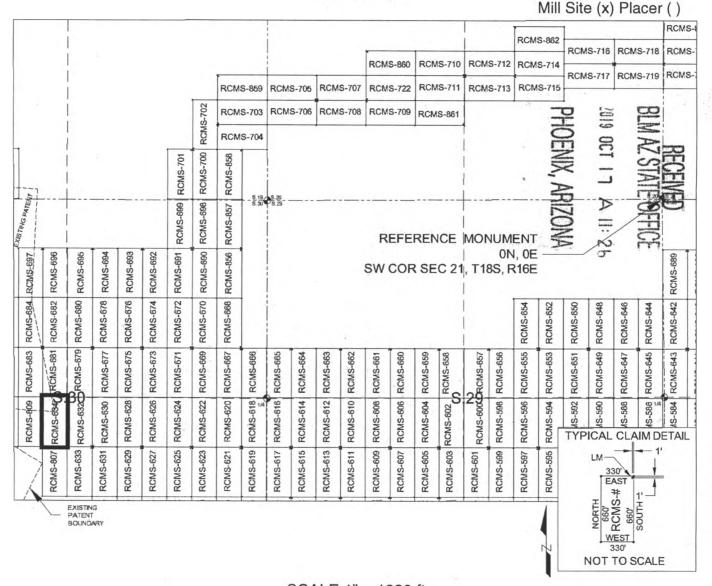
The locality of this claim with reference to some natural object or permanent monument and additional information (if any) concerning its locality are as follows:

The SOUTHWEST CORNER of the claim is located 3317 feet South and 8236 feet West from the Southwest Corner of Section 21, T18S, R16E, Gila & Salt River Meridian, Pima County, Arizona.

The undersigned, as agent for and on behalf of the locator, claims the ground as described above and as set forth on the attached claim map. This mill site claim is not intended to encroach on any private fee property or federal land that is not open for location. This mill site claim has been located for the purpose of appropriating nonmineral land (if any) that may lie within the boundaries of the underlying lode claim(s). This mill site claim is not intended as an abandonment of the underlying lode claim(s).

	141		
DATED AND POSTED on the ground this _	4th day of	OCT	, 2019.
5			,,

By:	JOEL	KARTCHNER	alex
AGE	NT: Darling	Geomatics	



38

0

-

СЛ

1

8

26

MILL SITE MAP

# SCALE 1" = 1320 ft.

- 1. The above map depicts the <u>RCMS-634</u> mill site claim, which is located in Section(s) <u>30</u>, Township <u>18 SOUTH</u>, Range <u>16 EAST</u>, Gila & Salt River Meridian, Pima County, Arizona.
- 2. The type of corner and location monuments used are as follows: <u>2"X2"X5' WOOD POSTS</u>.
- 3. <u>The SOUTHWEST CORNER of the claim is located 3317 feet South and 8236 feet West from the Southwest Corner of Section 21, T18S, R16E, Gila & Salt River Meridian, Pima County, Arizona</u>. The bearings of side lines are <u>NORTH</u> and <u>SOUTH</u> and the bearings of the end lines are <u>EAST</u> and <u>WEST</u>. Distances in feet between claim corners are 330 feet for end lines and 660 for side lines.

### LOCATION NOTICE FOR MILL SITE CLAIM

NOTICE IS HEREBY GIVEN that the RCMS-635 mill site claim

has been located by:

Rosemont Copper Company 5255 East Williams Circle Suite 1065 Tucson, Arizona 85711

BLM		PHOE	2019 00	BLMA
Date Stamp		XIN	CT	REO Z ST
		R	-	AFE
		170	AII	0 FF
	j.	K	: 26	R

0 F

СЛ \_\_\_\_

00

N

The general course of this claim is SOUTH TO NORTH and it is situated in the Rosemont Mining District in Pima County, Arizona. This claim is 660 feet in length and 330 feet in width, comprising approximately 5 acres. This claim is marked by five monuments, one at each corner and one at the location monument of each claim.

The location monument on which this notice is posted is situated within:

Section 28, Township 18 SOUTH, Range 16 EAST, Gila & Salt River Meridian, Pima County, Arizona and this claim encompasses portions of the following quarter section(s): THE NW 1/4 OF SECTION 28, T18S, R16E, Gila & Salt River Meridian, Pima County, Arizona.

The location monument is set inside the SOUTHEAST corner of the claim, approximately 1 foot WEST of the EAST line of the claim and 1 foot NORTH of the SOUTH line of the claim.

The locality of this claim with reference to some natural object or permanent monument and additional information (if any) concerning its locality are as follows:

The SOUTHEAST CORNER of the claim is located 1997 feet South and 1664 feet East from the Southwest Corner of Section 21, T18S, R16E, Gila & Salt River Meridian, Pima County, Arizona.

The undersigned, as agent for and on behalf of the locator, claims the ground as described above and as set forth on the attached claim map. This mill site claim is not intended to encroach on any private fee property or federal land that is not open for location. This mill site claim has been located for the purpose of appropriating nonmineral land (if any) that may lie within the boundaries of the underlying lode claim(s). This mill site claim is not intended as an abandonment of the underlying lode claim(s).

				8.21	S.20															S.20						
				5.28		/	/					MON	CE	REN	EFE	R				5.29	S.30*	RCMS-857	RCMS-698	RCMS-699		
RCMS-685	RCMS-686	RCMS-687	RCMS-688	RCMS-689					1	I, 0E 816E		, T18	C 21	R SE	COR	SW						RCMS-856	RCMS-690	RCMS-691	RCMS-692	RCMS-693
RCMS-635	RCMS-636	RCMS-638	RCMS-640	RCMS-642	RCMS-644	RCMS-646	RCMS-648	RCMS-650	RCMS-652	RCMS-654								T 1	PATEN			RCMS-668	RCMS-670	RCMS-672	RCMS-674	RCMS-676
	RCMS-637	RCMS-639	RCMS-641	RCMS-643	RCMS-645	RCMS-647	RCMS-649	RCMS-651	RCMS-653	RCMS-655	RCMS-656	CRCMS-657	CONS-658	RCMS-659	RCMS-660	RCMS-661	RCMS-662	RCMS-663	RCMS-664	RCMS-665	RCMS-666	RCMS-667	RCMS-669	RCMS-671	RCMS-673	RCMS-675
	DINA	RCMS-580	Bcuthaz	RCMS-584	1045-306	RCMS-588	RCMS-590	RCMS-592	RCMS-594	RCMS-596	RCMS-598	RCMS-600CRCMS-657	RCMS-602	RCMS-604	RCMS-606	RCMS-608	RCMS-610	RCMS-612	RCMS-614	RCMS-616	RCMS-618	RCMS-620	RCMS-622	RCMS-624	RCMS-626	RCMS-628
RUENE		RCMS-581	Rews-sec Bcastizez	RCMS-585	ACKARN -	RCMS-589	RCMS-591	RCMS-593	RCMS-595	RCMS-597	RCMS-599	RCMS-601	RCMS-603	RCMS-605	RCMS-607	RCMS-609	RCMS-611	RCMS-560 RCMS-613	RCMS-615	RCMS-617	RCMS-619	RCMS-621	RCMS-623	RCMS-625	RCMS-627	RCMS-629
3	MILOFFICE	Ci live	ZRCINS-30	RCMS-532	ACCORTAN	RCMS-536	RCMS-538	RCMS-540	RCMS-542	RCMS-544	RCMS-546	RCMS-548	RCMS-550	RCMS-552	RCMS-554	BARCMS-556	STRCMS-558	RCMS-560	RCMS-562	RCMS-564	RCMS-566	RCMS-568	RCMS-570	RCMS-572	RCMS-574	RCMS-576
			0-	RCMS-533	"RCMS-535	RCMS-537	RCMS-539	RCMS-541	RCMS-543	RCMS-545	RCMS-547	RCMS-549	RCMS-551	RCMS-553	RCMS-555	RCMS-557	RCMS-559	RCMS-561	RCMS-563	&RCMS-565	RCMS-567	RCMS-569	RCMS-571	RCMS-573	RCMS-575	RCMS-577
TAIL	M DE 		CAL (	YPIC	S-485 RCMS-486	RCMS-488	RCMS-490	RCMS-492	RCMS-494	RCMS-496	RCMS-498	RCMS-500	RCMS-502	RCMS-504	RCMS-506	RCMS-508	RCMS-510	RCMS-512	RCMS-514	RCMS-516 KBRCMS-565	RCMS-518 MRCMS-567	RCMS-520	RCMS-522	RCMS-524	RCMS-526	RCMS-528
	1	ST	RCMS-# P		S-485	S-487	S-489	S-491	S-493	S-495	S-497	S-499	r	PATEN	EXISTING	E	S-509	S-511	S-513	S-515	S-517	S-519	S-521	S-523	S-525	S-527

MILL SITE MAP

# SCALE 1" = 1320 ft.

AMC457827

- 1. The above map depicts the <u>RCMS-635</u> mill site claim, which is located in Section(s) <u>28</u>, Township <u>18 SOUTH</u>, Range <u>16 EAST</u>, Gila & Salt River Meridian, Pima County, Arizona.
- 2. The type of corner and location monuments used are as follows: <u>2"X2"X5' WOOD POSTS</u>.
- 3. <u>The SOUTHEAST CORNER of the claim is located 1997 feet South and 1664 feet East from the Southwest</u> <u>Corner of Section 21, T18S, R16E, Gila & Salt River Meridian, Pima County, Arizona</u>. The bearings of side lines are <u>NORTH</u> and <u>SOUTH</u> and the bearings of the end lines are <u>EAST</u> and <u>WEST</u>. Distances in feet between claim corners are 330 feet for end lines and 660 for side lines.

### LOCATION NOTICE FOR MILL SITE CLAIM

NOTICE IS HEREBY GIVEN that the RCMS-636 mill site claim

has been located by:

Rosemont Copper Company 5255 East Williams Circle Suite 1065 Tucson, Arizona 85711

BLM	-0		B	
	5	\$		
Date	Ĕ	8	RB	
Stamp	2		SB	
	X	_	Zm	
	A	-	m m	
		D	90	
	0	=		
	-	N	2	

D 100

0 =

S

\_

>

The general course of this claim is SOUTH TO NORTH and it is situated in the Rosemont Mining District in Pima County, Arizona. This claim is 660 feet in length and 330 feet in width, comprising approximately 5 acres. This claim is marked by five monuments, one at each corner and one at the location monument of each claim.

The location monument on which this notice is posted is situated within:

Section 28, Township 18 SOUTH, Range 16 EAST, Gila & Salt River Meridian, Pima County, Arizona and this claim encompasses portions of the following quarter section(s): THE NW 1/4 OF SECTION 28, T18S, R16E, Gila & Salt River Meridian, Pima County, Arizona.

The location monument is set inside the SOUTHWEST corner of the claim, approximately 1 foot EAST of the WEST line of the claim and 1 foot NORTH of the SOUTH line of the claim.

The locality of this claim with reference to some natural object or permanent monument and additional information (if any) concerning its locality are as follows:

OD The SOUTHWEST CORNER of the claim is located 1997 feet South and 1004 feet East from the Southwest Corner of Section 21, T18S, R16E, Gila & Salt River Meridian, Pima County, Arizona. 00

The undersigned, as agent for and on behalf of the locator, claims the ground as described above and as set forth on the attached claim map. This mill site claim is not intended to encroach on any private fee property or federal land that is not open for location. This mill site claim has been located for the purpose of appropriating nonmineral land (if any) that may lie within the boundaries of the underlying lode claim(s). This mill site claim is not intended as an abandonment of the underlying lode claim(s).

DATED AND POSTED on the ground this

day of September

ENT: Darling Geomatics

	-	-		- 5.19	S.20 S.29															S.20	S.21 S.28				
	RCMS-699	RCMS-698	RCMS-857						R	EFE	REN	ICE						/	/						
RCMS-693 RCMS-692	KCIMS-691	RCMS-690	RCMS-856						sw	COF	RSE	C 21	  , T18 		1, OE R16E					÷	RCMS-689	RCMS-688	RCMS-687	RCMS-686	RCMS-685
RCMS-676 RCMS-674	RCIMS-6/2	RCMS-670	RCMS-668	-		EXISTING PATEN DUNDAR	т —						   		RCMS-654	RCMS-652	RCMS-650	RCMS-648	RCMS-646	RCMS-644	RCMS-642	RCMS-640	RCMS-638	RCMS-636	RCMS-635
RCMS-675 RCMS-673	HCIMS-6/1	RCMS-669	RCMS-667	RCMS-666	RCMS-665	RCMS-664	RCMS-663	RCMS-662	RCMS-661	RCMS-660	RCMS-659	RCMS-658	CRCMS-657	RCMS-656	RCMS-655	RCMS-653	RCMS-651	RCMS-649	RCMS-647	RCMS-645	RCMS-643	RCMS-641	RCMS-639	RCMS-637	
RCMS-628 RCMS-626	RCIMS-024	RCMS-622	RCMS-620	RCMS-618	RCMS-616	RCMS-614	RCMS-612	RCMS-610	RCMS-608	RCMS-606	RCMS-604	RCMS-602 RCMS-658	RCMS-600CRCMS-657	RCMS-598	RCMS-596	RCMS-594	RCMS-592	RCMS-590	RCMS-588	時の特別	RCMS-584	Busha	RCMS-580	DIN N	T
RCMS-629 RCMS-627	KUMS-020	RCMS-623	RCMS-621	RCMS-619	RCMS-617	RCMS-615	RCMS-613	RCMS-611	RCMS-609	RCMS-607	RCMS-605	RCMS-603	RCMS-601	RCMS-599	RCMS-597	RCMS-595	RCMS-593	RCMS-591	RCMS-589	NJX, SAH	RCMS-585	Rowstan Vacous das 1 2004 6442	RCMS-581	STATE	FORME
RCMS-576 RCMS-574	KUMS-5/2	RCMS-570	RCMS-568	RCMS-566	RCMS-564	RCMS-562	RCMS-560 RCMS-613	TRCMS-558	BARCMS-556	RCMS-554	RCMS-552	RCMS-550	RCMS-548	RCMS-546	RCMS-544	RCMS-542	RCMS-540	RCMS-538	RCMS-536	LANA	RCMS-532	Achistan Y	VITIOL	2 T T T T	
RCMS-577 RCMS-575	KCMS-5/3	RCMS-571	RCMS-569	RCMS-567	RCMS-565	RCMS-583	RCMS-56	RCMS-559	RCMS-557	RCMS-556	RCMS-553	RCMS-551	RCMS-549	RCMS-547	RCMS-545	RCMS-543	RCMS-541	RCMS-539	RCMS-537	RCMS-535	RCMS-533				
RCMS-528 RCMS-526	RCMS-524	RCMS-522	RCMS-520	RCMS-518	RCMS-516 WBRCMS-565	RCMS-514	RCMS-512	RCMS-510	RCMS-508	RCMS-506	RCMS-504	RCMS-502	RCMS-500	RCMS-498	RCMS-496	RCMS-494	RCMS-492	RCMS-490	RCMS-488		YPI			M DE	TA
S-527 S-525 S-525	0.96-0	S-521	S-519	S-517	S-515	S-513	S-511	S-509	E	XISTING	G PATEN	т	S-499	S-497	S-495	S-493	S-491	S-489	S-487	S-485		660'# 9	ST	. 1	

MILL SITE MAP

## SCALE 1" = 1320 ft.

AMC45782

00

- 1. The above map depicts the <u>RCMS-636</u> mill site claim, which is located in Section(s) <u>28</u>, Township <u>18 SOUTH</u>, Range <u>16 EAST</u>, Gila & Salt River Meridian, Pima County, Arizona.
- 2. The type of corner and location monuments used are as follows: <u>2"X2"X5' WOOD POSTS</u>.
- 3. <u>The SOUTHWEST CORNER of the claim is located 1997 feet South and 1004 feet East from the Southwest</u> <u>Corner of Section 21, T18S, R16E, Gila & Salt River Meridian, Pima County, Arizona</u>. The bearings of side lines are <u>NORTH</u> and <u>SOUTH</u> and the bearings of the end lines are <u>EAST</u> and <u>WEST</u>. Distances in feet between claim corners are 330 feet for end lines and 660 for side lines.

### LOCATION NOTICE FOR MILL SITE CLAIM

NOTICE IS HEREBY GIVEN that the RCMS-637 mill site claim

has been located by:

Rosemont Copper Company 5255 East Williams Circle Suite 1065 Tucson, Arizona 85711

BLM	-0	2019	PP
	六	400	
Date	Ě	8	RID
Stamp	-		SE
	X		<b>TH</b>
			AN
	20	$\triangleright$	00
	Z	-	T
	9		ð
	S	N	77
	and the second s	0	

D

385  $\bigcirc$ 

1

S

00 N

The general course of this claim is NORTH TO SOUTH and it is situated in the Rosemont Mining District in Pima County, Arizona. This claim is 660 feet in length and 330 feet in width, comprising approximately 5 acres. This claim is marked by five monuments, one at each corner and one at the location monument of each claim.

The location monument on which this notice is posted is situated within:

Section 28, Township 18 SOUTH, Range 16 EAST, Gila & Salt River Meridian, Pima County, Arizona and this claim encompasses portions of the following quarter section(s): THE SW 1/4 OF SECTION 28 & THE NW 1/4 OF SECTION 28, T18S, R16E, Gila & Salt River Meridian, Pima County, Arizona.

The location monument is set inside the NORTHWEST corner of the claim, approximately 1 foot EAST of the WEST line of the claim and 1 foot SOUTH of the NORTH line of the claim.

The locality of this claim with reference to some natural object or permanent monument and additional information (if any) concerning its locality are as follows:

The NORTHWEST CORNER of the claim is located 1997 feet South and 1004 feet East from the Southwest Corner of Section 21, T18S, R16E, Gila & Salt River Meridian, Pima County, Arizona.

The undersigned, as agent for and on behalf of the locator, claims the ground as described above and as set forth on the attached claim map. This mill site claim is not intended to encroach on any private fee property or federal land that is not open for location. This mill site claim has been located for the purpose of appropriating nonmineral land (if any) that may lie within the boundaries of the underlying lode claim(s). This mill site claim is not intended as an abandonment of the underlying lode claim(s).

19 day of September BV: DATED AND POSTED on the ground this

T: Darling Geoma

		-	-		- 5.19	S.20 S.29																S.21 S.28				
		RCMS-699	RCMS-698	RCMS-857						R	EFE	REN	ICE	MON					/	/			. ^			`
RCMS-693	RCMS-692	RCMS-691	RCMS-690	RCMS-856						SW	COF	RSE	C 21	  , T18 		N, OE R16E						RCMS-689	RCMS-688	RCMS-687	RCMS-686	RCMS-685
RCMS-676	RCMS-674	RCMS-672	RCMS-670	RCMS-668			EXISTIN PATEN DUNDAR	T -						   		RCMS-654	RCMS-652	RCMS-650	RCMS-648	RCMS-646	RCMS-644	RCMS-642	RCMS-640	RCMS-638	RCMS-636	RCMS-635
RCMS-675	RCMS-673	RCMS-671	RCMS-669	RCMS-667	RCMS-666	RCMS-665	RCMS-664	RCMS-663	RCMS-662	RCMS-661	RCMS-660	RCMS-659	RCMS-658	CRCMS-657	RCMS-656	RCMS-655	RCMS-653	RCMS-651	RCMS-649	RCMS-647	RCMS-645	RCMS-643	RCMS-641	RCMS-639	RCMS-637	
RCMS-628	RCMS-626	RCMS-624	RCMS-622	RCMS-620	RCMS-618	RCMS-616	RCMS-614	RCMS-612	RCMS-610	RCMS-608	RCMS-606	RCMS-604	RCMS-602 RCMS-658	RCMS-600CRCMS-657	RCMS-598	RCMS-596	RCMS-594	RCMS-592	RCMS-590	RCMS-588	RCMS-586	RGUS-584	RCMS-582	RCMS-580	200	1
RCMS-629	RCMS-627	RCMS-625	RCMS-623	RCMS-621	RCMS-619	RCMS-617	RCMS-615	RCMS-613	RCMS-611	RCMS-609	RCMS-607	RCMS-605	RCMS-603	RCMS-601	RCMS-599	RCMS-597	RCMS-595	RCMS-593	RCMS-591	RCMS-589	RCMS-587	AUNAL	RCMS-583	-581	N AZ ST	nev
RCMS-576	RCMS-574	RCMS-572	RCMS-570	RCMS-568	RCMS-566	RCMS-564	RCMS-562	RCMS-560	TRCMS-558	BARCMS-556	RCMS-554	RCMS-552	RCMS-550	RCMS-548	RCMS-546	RCMS-544	RCMS-542	RCMS-540	RCMS-538	RCMS-536	RCMS-534	JULINE JAS	RCMS-531	>	ZSTATE OFFICE	EIVEN
RCMS-577	RCMS-575	RCMS-573	RCMS-571	RCMS-569	%RCMS-567	RCMS-565	RCMS-563	RCMS-56	RCMS-559	RCMS-557	RCMS-556	RCMS-553	RCMS-551	RCMS-549	RCMS-547	RCMS-545	RCMS-543	RCMS-541	RCMS-539	RCMS-537	RCMS-535	RCMS/683	97 :	2	Ŕ	201
RCMS-528	RCMS-526	RCMS-524	RCMS-522	RCMS-520	RCMS-518	RCMS-516k	RCMS-514	RCMS-512	RCMS-510	RCMS-508	RCMS-506	RCMS-504	RCMS-502	RCMS-500 <sup>k</sup>	RCMS-498	RCMS-496	RCMS-494	RCMS-492	RCMS-490	RCMS-488		YPI			IM DE	TA
S-527	S-525	S-523	S-521	S-519	S-517	S-515	S-513	S-511	S-509	E	EXISTING	G PATEN	π	S-499	S-497	S-495	S-493	S-491	S-489	S-487	S-485		660' H	ST	1	

MILL SITE MAP

## SCALE 1" = 1320 ft.

- 1. The above map depicts the <u>RCMS-637</u> mill site claim, which is located in Section(s) <u>28</u>, Township <u>18 SOUTH</u>, Range <u>16 EAST</u>, Gila & Salt River Meridian, Pima County, Arizona.
- 2. The type of corner and location monuments used are as follows: <u>2"X2"X5' WOOD POSTS</u>.
- 3. <u>The NORTHWEST CORNER of the claim is located 1997 feet South and 1004 feet East from the Southwest</u> <u>Corner of Section 21, T18S, R16E, Gila & Salt River Meridian, Pima County, Arizona</u>. The bearings of side lines are <u>NORTH</u> and <u>SOUTH</u> and the bearings of the end lines are <u>EAST</u> and <u>WEST</u>. Distances in feet between claim corners are 330 feet for end lines and 660 for side lines.

MC457829

NOT TO SCALE

D

Mill Cite (w) Discour ()

### LOCATION NOTICE FOR MILL SITE CLAIM

NOTICE IS HEREBY GIVEN that the RCMS-638 mill site claim

has been located by:

Rosemont Copper Company 5255 East Williams Circle Suite 1065 Tucson, Arizona 85711

	무	1019	巴
BLM	õ	0	
Date		2	の祖
	$\mathbb{X}$	-	Sig
Stamp	T	_	AN
	B	D	JE
	2		Ŧ
	2		5
	1-	25	I
		J	

The general course of this claim is <u>SOUTH TO NORTH</u> and it is situated in the Rosemont Mining District in <u>Pima</u> County, Arizona. This claim is <u>660</u> feet in length and <u>330</u> feet in width, comprising approximately 5 acres. This claim is marked by five monuments, one at each corner and one at the location monument of each claim.

The location monument on which this notice is posted is situated within:

Section <u>28</u>, Township <u>18 SOUTH</u>, Range <u>16 EAST</u>, Gila & Salt River Meridian, Pima County, Arizona and this claim encompasses portions of the following quarter section(s): <u>THE NW 1/4 OF SECTION 28, T18S</u>, <u>R16E</u>, Gila & Salt River Meridian, Pima County, Arizona.

The location monument is set inside the <u>SOUTHEAST</u> corner of the claim, approximately 1 foot <u>WEST</u> of the <u>EAST</u> line of the claim and 1 foot <u>NORTH</u> of the <u>SOUTH</u> line of the claim.

The locality of this claim with reference to some natural object or permanent monument and additional information (if any) concerning its locality are as follows:

The SOUTHEAST CORNER of the claim is located 1997 feet South and 1004 feet East from the Southwest Corner of Section 21, T18S, R16E, Gila & Salt River Meridian, Pima County, Arizona.

The undersigned, as agent for and on behalf of the locator, claims the ground as described above and as set forth on the attached claim map. This mill site claim is not intended to encroach on any private fee property or federal land that is not open for location. This mill site claim has been located for the purpose of appropriating nonmineral land (if any) that may lie within the boundaries of the underlying lode claim(s). This mill site claim is not intended as an abandonment of the underlying lode claim(s).

DATED AND POSTED on the ground this \_\_\_\_\_ day of \_\_\_\_\_ *September*, 2019.

AGENT: Darling Geomatics

			-	-	S.19/	S.20 S.29				7		1.				_	_	_			S.20	S.21				
		RCMS-699	RCMS-698	RCMS-857	5.30	VS.29				R	EFE	REN	ICE	I MON					/	/	S	5.28				
RCMS-693	RCMS-692	RCMS-691	RCMS-690	RCMS-856						sw	COF	RSE	C 21	  , T1  		N, OE R16E						RCMS-689	RCMS-688	RCMS-687	RCMS-686	RCMS-685
RCMS-676	RCMS-674	RCMS-672	RCMS-670	RCMS-668			EXISTING PATEN UNDAR	T						   		RCMS-654	RCMS-652	RCMS-650	RCMS-648	RCMS-646	RCMS-644	RCMS-642	RCMS-640	RCMS-638	RCMS-636	RCMS-635
RCMS-675	RCMS-673	RCMS-671	RCMS-669	RCMS-667	RCMS-666	RCMS-665	RCMS-664	RCMS-663	RCMS-662	RCMS-661	RCMS-660	RCMS-659	C RCMS-658	CRCMS-657	RCMS-656	RCMS-655	RCMS-653	RCMS-651	RCMS-649	RCMS-647	RCMS-645	RCMS-643	RCMS-641	RCMS-639	RCMS-637	
RCMS-628	RCMS-626	RCMS-624	RCMS-622	RCMS-620	RCMS-618	RCMS-616	RCMS-614	RCMS-612	RCMS-610	RCMS-608	RCMS-606	RCMS-604	RCMS-602	RCMS-600CRCMS-657	RCMS-598	RCMS-596	RCMS-594	RCMS-592	RCMS-590	RCMS-588	PCMS-586	RCMS-584	COMS-582	RCMS-580	D	
RCMS-629	RCMS-627	RCMS-625	RCMS-623	RCMS-621	RCMS-619	RCMS-617	RCMS-615	RCMS-613	RCMS-611	RCMS-609	RCMS-607	RCMS-605	RCMS-603	RCMS-601	RCMS-599	RCMS-597	RCMS-595	RCMS-593	RCMS-591	RCMS-589	IN CHI	RCMS-586	Rgmbbs8	RCMS-581	MAZS	H
RCMS-576	RCMS-574	RCMS-572	RCMS-570	RCMS-568	RCMS-566	RCMS-564	RCMS-562	RCMS-560	TERCMS-558	PARCMS-556	RCMS-554	RCMS-552	RCMS-550	RCMS-548	RCMS-546	RCMS-544	RCMS-542	RCMS-540	RCMS-538	RCMS-536	PAYS-PAY	KCINS-532	Ha-shar 1: 27		INTE OFFICE	LIVED
RCMS-577	RCMS-575	RCMS-573	RCMS-571	RCMS-569	"RCMS-567	RCMS-565	RCMS-563	RCMS-56	RCMS-559	RCMS-557	RCMS-556	RCMS-553	RCMS-551	RCMS-549	RCMS-547	RCMS-545	RCMS-543	RCMS-541	RCMS-539	RCMS-537	"RCMS 535	RCMS-533	1:27		R	
RCMS-528	RCMS-526	RCMS-524	RCMS-522	RCMS-520	RCMS-518	RCMS-516k	RCMS-514	RCMS-512	RCMS-510	RCMS-508	RCMS-506	RCMS-504	RCMS-502	RCMS-500	RCMS-498	RCMS-496	RCMS-494	RCMS-492	RCMS-490	RCMS-488	RCMS-486		CAL (	-	M DE	TA
S-527	S-525	S-523	S-521	S-519	S-517	S-515	S-513	S-511	S-509	E	EXISTING	G PATEN	п	S-499	S-497	S-495	S-493	S-491	S-489	S-487	S-485		660' H P	ST	1	

MILL SITE MAP

## SCALE 1" = 1320 ft.

AMCU

J

8

30

NOT TO SCALE

- 1. The above map depicts the <u>RCMS-638</u> mill site claim, which is located in Section(s) <u>28</u>, Township <u>18 SOUTH</u>, Range <u>16 EAST</u>, Gila & Salt River Meridian, Pima County, Arizona.
- 2. The type of corner and location monuments used are as follows: <u>2"X2"X5' WOOD POSTS</u>.
- 3. <u>The SOUTHEAST CORNER of the claim is located 1997 feet South and 1004 feet East from the Southwest</u> <u>Corner of Section 21, T18S, R16E, Gila & Salt River Meridian, Pima County, Arizona</u>. The bearings of side lines are <u>NORTH</u> and <u>SOUTH</u> and the bearings of the end lines are <u>EAST</u> and <u>WEST</u>. Distances in feet between claim corners are 330 feet for end lines and 660 for side lines.



### LOCATION NOTICE FOR MILL SITE CLAIM

NOTICE IS HEREBY GIVEN that the RCMS-639 mill site claim

has been located by:

**Rosemont Copper Company** 5255 East Williams Circle Suite 1065 Tucson, Arizona 85711

		12	60
BLM Date Stamp	PHOENIX, ARIZO	1019 OCT IT A II	RECEIVED BLM AZ STATE OFF
	NA	: 27	R

D JE

0

-----S

The general course of this claim is NORTH TO SOUTH and it is situated in the Rosemont Mining District in Pima County, Arizona. This claim is 660 feet in length and 330 feet in width, comprising approximately 5 acres. This claim is marked by five monuments, one at each corner and one at the location monument of each claim.

The location monument on which this notice is posted is situated within:

Section 28, Township 18 SOUTH, Range 16 EAST, Gila & Salt River Meridian, Pima County, Arizona and this claim encompasses portions of the following quarter section(s): THE SW 1/4 OF SECTION 28 & THE NW 1/4 OF SECTION 28, T18S, R16E, Gila & Salt River Meridian, Pima County, Arizona.

The location monument is set inside the NORTHEAST corner of the claim, approximately 1 foot WEST of the EAST line of the claim and 1 foot SOUTH of the NORTH line of the claim.

The locality of this claim with reference to some natural object or permanent monument and additional information (if any) concerning its locality are as follows:

The NORTHEAST CORNER of the claim is located 1997 feet South and 1004 feet East from the Southwest Corner of Section 21, T18S, R16E, Gila & Salt River Meridian, Pima County, Arizona.

00 The undersigned, as agent for and on behalf of the locator, claims the ground as described above and as set forth on 11 the attached claim map. This mill site claim is not intended to encroach on any private fee property or federal land that is not open for location. This mill site claim has been located for the purpose of appropriating nonmineral land (if any) that may lie within the boundaries of the underlying lode claim(s). This mill site claim is not intended as an abandonment of the underlying lode claim(s).

By:\_\_\_\_\_ , 2019. DATED AND POSTED on the ground this

: Darling Geomatics

-

		-	-		- 5.19	S.20 5 29																S.21 S.28				
		RCMS-699	RCMS-698	RCMS-857						R	EFE	REN	ICE	MON	NUM	ENT			/	/						
RCMS-693	RCMS-692	RCMS-691	RCMS-690	RCMS-856						sw	COF	R SE	C 21	  , T18 		1, OE R16E						RCMS-689	RCMS-688	RCMS-687	RCMS-686	RCMS-685
RCMS-676	RCMS-674	RCMS-672	RCMS-670	RCMS-668			EXISTING PATEN DUNDAR	T						   		RCMS-654	RCMS-652	RCMS-650	RCMS-648	RCMS-646	RCMS-644	RCMS-642	RCMS-640	RCMS-638	RCMS-636	RCMS-635
RCMS-675	RCMS-673	RCMS-671	RCMS-669	RCMS-667	RCMS-666	RCMS-665	RCMS-664	RCMS-663	RCMS-662	RCMS-661	RCMS-660	RCMS-659	2 RCMS-658	CRCMS-657	RCMS-656	RCMS-655	RCMS-653	RCMS-651	RCMS-649	RCMS-647	RCMS-645	RCMS-643	RCMS-641	RCMS-639	RCMS-637	
RCMS-628	RCMS-626	RCMS-624	RCMS-622	RCMS-620	RCMS-618	RCMS-616	RCMS-614	RCMS-612	RCMS-610	RCMS-608	RCMS-606	RCMS-604	RCMS-602	RCMS-600CRCMS-657	RCMS-598	RCMS-596	RCMS-594	RCMS-592	RCMS-590	RCMS-588	RdMS-586	RCMS-584	RGMS-582	RCMS-580	22	-
RCMS-629	RCMS-627	RCMS-625	RCMS-623	RCMS-621	RCMS-619	RCMS-617	RCMS-615	RCMS-560 RCMS-613	RCMS-611	RCMS-609	RCMS-607	RCMS-605	RCMS-603	RCMS-601	RCMS-599	RCMS-597	RCMS-595	RCMS-593	RCMS-591	RCMS-589	INTENNY SPRIT	RCMS-585	rcM3(384)	RCMS-581	MA7S	PHO
RCMS-576	RCMS-574	RCMS-572	RCMS-570	RCMS-568	RCMS-566	RCMS-564	RCMS-562	RCMS-560	SRCMS-558	PARCMS-556	RCMS-554	RCMS-552	RCMS-55d	RCMS-548	RCMS-546	RCMS-544	RCMS-542	RCMS-540	RCMS-538	RCMS-536	AHHA	RCMS-532	2 :    ROVS-541 PC/03084 196WS-582		ATF OFFICE	ENED.
RCMS-577	RCMS-575	RCMS-573	RCMS-571	RCMS-569	»RCMS-567	BRCMS-565	RCMS-563	RCMS-56	RCMS-559	RCMS-557	RCMS-556	RCMS-553	RCMS-551	RCMS-549	RCMS-547	RCMS-545	RCMS-543	RCMS-541	RCMS-539	RCMS-537	RCMEAGE	RCMS-533	27		R	
RCMS-528	RCMS-526	RCMS-524	RCMS-522	RCMS-520	RCMS-518 MRCMS-567	RCMS-516k	RCMS-514	RCMS-512	RCMS-510	RCMS-508	RCMS-506	RCMS-504	RCMS-502	RCMS-500	RCMS-498	RCMS-496	RCMS-494	RCMS-492	RCMS-490	RCMS-488		TYPI			M DE	TAI
S-527	S-525	S-523	S-521	S-519	S-517	S-515	S-513	S-511	S-509	E	EXISTING	S PATEN	т	S-499	S-497	S-495	S-493	S-491	S-489	S-487	S-485		660' mg	ST	-	

MILL SITE MAP

## SCALE 1" = 1320 ft.

- 1. The above map depicts the <u>RCMS-639</u> mill site claim, which is located in Section(s) <u>28</u>, Township <u>18 SOUTH</u>, Range <u>16 EAST</u>, Gila & Salt River Meridian, Pima County, Arizona.
- 2. The type of corner and location monuments used are as follows: <u>2"X2"X5' WOOD POSTS</u>.
- 3. <u>The NORTHEAST CORNER of the claim is located 1997 feet South and 1004 feet East from the Southwest</u> <u>Corner of Section 21, T18S, R16E, Gila & Salt River Meridian, Pima County, Arizona</u>. The bearings of side lines are <u>NORTH</u> and <u>SOUTH</u> and the bearings of the end lines are <u>EAST</u> and <u>WEST</u>. Distances in feet between claim corners are 330 feet for end lines and 660 for side lines.

MC45783

NOT TO SCALE

D



.....

#### LOCATION NOTICE FOR MILL SITE CLAIM

NOTICE IS HEREBY GIVEN that the RCMS-640 mill site claim

has been located by:

Rosemont Copper Company 5255 East Williams Circle Suite 1065 Tucson, Arizona 85711

IZONA	A II: 27	OFFICE
	ONA	11: 27

100

0

JT.

 $\infty$ 

w

The general course of this claim is SOUTH TO NORTH and it is situated in the Rosemont Mining District in Pima County, Arizona. This claim is 660 feet in length and 330 feet in width, comprising approximately 5 acres. This claim is marked by five monuments, one at each corner and one at the location monument of each claim.

The location monument on which this notice is posted is situated within:

Section 28, Township 18 SOUTH, Range 16 EAST, Gila & Salt River Meridian, Pima County, Arizona and this claim encompasses portions of the following quarter section(s): THE NW 1/4 OF SECTION 28, T18S, R16E, Gila & Salt River Meridian, Pima County, Arizona.

The location monument is set inside the SOUTHWEST corner of the claim, approximately 1 foot EAST of the WEST line of the claim and 1 foot NORTH of the SOUTH line of the claim.

The locality of this claim with reference to some natural object or permanent monument and additional information (if any) concerning its locality are as follows:

The SOUTHWEST CORNER of the claim is located 1997 feet South and 344 feet East from the Southwest Corner of Section 21, T18S, R16E, Gila & Salt River Meridian, Pima County, Arizona.

The undersigned, as agent for and on behalf of the locator, claims the ground as described above and as set forth on the attached claim map. This mill site claim is not intended to encroach on any private fee property or federal land that is not open for location. This mill site claim has been located for the purpose of appropriating nonmineral land (if any) that may lie within the boundaries of the underlying lode claim(s). This mill site claim is not intended as an abandonment of the underlying lode claim(s).

DATED AND POSTED on the ground this

19 day of <u>September</u>, 20 BV: True

Darling Geomatic

REFERENCE         MONUMENT           000-91024         009-91024         009-91024         009-91024         009-91024         009-91024         009-91024         009-91024         009-91024         009-91024         009-91024         009-91024         009-91024         009-91024         009-91024         009-91024         009-91024         009-91024         009-91024         009-91024         009-91024         009-91024         009-91024         009-91024         009-91024         009-91024         009-91024         009-91024         009-91024         009-91024         009-91024         009-91024         009-91024         009-91024         009-91024         009-91024         009-91024         009-91024         009-91024         009-91024         009-91024         009-91024         009-91024         009-91024         009-91024         009-91024         009-91024         009-91024         009-91024         009-91024         009-91024         009-91024         009-91024         009-91024         009-91024         009-91024         009-91024         009-91024         009-91024         009-91024         009-91024         009-91024         009-91024         009-91024         009-91024         009-91024         009-91024         009-91024         009-91024         009-91024         009-91024         009-91024         009-910			ш	-	ш	S. 19,	S.20				_				L							S.20	8.21		Pla		
Bis SND2			RCMS-699	RCMS-698	RCMS-857	5.30	5.29				R	EFE	REN	ICE						/	/		S.28				
5-827         RCMS-528         RCMS-528         RCMS-528         RCMS-528         RCMS-627         RCMS-626         RCMS-617         RCMS-626         RCMS-616         RCMS-626         RCMS-616         RCMS-626         RCMS-616         RCMS-626         RCMS-616         RCMS-666         <	RCMS-693	RCMS-692	RCMS-691	RCMS-690	RCMS-856						sw	COF	RSE	C 21	  , T1								RCMS-689	RCMS-688	RCMS-687	RCMS-686	RCMS-685
<ul> <li>S-327 RCMS-528 RCMS-577 RCMS-576 RCMS-629 RCMS-630 RCMS-630 RCMS-630 RCMS-630 RCMS-641 RCMS-640 RCMS-641 RC</li></ul>	RCMS-676	RCMS-674	RCMS-672	RCMS-670	RCMS-668			PATEN									RCMS-654	RCMS-652	RCMS-650	RCMS-648	RCMS-646	RCMS-644	RCMS-642	RCMS-640	RCMS-638	RCMS-636	RCMS-635
5-527 RCMS-528 RCMS-577 RCMS-577 RCMS-577 RCMS-573 RCMS-525 5-523 RCMS-524 RCMS-573 RCMS-573 RCMS-573 RCMS-625 5-523 RCMS-524 RCMS-573 RCMS-573 RCMS-625 5-513 RCMS-520 RCMS-569 RCMS-568 RCMS-619 5-513 RCMS-514 RCMS-569 RCMS-568 RCMS-619 5-513 RCMS-514 RCMS-569 RCMS-569 RCMS-619 8-491 RCMS-519 RCMS-559 RCMS-569 RCMS-619 5-491 RCMS-508 RCMS-554 RCMS-569 RCMS-690 5-491 RCMS-519 RCMS-554 RCMS-569 RCMS-569 8-491 RCMS-519 RCMS-554 RCMS-569 RCMS-569 5-491 RCMS-519 RCMS-554 RCMS-569 RCMS-569 8-491 RCMS-519 RCMS-554 RCMS-569 RCMS-569 8-491 RCMS-519 RCMS-554 RCMS-569 RCMS-569 8-491 RCMS-519 RCMS-554 RCMS-569 RCMS-569 8-491 RCMS-500 RCMS-554 RCMS-558 RCMS-569 8-491 RCMS-501 RCMS-554 RCMS-569 RCMS-569 8-491 RCMS-501 RCMS-554 RCMS-556 RCMS-569 8-491 RCMS-501 RCMS-553 RCMS-554 RCMS-569 8-491 RCMS-503 RCMS-553 RCMS-554 RCMS-569 8-491 RCMS-503 RCMS-553 RCMS-554 RCMS-569 8-491 RCMS-503 RCMS-553 RCMS-554 RCMS-569 8-491 RCMS-503 RCMS-535 RCMS-538 RCMS-569 8-491 RCMS-533 RCMS-533 RCMS-538 RCMS-569 8-491 RCMS-533 RCMS-533 RCMS-533 RCMS-530 8-401 RCMS-533 RCMS-533 RCMS-533 RCMS-534 RCMS-569 10111 1011 1011 1011 1011 1011 1011 1	RCMS-675	RCMS-673	RCMS-671	RCMS-669	RCMS-667			RCMS-664	RCMS-663	RCMS-662	RCMS-661	RCMS-660	RCMS-659	RCMS-658	C CRCMS-657	RCMS-656	RCMS-655	RCMS-653	RCMS-651	RCMS-649	RCMS-647	RCMS-645	RCMS-643	(RCMS-641			
5-527         RCMS-578         RCMS-577         RCMS-576         RCMS-576         RCMS-576         RCMS-626           5-523         RCMS-524         RCMS-575         RCMS-573         RCMS-574         RCMS-627           5-523         RCMS-524         RCMS-575         RCMS-576         RCMS-626           5-519         RCMS-520         RCMS-568         RCMS-619           5-513         RCMS-516         RCMS-568         RCMS-619           5-513         RCMS-516         RCMS-568         RCMS-619           5-513         RCMS-516         RCMS-568         RCMS-619           5-513         RCMS-514         RCMS-568         RCMS-619           5-513         RCMS-514         RCMS-569         RCMS-619           5-513         RCMS-514         RCMS-569         RCMS-619           5-513         RCMS-514         RCMS-569         RCMS-619           5-513         RCMS-514         RCMS-569         RCMS-619           5-513         RCMS-516         RCMS-569         RCMS-619           5-513         RCMS-556         RCMS-569         RCMS-619           5-514         RCMS-556         RCMS-569         RCMS-619           5-518         RCMS-550         RCMS-569	RCMS-628	RCMS-626	RCMS-624	RCMS-622	RCMS-620	RCMS-618	RCMS-616	RCMS-614	RCMS-612	RCMS-610	RCMS-608	RCMS-606	RCMS-604	RCMS-602	RCMS-600C	RCMS-598	RCMS-596	RCMS-594	RCMS-592	RCMS-590	RCMS-588	APPle A	RCMS-584	kolls-feld	RCMS-580		P
5-522 RCMS-528 RCMS-573 RCMS-551 RCMS-5	RCMS-629	RCMS-627	RCMS-625	RCMS-623	RCMS-621	RCMS-619	RCMS-617	RCMS-615	RCMS-613	RCMS-611	RCMS-609	RCMS-607	RCMS-605	RCMS-603	RCMS-601	RCMS-599	RCMS-597	RCMS-595	RCMS-593	RCMS-591	RCMS-589	Xg-ANHI	RCMS-585	BCMSLEBB	RCMS-581	NTATE D	RENED
S-527 RCMS-528 RCMS-571 S-523 RCMS-524 RCMS-575 S-523 RCMS-524 RCMS-575 S-519 RCMS-524 RCMS-575 S-519 RCMS-522 RCMS-567 S-517 RCMS-518 RCMS-566 S-517 RCMS-518 RCMS-566 S-513 RCMS-516 RCMS-566 S-513 RCMS-516 RCMS-566 S-513 RCMS-516 RCMS-566 S-513 RCMS-516 RCMS-567 S-513 RCMS-516 RCMS-567 S-513 RCMS-518 RCMS-566 S-513 RCMS-568 RCMS-514 RCMS-569 S-499 RCMS-508 RCMS-551 RCMS-508 RCMS-551 S-499 RCMS-508 RCMS-553 S-491 RCMS-508 RCMS-553 S-491 RCMS-508 RCMS-553 S-493 RCMS-498 RCMS-553 S-493 RCMS-508 RCMS-553 S-493 RCMS-498 RCMS-553 S-493 RCMS-508 RCMS-553 S-493 RCMS-553 RCMS-553 RCMS-553 S-493 RCMS-553 RCMS-5	RCMS-576	RCMS-574	RCMS-572	RCMS-570	RCMS-568	RCMS-566	RCMS-564	RCMS-562	RCMS-560	TERCMS-558	PACMS-556	RCMS-564	RCMS-552	RCMS-550	RCMS-548	RCMS-546	RCMS-544	RCMS-542	RCMS-540	RCMS-538	RCMS-536	ROM PI	RCMS-532	Badistal	TIVE	HIOL HIOL	
12         12         12         12         12         12         12         12         12         12         12         12         12         12         12         12         12         12         12         12         12         12         12         12         12         12         12         12         12         12         12         12         12         12         12         12         12         12         12         12         12         12         12         12         12         12         12         12         12         12         12         12         12         12         12         12         12         12         12         12         12         12         12         12         12         12         12         12         12         12         12         12         12         12         12         12         12         12         12         12         12         12         12         12         12         12         12         12         12         12         12         12         12         12         12         12         12         12         12         12         12         12<	RCMS-577	RCMS-575	RCMS-573	RCMS-571	RCMS-569	MRCMS-567	BRCMS-565	RCMS-563	RCMS-561			RCMS-556	RCMS-553	RCMS-551		RCMS-547	RCMS-545	RCMS-543	RCMS-541	RCMS-539	RCMS-537	"RCMS-535	RCMS-533				
12         12         12         12         12         12         12         12         12         12         12         12         12         12         12         12         12         12         12         12         12         12         12         12         12         12         12         12         12         12         12         12         12         12         12         12         12         12         12         12         12         12         12         12         12         12         12         12         12         12         12         12         12         12         12         12         12         12         12         12         12         12         12         12         12         12         12         12         12         12         12         12         12         12         12         12         12         12         12         12         12         12         12         12         12         12         12         12         12         12         12         12         12         12         12         12         12         12         12         12         12         12<	RCMS-528	RCMS-526	RCMS-524	RCMS-522	RCMS-520		RCMS-5168	RCMS-514	RCMS-512	RCMS-510	RCMS-508	RCMS-506	RCMS-504	RCMS-502	RCMS-500 <sup>k</sup>	RCMS-498	RCMS-496	RCMS-494	RCMS-492	RCMS-490	RCMS-488	RCMS-486	ΓΥΡΙ		-	M DE	TAI
See 383	S-527	S-525	S-523	S-521	S-519	S-517	S-515	S-513	S-511	S-509	E	EXISTING	G PATEN	т	S-499	S-497	S-495	S-493	S-491	S-489	S-487	S-485		EA	ST	1	

AMC45

832

MILL SITE MAP

1. The above map depicts the <u>RCMS-640</u> mill site claim, which is located in Section(s) <u>28</u>, Township <u>18 SOUTH</u>, Range <u>16 EAST</u>, Gila & Salt River Meridian, Pima County, Arizona.

SCALE 1" = 1320 ft.

- 2. The type of corner and location monuments used are as follows: 2"X2"X5' WOOD POSTS.
- 3. <u>The SOUTHWEST CORNER of the claim is located 1997 feet South and 344 feet East from the Southwest</u> <u>Corner of Section 21, T18S, R16E, Gila & Salt River Meridian, Pima County, Arizona</u>. The bearings of side lines are <u>NORTH</u> and <u>SOUTH</u> and the bearings of the end lines are <u>EAST</u> and <u>WEST</u>. Distances in feet between claim corners are 330 feet for end lines and 660 for side lines.

### LOCATION NOTICE FOR MILL SITE CLAIM

NOTICE IS HEREBY GIVEN that the RCMS-641 mill site claim

has been located by:

Rosemont Copper Company 5255 East Williams Circle Suite 1065 Tucson, Arizona 85711

	70	10	<u>5</u>
BLM	ō	40	
Date	Ŭ	8	RB
Stamp	9		SB
	1	_	20
	R	Þ	BB
	0	-	五
	all and a second	N	$\langle \rangle$
	2	1	1.1.3

D

385

04

S

00

The general course of this claim is <u>NORTH TO SOUTH</u> and it is situated in the Rosemont Mining District in <u>Pima</u> County, Arizona. This claim is <u>660</u> feet in length and <u>330</u> feet in width, comprising approximately 5 acres. This claim is marked by five monuments, one at each corner and one at the location monument of each claim.

The location monument on which this notice is posted is situated within:

Section <u>28</u>, Township <u>18 SOUTH</u>, Range <u>16 EAST</u>, Gila & Salt River Meridian, Pima County, Arizona and this claim encompasses portions of the following quarter section(s): <u>THE SW 1/4 OF SECTION 28 & THE NW 1/4 OF SECTION</u> <u>28, T18S, R16E</u>, Gila & Salt River Meridian, Pima County, Arizona.

The location monument is set inside the <u>NORTHWEST</u> corner of the claim, approximately 1 foot <u>EAST</u> of the <u>WEST</u> line of the claim and 1 foot <u>SOUTH</u> of the <u>NORTH</u> line of the claim.

The locality of this claim with reference to some natural object or permanent monument and additional information (if any) concerning its locality are as follows:

The NORTHWEST CORNER of the claim is located 1997 feet South and 344 feet East from the Southwest Corner of Section 21, T18S, R16E, Gila & Salt River Meridian, Pima County, Arizona.

The undersigned, as agent for and on behalf of the locator, claims the ground as described above and as set forth on the attached claim map. This mill site claim is not intended to encroach on any private fee property or federal land that is not open for location. This mill site claim has been located for the purpose of appropriating nonmineral land (if any) that may lie within the boundaries of the underlying lode claim(s). This mill site claim is not intended as an abandonment of the underlying lode claim(s).

DATED AND POSTED on the ground this \_\_\_\_\_ day of \_\_\_\_\_\_ day of \_\_\_\_\_\_\_

NT: Darling Geomatics

																			١	Mill S	Site	(x)	Pla	cer	()
	RCMS-699 F	RCMS-698	RCMS-857 F	- <u>\$.19</u> 5.30	8.20 8.28				R	EFE	REN	ICE	MON					/	/	5.20 5 <sup>-22</sup>	<u>S.21</u> S.28				
RCMS-693 RCMS-692	RCMS-691	RCMS-690	RCMS-856	1					sw	COF	R SE	C 21	  , T1  		N, OE R16E						RCMS-689	RCMS-688	RCMS-687	RCMS-686	RCMS-685
RCMS-676 RCMS-674	RCMS-672	RCMS-670	RCMS-668			EXISTING PATEN DUNDAR	T –						-    		RCMS-654	RCMS-652	RCMS-650	RCMS-648	RCMS-646	RCMS-644	RCMS-642	RCMS-640	RCMS-638	RCMS-636	RCMS-635
RCMS-675 RCMS-673	RCMS-671	RCMS-669	RCMS-667	RCMS-666	RCMS-665	RCMS-664	RCMS-663	RCMS-662	RCMS-661	RCMS-660	RCMS-659	RCMS-658	CMS-657	RCMS-656	RCMS-655	RCMS-653	RCMS-651	RCMS-649	RCMS-647	RCMS-645	RCMS-643	RCMS-641	RCMS-639	RCMS-637	
RCMS-628 RCMS-626	RCMS-624	RCMS-622	RCMS-620	RCMS-618	RCMS-616	RCMS-614	RCMS-612	RCMS-610	RCMS-608	RCMS-606	RCMS-604	RCMS-602 R	RCMS-600CRCMS-657	RCMS-598	RCMS-596	RCMS-594	RCMS-592	RCMS-590	RCMS-588	BCMS-586	RCMS-584	RCMS-582	RCMS-580	þ	
RCMS-629 RCMS-627	RCMS-625	RCMS-623	RCMS-621	RCMS-619	RCMS-617	RCMS-615	RCMS-613	RCMS-611	RCMS-609	RCMS-607	RCMS-605	RCMS-603	RCMS-601	RCMS-599	RCMS-597	RCMS-595	RCMS-593	RCMS-591	RCMS-589	HOEN	RCMS-585	RCA3085	RCMS-591	1170	DED DED
RCMS-576 RCMS-574	RCMS-572	RCMS-570	RCMS-568	RCMS-566	RCMS-564	RCMS-562	RCMS-560	TRCMS-556	PARCMS-556	RCMS-554	RCMS-552	RCMS-550	RCMS-548	RCMS-546	RCMS-544	RCMS-542	RCMS-540	RCMS-538	RCMS-536	HOENIX, ARILL	RCMS-532	2 :    ROMS-SAL IRCAR BASI REMS-582	INIL VI	INTE UTEINE	ENER S
RCMS-577 RCMS-575	RCMS-573	RCMS-571	RCMS-569	PRCMS-567	RCMS-565	RCMS-503	RCMS-56	RCMS-559	RCMS-557	RCMS-556	RCMS-553	RCMS-551	RCMS-549	RCMS-547	RCMS-545	RCMS-543	RCMS-541	RCMS-539	RCMS-537	RCMAN	RCMS-533	1:27	1V4	Ę	
RCMS-528 RCMS-526	RCMS-524	RCMS-522	RCMS-520	RCMS-518	RCMS-516 82 RCMS-565	RCMS-514	RCMS-512	RCMS-510	RCMS-508	RCMS-506	RCMS-504	RCMS-502	RCMS-500 <sup>k</sup>	RCMS-498	RCMS-496	RCMS-494	RCMS-492	RCMS-490	RCMS-488		TYPI		-	M DE	TA
S-527	S-523	S-521	S-519	S-517	S-515	S-513	S-511	S-509	E	EXISTING	G PATEN	π	S-499	S-497	S-495	S-493	S-491	S-489	S-487	S-485		660' # 200	ST	1	

MILL SITE MAP

#### 1. The above map depicts the <u>RCMS-641</u> mill site claim, which is located in Section(s) <u>28</u>, Township <u>18 SOUTH</u>, Range <u>16 EAST</u>, Gila & Salt River Meridian, Pima County, Arizona.

SCALE 1" = 1320 ft.

- 2. The type of corner and location monuments used are as follows: <u>2"X2"X5' WOOD POSTS</u>.
- 3. <u>The NORTHWEST CORNER of the claim is located 1997 feet South and 344 feet East from the Southwest</u> <u>Corner of Section 21, T18S, R16E, Gila & Salt River Meridian, Pima County, Arizona</u>. The bearings of side lines are <u>NORTH</u> and <u>SOUTH</u> and the bearings of the end lines are <u>EAST</u> and <u>WEST</u>. Distances in feet between claim corners are 330 feet for end lines and 660 for side lines.

MC45783

61

D



### LOCATION NOTICE FOR MILL SITE CLAIM

NOTICE IS HEREBY GIVEN that the <u>RCMS-642</u> mill site claim

has been located by:

Rosemont Copper Company 5255 East Williams Circle Suite 1065 Tucson, Arizona 85711

BLM		1	면	
Date	5	0		
Stamp	回	OCT	NR	
	$\overline{\mathbb{Z}}$		SG	
	N		AN	
e.	RZ	$\triangleright$	00	
	0	-		
1	A	N	<b>FR</b>	
		h.		-

AM

0

5

The general course of this claim is <u>SOUTH TO NORTH</u> and it is situated in the Rosemont Mining District in <u>Pima</u> County, Arizona. This claim is <u>660</u> feet in length and <u>330</u> feet in width, comprising approximately 5 acres. This claim is marked by five monuments, one at each corner and one at the location monument of each claim.

The location monument on which this notice is posted is situated within:

Section <u>28</u>, Township <u>18 SOUTH</u>, Range <u>16 EAST</u>, Gila & Salt River Meridian, Pima County, Arizona and this claim encompasses portions of the following quarter section(s): <u>THE NW 1/4 OF SECTION 28 & THE NE 1/4 OF SECTION</u> <u>29, T18S, R16E</u>, Gila & Salt River Meridian, Pima County, Arizona.

The location monument is set inside the <u>SOUTHEAST</u> corner of the claim, approximately 1 foot <u>WEST</u> of the <u>EAST</u> line of the claim and 1 foot <u>NORTH</u> of the <u>SOUTH</u> line of the claim.

The locality of this claim with reference to some natural object or permanent monument and additional information (if any) concerning its locality are as follows:

The SOUTHEAST CORNER of the claim is located 1997 feet South and 344 feet East from the Southwest Corner of Section 21, T18S, R16E, Gila & Salt River Meridian, Pima County, Arizona.

The undersigned, as agent for and on behalf of the locator, claims the ground as described above and as set forth on the attached claim map. This mill site claim is not intended to encroach on any private fee property or federal land that is not open for location. This mill site claim has been located for the purpose of appropriating nonmineral land (if any) that may lie within the boundaries of the underlying lode claim(s). This mill site claim is not intended as an abandonment of the underlying lode claim(s).

DATED AND POSTED on the ground this <u>19</u> day of <u>September</u>, 2019.

•



MIL 01 / 1

AMC457834

When Filed Return To: Rosemont Copper Company 5255 East Williams Circle Suite 1065 Tucson, Arizona 85711

_			ш.		ш	5.19	S.20 S.29								L							Mill S	S.21				. /
			RCMS-699	RCMS-698	RCMS-857	S.30	VS.29				R	EFE	REN	ICE						/	/	S	S.28				
RCMS-693		RCMS-692	RCMS-691	RCMS-690	RCMS-856						sw	COF	RSE	C 21	  , T1 	ON BS, F	N, OE R16E						RCMS-689	RCMS-688	RCMS-687	RCMS-686	RCMS-685
RCMS-676		RCMS-674	RCMS-672	RCMS-670	RCMS-668			EXISTIN PATEN DUNDAR	п —						   		RCMS-654	RCMS-652	RCMS-650	RCMS-648	RCMS-646	RCMS-644	RCMS-642	RCMS-640	RCMS-638	RCMS-636	RCMS-635
RCMS-675		RCMS-673	RCMS-671	RCMS-669	RCMS-667	RCMS-666	RCMS-665	RCMS-664	RCMS-663	RCMS-662	RCMS-661	RCMS-660	RCMS-659	2 RCMS-658	CRCMS-657	RCMS-656	RCMS-655	RCMS-653	RCMS-651	RCMS-649	RCMS-647	CCMS-645	RCMS-643	RCMS-641	S-580 BCMS-639	RCMS-637	
RCMS-628		RCMS-626	RCMS-624	RCMS-622	RCMS-620	RCMS-618	RCMS-616	RCMS-614	RCMS-612	RCMS-610	RCMS-608	RCMS-606	RCMS-604	RCMS-602	RCMS-600CRCMS-657	RCMS-598	RCMS-596	RCMS-594	RCMS-592	RCMS-590	RCMS-588	<b>BOEN</b>	RCMS-584	RENSI562 RCMS-641	RCMS 599-	IN ATO	DEC
RCMS-629		RCMS-627	RCMS-625	RCMS-623	RCMS-621	RCMS-619	RCMS-617	RCMS-615	RCMS-613	RCMS-611	RCMS-609	RCMS-607	RCMS-605	RCMS-603 RCMS-602	RCMS-601	RCMS-599	RCMS-597	RCMS-596	RCMS-593	RCMS-591	RCMS-589	KaskARZ	RCMS-585		TALL RCMS-581	TATE OF	THE P
RCMS-576		RCMS-574	RCMS-572	RCMS-570	RCMS-568	RCMS-566	RCMS-564	RCMS-562	RCMS-560 RCMS-613	TERCMS-558	ARCMS-556	RCMS-554	RCMS-552	RCMS-550	RCMS-548	RCMS-546	RCMS-544	RCMS-542	RCMS-540	RCMS-538	RCMS-536	ROWN	RCMS-532	REMS-SOUL REMS-563	1 IVL	5	
RCMS-577		RCMS-575	RCMS-573	RCMS-571	RCMS-569	"RCMS-567	RCMS-565	RCMS-583	RCMS-561	RCMS-559	RCMS-557	RCMS-556	RCMS-553	RCMS-551	RCMS-549	RCMS-547	RCMS-545	RCMS-543	RCMS-541	RCMS-539	RCMS-537	*	RCMS-533		1		
RCMS-528		RCMS-526	RCMS-524	RCMS-522	RCMS-520	RCMS-518	RCMS-516	RCMS-514	RCMS-512	RCMS-510	RCMS-508	RCMS-506	RCMS-504	RCMS-502	RCMS-500	RCMS-498	RCMS-496	RCMS-494	RCMS-492	RCMS-490	RCMS-488	RCMS-486mmRCMS-535		CAL	-	M DE	TAI
S-527	C EDE	S-525	S-523	S-521	S-519	S-517	S-515	S-513	S-511	S-509	E	EXISTING	G PATEN	σ	S-499	S-497	S-495	S-493	S-491	S-489	S-487	S-485		EA	ST		
																						4		HTNON 3: 1 0000 HTM 3: 1 1	<u>IST</u> 30'		

MILL SITE MAP

# SCALE 1" = 1320 ft.

- 1. The above map depicts the <u>RCMS-642</u> mill site claim, which is located in Section(s) <u>28 & 29</u>, Township <u>18 SOUTH</u>, Range <u>16 EAST</u>, Gila & Salt River Meridian, Pima County, Arizona.
- 2. The type of corner and location monuments used are as follows: <u>2"X2"X5' WOOD POSTS</u>.
- 3. <u>The SOUTHEAST CORNER of the claim is located 1997 feet South and 344 feet East from the Southwest Corner of Section 21, T18S, R16E, Gila & Salt River Meridian, Pima County, Arizona</u>. The bearings of side lines are <u>NORTH</u> and <u>SOUTH</u> and the bearings of the end lines are <u>EAST</u> and <u>WEST</u>. Distances in feet between claim corners are 330 feet for end lines and 660 for side lines.

### LOCATION NOTICE FOR MILL SITE CLAIM

NOTICE IS HEREBY GIVEN that the RCMS-643 mill site claim

has been located by:

Rosemont Copper Company 5255 East Williams Circle Suite 1065 Tucson, Arizona 85711

		610	
BLM	0	0	
Date		2	<b>NP</b>
Stamp	×		SIG
	Þ		AH:
	E	Þ	B
	3		开
	2	N	0
	North State	10	L.L.

The general course of this claim is <u>NORTH TO SOUTH</u> and it is situated in the Rosemont Mining District in <u>Pima</u> County, Arizona. This claim is <u>660</u> feet in length and <u>330</u> feet in width, comprising approximately 5 acres. This claim is marked by five monuments, one at each corner and one at the location monument of each claim.

The location monument on which this notice is posted is situated within:

Section <u>28</u>, Township <u>18 SOUTH</u>, Range <u>16 EAST</u>, Gila & Salt River Meridian, Pima County, Arizona and this claim encompasses portions of the following quarter section(s): <u>THE SE 1/4 OF SECTION 29</u>, <u>THE NE 1/4 OF SECTION</u> <u>29</u>, <u>THE SW 1/4 OF SECTION 28 & THE NW 1/4 OF SECTION 28</u>, <u>T18S</u>, <u>R16E</u>, Gila & Salt River Meridian, Pima County, Arizona.

The location monument is set inside the <u>NORTHEAST</u> corner of the claim, approximately 1 foot <u>WEST</u> of the <u>EAST</u> line of the claim and 1 foot <u>SOUTH</u> of the <u>NORTH</u> line of the claim.

The locality of this claim with reference to some natural object or permanent monument and additional information (if any) concerning its locality are as follows:

The NORTHEAST CORNER of the claim is located 1997 feet South and 344 feet East from the Southwest Corner of Section 21, T18S, R16E, Gila & Salt River Meridian, Pima County, Arizona.

The undersigned, as agent for and on behalf of the locator, claims the ground as described above and as set forth on the attached claim map. This mill site claim is not intended to encroach on any private fee property or federal land that is not open for location. This mill site claim has been located for the purpose of appropriating nonmineral land (if any) that may lie within the boundaries of the underlying lode claim(s). This mill site claim is not intended as an abandonment of the underlying lode claim(s).

DATED AND POSTED on the ground this \_\_\_\_\_\_ day of \_\_\_\_\_\_ September\_, 2019.

Darling Geomatic

					S. 19/	S.20 S.29																08.21				
		RCMS-699	RCMS-698	RCMS-857	5.30	¥8.29				R	EFE	REN	ICE						/	/	5	5.28				
RCMS-693	RCMS-692	RCMS-691	RCMS-690	RCMS-856						sw	COF	R SE	C 21	  , T1: 		1, OE R16E						RCMS-689	RCMS-688	RCMS-687	RCMS-686	RCMS-685
RCMS-676	RCMS-674	RCMS-672	RCMS-670	RCMS-668			EXISTING PATEN DUNDAR	ТП								RCMS-654	RCMS-652	RCMS-650	RCMS-648	RCMS-646	RCMS-644	RCMS-642	RCMS-640	RCMS-638	RCMS-636	RCMS-635
RCMS-675	RCMS-673	RCMS-671	RCMS-669	RCMS-667	RCMS-666	RCMS-665	RCMS-664	RCMS-663	RCMS-662	RCMS-661	RCMS-660	RCMS-659	RCMS-658	RCMS-657	RCMS-656	RCMS-655	RCMS-653	RCMS-651	RCMS-649	RCMS-647	RCMS-645	RCMS-643	RCMS-641	RCMS-639	RCMS-637	
RCMS-628	RCMS-626	RCMS-624	RCMS-622	RCMS-620	RCMS-618	RCMS-616	RCMS-614	RCMS-612	RCMS-610	RCMS-608	RCMS-606	RCMS-604	RCMS-602 R	RCMS-600CRCMS-657	RCMS-598	RCMS-596	RCMS-594	RCMS-592	RCMS-590	RCMS-588	GCMS-586	RCMS-584	RCMS-582	RCMS-580	2	
RCMS-629	RCMS-627	RCMS-625	RCMS-623	RCMS-621	RCMS-619	RCMS-617	RCMS-615	RCMS-613	RCMS-611	RCMS-609	RCMS-607	RCMS-605	RCMS-603	RCMS-601	RCMS-599	RCMS-597	RCMS-595	RCMS-593	RCMS-591	RCMS-589		RCMS-585	RCMS-583	Correlation.		n
RCMS-576	RCMS-574	RCMS-572	RCMS-570	RCMS-568	RCMS-566	RCMS-564	RCMS-562	RCMS-560	TRCMS-558	ARCMS-556	RCMS-564	RCMS-552	RCMS-550	RCMS-548	RCMS-546	RCMS-544	RCMS-542	RCMS-540	RCMS-538	RCMS-536	ZAUNA XINAGO		RCMS-531	AILUI	LIVEU	1=-7
RCMS-577	RCMS-575	RCMS-573	RCMS-571	RCMS-569	»RCMS-567	RCMS-565	RCMS-563	RCMS-561	RCMS-559	RCMS-557	RCMS-556	RCMS-553	RCMS-551	RCMS-549	RCMS-547	RCMS-545	RCMS-543	RCMS-541	RCMS-539	RCMS-537	"RCMS/NO	RCMS-533	1.27	JAL .	Tion	
RCMS-528	RCMS-526	RCMS-524	RCMS-522	RCMS-520	RCMS-518	RCMS-516 82 RCMS-565	RCMS-514	RCMS-512	RCMS-510	RCMS-508	RCMS-506	RCMS-504	RCMS-502	RCMS-500	RCMS-498	RCMS-496	RCMS-494	RCMS-492	RCMS-490	RCMS-488		TYPI		CLAI	M DE	TA
S-527	S-525	S-523	S-521	S-519	S-517	S-515	S-513	S-511	S-509	E	EXISTING	G PATEN	π	S-499	S-497	S-495	S-493	S-491	S-489	S-487	S-485		660' # 2	ST	4	

MILL SITE MAP

## SCALE 1" = 1320 ft.

- 1. The above map depicts the <u>RCMS-643</u> mill site claim, which is located in Section(s) <u>28 & 29</u>, Township <u>18 SOUTH</u>, Range <u>16 EAST</u>, Gila & Salt River Meridian, Pima County, Arizona.
- 2. The type of corner and location monuments used are as follows: <u>2"X2"X5' WOOD POSTS</u>.
- 3. <u>The NORTHEAST CORNER of the claim is located 1997 feet South and 344 feet East from the Southwest</u> <u>Corner of Section 21, T18S, R16E, Gila & Salt River Meridian, Pima County, Arizona</u>. The bearings of side lines are <u>NORTH</u> and <u>SOUTH</u> and the bearings of the end lines are <u>EAST</u> and <u>WEST</u>. Distances in feet between claim corners are 330 feet for end lines and 660 for side lines.

NOT TO SCALE

D

Mill Site (x) Placer ()

#### LOCATION NOTICE FOR MILL SITE CLAIM

NOTICE IS HEREBY GIVEN that the RCMS-644 mill site claim

has been located by:

Rosemont Copper Company 5255 East Williams Circle Suite 1065 Tucson, Arizona 85711

			entretatis	
	무	2019 001	B	1
BLM	9	8	2	
Date	2		い日	
Stamp	×. \	-	圣班	
	÷	D	四田	
	22	-	H	
	Z	N	Ō	
	J. S.	2	1 3 1	

markel 1-

D

The general course of this claim is SOUTH TO NORTH and it is situated in the Rosemont Mining District in Pima County, Arizona. This claim is 660 feet in length and 330 feet in width, comprising approximately 5 acres. This claim is marked by five monuments, one at each corner and one at the location monument of each claim.

The location monument on which this notice is posted is situated within:

Section 29, Township 18 SOUTH, Range 16 EAST, Gila & Salt River Meridian, Pima County, Arizona and this claim encompasses portions of the following quarter section(s): THE NE 1/4 OF SECTION 29, T18S, R16E, Gila & Salt River Meridian, Pima County, Arizona.

The location monument is set inside the SOUTHWEST corner of the claim, approximately 1 foot EAST of the WEST line of the claim and 1 foot NORTH of the SOUTH line of the claim.

The locality of this claim with reference to some natural object or permanent monument and additional information (if any) concerning its locality are as follows:

The SOUTHWEST CORNER of the claim is located 1997 feet South and 316 feet West from the Southwest Corner of 0 Section 21, T18S, R16E, Gila & Salt River Meridian, Pima County, Arizona. ----

CI The undersigned, as agent for and on behalf of the locator, claims the ground as described above and as set forth on the attached claim map. This mill site claim is not intended to encroach on any private fee property or federal land that is not open for location. This mill site claim has been located for the purpose of appropriating nonmineral land (if any) that may lie within the boundaries of the underlying lode claim(s). This mill site claim is not intended as an abandonment of the underlying lode claim(s).

19 day of <u>September</u> By: <u>Marin</u> DATED AND POSTED on the ground this

NT: Darling Geomatics

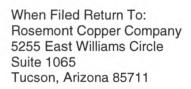
	÷	669 F	698 F	857 F	- <u>\$.19</u> 5.30	\$.20 \$.29															5.20	<u>S.21</u> S.28				
		RCMS-699	RCMS-698	RCMS-857						R	EFE	REN	ICE						/	/						
RCMS-693	RCMS-692	RCMS-691	RCMS-690	RCMS-856						SW	COF	RSE	C 21	  , T1; 	01 85, F	N, OE R16E						RCMS-689	RCMS-688	RCMS-687	RCMS-686	RCMS-685
RCMS-676	RCMS-674	RCMS-672	RCMS-670	RCMS-668			EXISTING PATEN DUNDAR									RCMS-654	RCMS-652	RCMS-650	RCMS-648	RCMS-646	RCMS-644	RCMS-642	RCMS-640	RCMS-638	RCMS-636	RCMS-635
RCMS-675	RCMS-673	RCMS-671	RCMS-669	RCMS-667	RCMS-666	RCMS-665	RCMS-664	RCMS-663	RCMS-662	RCMS-661	RCMS-660	RCMS-659	RCMS-658	CMS-657	RCMS-656	RCMS-655	RCMS-653	RCMS-651	RCMS-649	RCMS-647	RCMS-645	KCMS-643	RCMS-641	10/ RCMS-639	TH WTRUS-637	
RCMS-628	RCMS-626	RCMS-624	RCMS-622	RCMS-620	RCMS-618	RCMS-616	RCMS-614	RCMS-612	RCMS-610	RCMS-608	RCMS-606	RCMS-604	RCMS-602 R(	RCMS-600CRCMS-667	RCMS-598	RCMS-596	RCMS-594	RCMS-592	RCMS-590	RCMS-588	RCMS-586	NO ENHY	RCMS-582	RCMS-580	MALSI	HEC
RCMS-629	RCMS-627	RCMS-625	RCMS-623	RCMS-621	RCMS-619	RCMS-617	RCMS-615	RCMS-613	RCMS-611	RCMS-609	RCMS-607	RCMS-605	RCMS-603	RCMS-601	RCMS-599	RCMS-597	RCMS-595	RCMS-593	RCMS-591	RCMS-589	RCMS-587	Delle Vesse	RCMS-583	RCMS-581	ALCUT	EUEIVED
RCMS-576	RCMS-574	RCMS-572	RCMS-570	RCMS-568	RCMS-566	RCMS-564	RCMS-562	RCMS-560	RCMS-558	PARCMS-556	RCMS-554	RCMS-552	RCMS-550	RCMS-548	RCMS-546	RCMS-544	RCMS-542	RCMS-540	RCMS-538	RCMS-536	RCMS-534	RCMAN	RCMS-531	1.27	S	5
RCMS-577	RCMS-575	RCMS-573	RCMS-571	RCMS-569	»RCMS-567	RCMS-565	RCMS-563	RCMS-56	RCMS-559	RCMS-557	RCMS-556	RCMS-553	RCMS-551	RCMS-549	RCMS-547	RCMS-545	RCMS-543	RCMS-541	RCMS-539	RCMS-537	RCMS-535	RCMS-533		1		
RCMS-528	RCMS-526	RCMS-524	RCMS-522	RCMS-520	RCMS-518 MRCMS-567	RCMS-516 82 RCMS-565	RCMS-514	RCMS-512	RCMS-510	RCMS-508	RCMS-506	RCMS-504	RCMS-502	RCMS-500	RCMS-498	RCMS-496	RCMS-494	RCMS-492	RCMS-490	RCMS-488	0.000	TYPI			M DE	TAIL
S-527	S-525	S-523	S-521	S-519	S-517	S-515	S-513	S-511	S-509	E	XISTING	G PATEN	т	S-499	S-497	S-495	S-493	S-491	S-489	S-487	S-485		EA	ST	1	
																					4			1099 30' 30' 0 SC		

MILL SITE MAP

# SCALE 1" = 1320 ft.

0-

- 1. The above map depicts the <u>RCMS-644</u> mill site claim, which is located in Section(s) <u>29</u>, Township <u>18 SOUTH</u>, Range <u>16 EAST</u>, Gila & Salt River Meridian, Pima County, Arizona.
- 2. The type of corner and location monuments used are as follows: <u>2"X2"X5' WOOD POSTS</u>.
- 3. <u>The SOUTHWEST CORNER of the claim is located 1997 feet South and 316 feet West from the Southwest</u> <u>Corner of Section 21, T18S, R16E, Gila & Salt River Meridian, Pima County, Arizona</u>. The bearings of side lines are <u>NORTH</u> and <u>SOUTH</u> and the bearings of the end lines are <u>EAST</u> and <u>WEST</u>. Distances in feet between claim corners are 330 feet for end lines and 660 for side lines.



### LOCATION NOTICE FOR MILL SITE CLAIM

NOTICE IS HEREBY GIVEN that the RCMS-645 mill site claim

has been located by:

Rosemont Copper Company 5255 East Williams Circle Suite 1065 Tucson, Arizona 85711

	BLM Date Stamp	PHOENIX, ARIZONA	2019 OCT 17 A 11: 27	RECEIVED BLM AZ STATE OFFICE
--	----------------------	------------------	----------------------	---------------------------------

D

3M C

500

S

8

The general course of this claim is <u>NORTH TO SOUTH</u> and it is situated in the Rosemont Mining District in <u>Pima</u> County, Arizona. This claim is <u>660</u> feet in length and <u>330</u> feet in width, comprising approximately 5 acres. This claim is marked by five monuments, one at each corner and one at the location monument of each claim.

The location monument on which this notice is posted is situated within:

Section <u>29</u>, Township <u>18 SOUTH</u>, Range <u>16 EAST</u>, Gila & Salt River Meridian, Pima County, Arizona and this claim encompasses portions of the following quarter section(s): <u>THE SE 1/4 OF SECTION 29 & THE NE 1/4 OF SECTION</u> <u>29, T18S, R16E</u>, Gila & Salt River Meridian, Pima County, Arizona.

The location monument is set inside the <u>NORTHWEST</u> corner of the claim, approximately 1 foot <u>EAST</u> of the <u>WEST</u> line of the claim and 1 foot <u>SOUTH</u> of the <u>NORTH</u> line of the claim.

The locality of this claim with reference to some natural object or permanent monument and additional information (if any) concerning its locality are as follows:

<u>The NORTHWEST CORNER of the claim is located 1997 feet South and 316 feet West from the Southwest Corner of</u> <u>Section 21, T18S, R16E</u>, Gila & Salt River Meridian, Pima County, Arizona.

The undersigned, as agent for and on behalf of the locator, claims the ground as described above and as set forth on the attached claim map. This mill site claim is not intended to encroach on any private fee property or federal land that is not open for location. This mill site claim has been located for the purpose of appropriating nonmineral land (if any) that may lie within the boundaries of the underlying lode claim(s). This mill site claim is not intended as an abandonment of the underlying lode claim(s).

DATED AND POSTED on the ground this \_\_\_\_\_ day of \_\_\_\_\_

By: AGENT: Darling Geometrics

		u.	-	L.	S.19	5.20	2.2														S.20	Site				. /
		RCMS-699	RCMS-698	RCMS-857	- <u>\$.30</u>	€ <u>5</u> 29-				R	EFE	REN	ICE		NUM	ENT			/	/	S	S.28				
RCMS-693	RCMS-692	RCMS-691	RCMS-690	RCMS-856	1					sw	COF	RSE	C 2	 1, T1		N, OE R16E						RCMS-689	RCMS-688	RCMS-687	RCMS-686	RCMS-685
RCMS-676	RCMS-674	RCMS-672	RCMS-670	RCMS-668			EXISTING PATEN DUNDAR	T						   		RCMS-654	RCMS-652	RCMS-650	RCMS-648	RCMS-646	RCMS-644	RCMS-642	RCMS-640	RCMS-638	RCMS-636	RCMS-635
RCMS-675	RCMS-673	RCMS-671	RCMS-669	RCMS-667	RCMS-666	RCMS-665	RCMS-664	RCMS-663	RCMS-662	RCMS-661	RCMS-660	RCMS-659	2 RCMS-658	DRCMS-657	RCMS-656	RCMS-655	RCMS-653	RCMS-651	RCMS-649	RCMS-647	RCMS-645	RCMS-643	RCMS-641	RCMS-639	RCMS-637	
RCMS-628	RCMS-626	RCMS-624	RCMS-622	RCMS-620	RCMS-618	RCMS-616	RCMS-614	RCMS-612	RCMS-610	RCMS-608	RCMS-606	RCMS-604	RCMS-602	RCMS-600CRCMS-657	RCMS-598	RCMS-596	RCMS-594	RCMS-592	RCMS-590	RCMS-588	RCMS-586	Cone sea	RCMS-582	RCMS-580	MTQ	2
RCMS-629	RCMS-627	RCMS-625	RCMS-623	RCMS-621	RCMS-619	RCMS-617	RCMS-615	RCMS-613	RCMS-611	RCMS-609	RCMS-607	RCMS-605	RCMS-603 RCMS-602	RCMS-601	RCMS-599	RCMS-597	RCMS-595	RCMS-593	RCMS-591	RCMS-589	RCMS-587	SCANNED ROOM	RCMS-583	RCMS-581 RCMS-580	AL SIAI	RECE
RCMS-576	RCMS-574	RCMS-572	RCMS-570	RCMS-568	RCMS-566	RCMS-564	RCMS-562	RCMS-560	TRCMS-558	BRCMS-556	RCMS-564	RCMS-552	RCMS-550	RCMS-548	RCMS-546	RCMS-544	RCMS-542	RCMS-540	RCMS-538	RCMS-536	RCMS-534	Margan	RCMS-531		LOLL	RECEIVED
RCMS-577	RCMS-575	RCMS-573	RCMS-571	RCMS-569	RCMS-567	RCMS-565	RCMS-563	RCMS-56	RCMS-559	RCMS-557	RCMS-556	RCMS-553	RCMS-551	RCMS-549	RCMS-547	RCMS-545	RCMS-543	RCMS-541	RCMS-539	RCMS-537	RCMS-535	BRCMS-53	-	1	ĥ	4
RCMS-528	RCMS-526	RCMS-524	RCMS-522	RCMS-520	RCMS-518 MRCMS-567	RCMS-516 88 RCMS-565	RCMS-514	RCMS-512	RCMS-510	RCMS-508	RCMS-506	RCMS-504	RCMS-502	RCMS-500 <sup>k</sup>	RCMS-498	RCMS-496	RCMS-494	RCMS-492	RCMS-490	RCMS-488		TYPI	CAL		M DE	TAIL
S-527	S-525	S-523	S-521	S-519	S-517	S-515	S-513	S-511	S-509	E	XISTIN	G PATEN	п	S-499	S-497	S-495	S-493	S-491	S-489	S-487	S-485		EA	ST	1	
												(en)									4		3	,099 ST 30' O SC		

MILL SITE MAP

. ....

w

\_\_\_\_\_\_

# SCALE 1" = 1320 ft.

- The above map depicts the RCMS-645 mill site claim, which is located in Section(s) 29, Township 18 SOUTH, 1. Range 16 EAST, Gila & Salt River Meridian, Pima County, Arizona.
- 2. The type of corner and location monuments used are as follows: 2"X2"X5' WOOD POSTS.
- 3. The NORTHWEST CORNER of the claim is located 1997 feet South and 316 feet West from the Southwest Corner of Section 21, T18S, R16E, Gila & Salt River Meridian, Pima County, Arizona. The bearings of side lines are NORTH and SOUTH and the bearings of the end lines are EAST and WEST. Distances in feet between claim corners are 330 feet for end lines and 660 for side lines.

#### LOCATION NOTICE FOR MILL SITE CLAIM

NOTICE IS HEREBY GIVEN that the RCMS-646 mill site claim

has been located by:

Rosemont Copper Company 5255 East Williams Circle Suite 1065 Tucson, Arizona 85711

BLM	PHOE	2019 OC	BLMAZ
Date	V		SE
Stamp	1	-	AR
	HIZ	Þ	0 B
	0		書
		27	1.1.1
~			

300

Ch

S

The general course of this claim is <u>SOUTH TO NORTH</u> and it is situated in the Rosemont Mining District in <u>Pima</u> County, Arizona. This claim is <u>660</u> feet in length and <u>330</u> feet in width, comprising approximately 5 acres. This claim is marked by five monuments, one at each corner and one at the location monument of each claim.

The location monument on which this notice is posted is situated within:

Section <u>29</u>, Township <u>18 SOUTH</u>, Range <u>16 EAST</u>, Gila & Salt River Meridian, Pima County, Arizona and this claim encompasses portions of the following quarter section(s): <u>THE NE 1/4 OF SECTION 29, T18S, R16E</u>, Gila & Salt River Meridian, Pima County, Arizona.

The location monument is set inside the <u>SOUTHEAST</u> corner of the claim, approximately 1 foot <u>WEST</u> of the <u>EAST</u> line of the claim and 1 foot <u>NORTH</u> of the <u>SOUTH</u> line of the claim.

The locality of this claim with reference to some natural object or permanent monument and additional information (if any) concerning its locality are as follows:

The SOUTHEAST CORNER of the claim is located 1997 feet South and 316 feet West from the Southwest Corner of Section 21, T18S, R16E, Gila & Salt River Meridian, Pima County, Arizona.

The undersigned, as agent for and on behalf of the locator, claims the ground as described above and as set forth on the attached claim map. This mill site claim is not intended to encroach on any private fee property or federal land that is not open for location. This mill site claim has been located for the purpose of appropriating nonmineral land (if any) that may lie within the boundaries of the underlying lode claim(s). This mill site claim is not intended as an abandonment of the underlying lode claim(s).

19 day of September DATED AND POSTED on the ground this

	ш.	-		S.19	S.20 S.29								1							S.20	8.21				
	RCMS-699	RCMS-698	RCMS-857	5.30	PS 29				R	EFE	REN	ICE	MON					/	/	5.2	S.28				
RCMS-693 RCMS-692	RCMS-691	RCMS-690	RCMS-856						sw	COF	RSE	C 21	  , T18 		N, OE R16E						RCMS-689	RCMS-688	RCMS-687	RCMS-686	RCMS-685
RCMS-676 RCMS-674	RCMS-672	RCMS-670	RCMS-668			EXISTING PATEN DUNDAR	T -								RCMS-654	RCMS-652	RCMS-650	RCMS-648	RCMS-646	RCMS-644	RCMS-642	RCMS-640	RCMS-638	RCMS-636	RCMS-635
RCMS-675 RCMS-673	RCMS-671	RCMS-669	RCMS-667	RCMS-666	RCMS-665	RCMS-664	RCMS-663	RCMS-662	RCMS-661	RCMS-660	RCMS-659	C RCMS-658	CRCMS-657	RCMS-656	RCMS-655	RCMS-653	RCMS-651	RCMS-649	RCMS-647	RCMS-645	RCMS-643	RCMS-641	RCMS-639	RCMS-637	
RCMS-628 RCMS-626	RCMS-624	RCMS-622	RCMS-620	RCMS-618	RCMS-616	RCMS-614	RCMS-612	RCMS-610	RCMS-608	RCMS-606	RCMS-604	RCMS-602	RCMS-600CRCMS-657	RCMS-598	RCMS-596	RCMS-594	RCMS-592	RCMS-590	RCMS-588	BCNS-586	RECMS-SMD	36w8-682	RCMS-580	BIMAZ	
RCMS-629 RCMS-627	RCMS-625	RCMS-623	RCMS-621	RCMS-619	RCMS-617	RCMS-615	RCMS-613	RCMS-611	RCMS-609	RCMS-607	RCMS-605	RCMS-603	RCMS-601	RCMS-599	RCMS-597	RCMS-595	RCMS-593	RCMS-591	RCMS-589	RCM& SRV	ACMS-SND		RCMS-581	STATE	ECEIVE
RCMS-576 RCMS-574	RCMS-572	RCMS-570	RCMS-568	RCMS-566	RCMS-564	RCMS-562	RCMS-560	SRCMS-558	PARCMS-556	RCMS-564	RCMS-552	RCMS-550	RCMS-548	RCMS-546	RCMS-544	RCMS-542	RCMS-540	RCMS-538	RCMS-536	RENS FRAM	KUNSKE	BONS FOR ROMS- F83		OFFICE	0
RCMS-577 RCMS-575	RCMS-573	RCMS-571	RCMS-569	"RCMS-567	BRCMS-565	RCMS-563	RCMS-56	RCMS-559	RCMS-557	RCMS-556	RCMS-553	RCMS-551	RCMS-549	RCMS-547	RCMS-545	RCMS-543	RCMS-541	RCMS-539	RCMS-537	RCMS-535	RCMS-533	·			
RCMS-528 RCMS-526	RCMS-524	RCMS-522	RCMS-520	RCMS-518 MarkCMS-567	RCMS-516 80	RCMS-514	RCMS-512	RCMS-510	RCMS-508	RCMS-506	RCMS-504	RCMS-502	RCMS-500 <sup>kl</sup>	RCMS-498	RCMS-496	RCMS-494	RCMS-492	RCMS-490	RCMS-488	0.63	TYPI			M DE	TAIL
S-527 S-525	S-523	S-521	S-519	S-517	S-515	S-513	S-511	S-509	E	XISTING	G PATEN	т	S-499	S-497	S-495	S-493	S-491	S-489	S-487	S-485		660' H P	ST		

MILL SITE MAP

## SCALE 1" = 1320 ft.

S

\_\_\_\_\_

83

NOT TO SCALE

- 1. The above map depicts the <u>RCMS-646</u> mill site claim, which is located in Section(s) <u>29</u>, Township <u>18 SOUTH</u>, Range <u>16 EAST</u>, Gila & Salt River Meridian, Pima County, Arizona.
- 2. The type of corner and location monuments used are as follows: <u>2"X2"X5' WOOD POSTS</u>.
- 3. <u>The SOUTHEAST CORNER of the claim is located 1997 feet South and 316 feet West from the Southwest</u> <u>Corner of Section 21, T18S, R16E, Gila & Salt River Meridian, Pima County, Arizona</u>. The bearings of side lines are <u>NORTH</u> and <u>SOUTH</u> and the bearings of the end lines are <u>EAST</u> and <u>WEST</u>. Distances in feet between claim corners are 330 feet for end lines and 660 for side lines.

### LOCATION NOTICE FOR MILL SITE CLAIM

NOTICE IS HEREBY GIVEN that the RCMS-647 mill site claim

has been located by:

Rosemont Copper Company 5255 East Williams Circle Suite 1065 Tucson, Arizona 85711

BLM Date Stamp	HOENIX, ARIZONA	2019 OCT 17 A 11: 28	M AZ STATE OFFICE
----------------------	-----------------	----------------------	-------------------

N C

5

S

00

0

The general course of this claim is <u>NORTH TO SOUTH</u> and it is situated in the Rosemont Mining District in <u>Pima</u> County, Arizona. This claim is <u>660</u> feet in length and <u>330</u> feet in width, comprising approximately 5 acres. This claim is marked by five monuments, one at each corner and one at the location monument of each claim.

The location monument on which this notice is posted is situated within:

Section <u>29</u>, Township <u>18 SOUTH</u>, Range <u>16 EAST</u>, Gila & Salt River Meridian, Pima County, Arizona and this claim encompasses portions of the following quarter section(s): <u>THE SE 1/4 OF SECTION 29 & THE NE 1/4 OF SECTION</u> <u>29, T18S, R16E</u>, Gila & Salt River Meridian, Pima County, Arizona.

The location monument is set inside the <u>NORTHEAST</u> corner of the claim, approximately 1 foot <u>WEST</u> of the <u>EAST</u> line of the claim and 1 foot <u>SOUTH</u> of the <u>NORTH</u> line of the claim.

The locality of this claim with reference to some natural object or permanent monument and additional information (if any) concerning its locality are as follows:

The NORTHEAST CORNER of the claim is located 1997 feet South and 316 feet West from the Southwest Corner of Section 21, T18S, R16E, Gila & Salt River Meridian, Pima County, Arizona.

The undersigned, as agent for and on behalf of the locator, claims the ground as described above and as set forth on the attached claim map. This mill site claim is not intended to encroach on any private fee property or federal land that is not open for location. This mill site claim has been located for the purpose of appropriating nonmineral land (if any) that may lie within the boundaries of the underlying lode claim(s). This mill site claim is not intended as an abandonment of the underlying lode claim(s).

19 day of September DATED AND POSTED on the ground this

692 691 RCMS-699	0	2										i						/						
591 591 591 591 591 591 591 591 591 591	RCMS-698	RCMS-857						R	EFE	REN	ICE	MON					/							
RCMS-693 RCMS-692 RCMS-691	RCMS-690	RCMS-856						sw	COF	RSE	C 21	  , T1; 		N, OE R16E						RCMS-689	RCMS-688	RCMS-687	RCMS-686	RCMS-685
RCMS-676 RCMS-674 RCMS-672	RCMS-670	RCMS-668			EXISTING PATEN UNDARY	T - T						   		RCMS-654	RCMS-652	RCMS-650	RCMS-648	RCMS-646	RCMS-644	RCMS-642	RCMS-640	RCMS-638	RCMS-636	RCMS-635
RCMS-675 RCMS-673 RCMS-671	RCMS-669	RCMS-667	RCMS-666	RCMS-665	RCMS-664	RCMS-663	RCMS-662	RCMS-661	RCMS-660	RCMS-659	2 RCMS-658	CMS-657	RCMS-656	RCMS-655	RCMS-653	RCMS-651	RCMS-649	RCMS-647	RCMS-645	RCMS-643	RCMS-641	BCMS-639	ACMS-637	
RCMS-628 RCMS-626 RCMS-624	RCMS-622	RCMS-620	RCMS-618	RCMS-616	RCMS-614	RCMS-612	RCMS-610	RCMS-608	RCMS-606	RCMS-604	RCMS-602	RCMS-600 CRCMS-657	RCMS-598	RCMS-596	RCMS-594	RCMS-592	RCMS-590	RCMS-588	NPO B	RCMS-584	RDNB-562 RECMS-641	RCMS-580	N N7C	R
RCMS-629 RCMS-627 RCMS-625	RCMS-623	RCMS-621	RCMS-619	RCMS-617	RCMS-615	RCMS-560 RCMS-613	RCMS-611	RCMS-609	RCMS-607	RCMS-605	RCMS-603	RCMS-601	RCMS-599	RCMS-597	RCMS-595	RCMS-593	RCMS-591	RCMS-589	Was-ANAL	RCMS-585	Red-swigh	RCMS-581	TATEO	ENE)
RCMS-576 RCMS-574 RCMS-572	RCMS-570	RCMS-568	RCMS-566	RCMS-564	RCMS-562	RCMS-560	STRCMS-558	BARCMS-556	RCMS-554	RCMS-552	RCMS-550	RCMS-548	RCMS-546	RCMS-544	RCMS-542	RCMS-540	RCMS-538	RCMS-536	ROWS-PO	RCMS-532	Brie-syl		DEPCF	
RCMS-577 RCMS-575 RCMS-573	RCMS-571	RCMS-569	»RCMS-567	RCMS-565	RCMS-563	RCMS-56	RCMS-559	RCMS-557	RCMS-556	RCMS-553	RCMS-551	RCMS-549	RCMS-547	RCMS-545	RCMS-543	RCMS-541	RCMS-539	RCMS-537	"RCMS-535	&RCMS-533		,		
RCMS-528 RCMS-526 RCMS-524	RCMS-522	RCMS-520	RCMS-518	RCMS-516 BRRCMS-565	RCMS-514	RCMS-512	RCMS-510	RCMS-508	RCMS-506	RCMS-504	RCMS-502	RCMS-500 <sup>kl</sup>	RCMS-498	RCMS-496	RCMS-494	RCMS-492	RCMS-490	RCMS-488	RCMS-486	YPI			M DE	TAIL
S-527 S-525 S-523	S-521	S-519	S-517	S-515	S-513	S-511	S-509	. 6	EXISTING	G PATEN	т т	S-499	S-497	S-495	S-493	S-491	S-489	S-487	S-485		MORTH BECMS-# PIS	ST	1	

MILL SITE MAP

....

## SCALE 1" = 1320 ft.

- 1. The above map depicts the <u>RCMS-647</u> mill site claim, which is located in Section(s) <u>29</u>, Township <u>18 SOUTH</u>, Range <u>16 EAST</u>, Gila & Salt River Meridian, Pima County, Arizona.
- 2. The type of corner and location monuments used are as follows: <u>2"X2"X5' WOOD POSTS</u>.
- 3. <u>The NORTHEAST CORNER of the claim is located 1997 feet South and 316 feet West from the Southwest</u> <u>Corner of Section 21, T18S, R16E, Gila & Salt River Meridian, Pima County, Arizona</u>. The bearings of side lines are <u>NORTH</u> and <u>SOUTH</u> and the bearings of the end lines are <u>EAST</u> and <u>WEST</u>. Distances in feet between claim corners are 330 feet for end lines and 660 for side lines.

### LOCATION NOTICE FOR MILL SITE CLAIM

NOTICE IS HEREBY GIVEN that the RCMS-648 mill site claim

has been located by:

**Rosemont Copper Company** 5255 East Williams Circle Suite 1065 Tucson, Arizona 85711

BLM Date	PHOEN	1019 OCT	BLM AZ
Stamp	IIX, AF	-	STATE
	AIZON	A II:	OFFIC
	A	28	ΡΠ.

D TC

0

5-S

00 -

0

The general course of this claim is SOUTH TO NORTH and it is situated in the Rosemont Mining District in Pima County, Arizona. This claim is 660 feet in length and 330 feet in width, comprising approximately 5 acres. This claim is marked by five monuments, one at each corner and one at the location monument of each claim.

The location monument on which this notice is posted is situated within:

Section 29, Township 18 SOUTH, Range 16 EAST, Gila & Salt River Meridian, Pima County, Arizona and this claim encompasses portions of the following quarter section(s): THE NE 1/4 OF SECTION 29, T18S, R16E, Gila & Salt River Meridian, Pima County, Arizona.

The location monument is set inside the SOUTHWEST corner of the claim, approximately 1 foot EAST of the WEST line of the claim and 1 foot NORTH of the SOUTH line of the claim.

The locality of this claim with reference to some natural object or permanent monument and additional information (if any) concerning its locality are as follows:

The SOUTHWEST CORNER of the claim is located 1997 feet South and 976 feet West from the Southwest Corner of Section 21, T18S, R16E, Gila & Salt River Meridian, Pima County, Arizona.

The undersigned, as agent for and on behalf of the locator, claims the ground as described above and as set forth on the attached claim map. This mill site claim is not intended to encroach on any private fee property or federal land that is not open for location. This mill site claim has been located for the purpose of appropriating nonmineral land (if any) that may lie within the boundaries of the underlying lode claim(s). This mill site claim is not intended as an abandonment of the underlying lode claim(s).

DATED AND POSTED on the ground this \_\_\_\_\_ day of \_\_\_\_\_ September By:\_\_\_\_\_\_\_\_





	-	-	LL.	S.19/	S.20 S.29															S.20	S.21				
	RCMS-699	RCMS-698	RCMS-857	S.30	5.29				R	EFE	REN	ICE						/	/	S	S.28				
RCMS-693 RCMS-692	RCMS-691	RCMS-690	RCMS-856						sw	COF	RSE	C 21	  , T1; 		N, OE R16E						RCMS-689	RCMS-688	RCMS-687	RCMS-686	DONIO COL
RCMS-676 RCMS-674	RCMS-672	RCMS-670	RCMS-668			EXISTIN PATEN DUNDAR							   		RCMS-654	RCMS-652	RCMS-650	RCMS-648	RCMS-646	RCMS-644	RCMS-642	RCMS-640	RCMS-638	RCMS-636	TOPIO OF
RCMS-675 RCMS-673	RCMS-671	RCMS-669	RCMS-667	RCMS-666	RCMS-665	RCMS-664	RCMS-663	RCMS-662	RCMS-661	RCMS-660	RCMS-659	RCMS-658	CRCMS-657	RCMS-656	RCMS-655	RCMS-653	RCMS-651	RCMS-649	RCMS-647	RCMS-645	RCMS-643	RCMS-641	BCMS-639	RCMS-637	
RCMS-628 RCMS-626	RCMS-624	RCMS-622	RCMS-620	RCMS-618	RCMS-616	RCMS-614	RCMS-612	RCMS-610	RCMS-608	RCMS-606	RCMS-604	RCMS-602 RCMS-658	RCMS-600CRCMS-657	RCMS-598	RCMS-596	RCMS-594	RCMS-592	RCMS-590	RCMS-588	HOF	RCMS-584	Hould-Sa2 RCMS-641	RCWS-BP-	IN ATC	DI
RCMS-629 RCMS-627	RCMS-625	RCMS-623	RCMS-621	RCMS-619	RCMS-617	RCMS-615	RCMS-613	RCMS-611	RCMS-609	RCMS-607	RCMS-605	RCMS-603	RCMS-601	RCMS-599	RCMS-597	RCMS-595	RCMS-593	RCMS-591	RCMS-589		RCMS-585	RCMS Lead	TALL RCMS-501		NENCO
RCMS-576 RCMS-574	RCMS-572	RCMS-570	RCMS-568	RCMS-566	RCMS-564	RCMS-562	RCMS-560	SRCMS-558	BARCINS-556	RCMS-554	RCMS-552	RCMS-550	RCMS-548	RCMS-546	RCMS-544	RCMS-542	RCMS-540	RCMS-538	RCMS-536	Reveno Ziely - 50	RCMS-532	Bcks-sh	11/2	FICH A	
RCMS-577 RCMS-575	RCMS-573	RCMS-571	RCMS-569	BRCMS-567	RCMS-565	RCMS-563	RCMS-561	RCMS-559	RCMS-557	RCMS-556	RCMS-553	RCMS-551	RCMS-549	RCMS-547	RCMS-545	RCMS-543	RCMS-541	RCMS-539	RCMS-537	BRCMS-535	RCMS-533				
RCMS-528 RCMS-526	RCMS-524	RCMS-522	RCMS-520	RCMS-518	RCMS-516k	RCMS-514	RCMS-512	RCMS-510	RCMS-508	RCMS-506	RCMS-504	RCMS-502	RCMS-500 <sup>k</sup>	RCMS-498	RCMS-496	RCMS-494	RCMS-492	RCMS-490	RCMS-488	RCMS-486	ΓΥΡΙ			M DE	TA
S-527 S-525	S-523	S-521	S-519	S-517	S-515	S-513	S-511	S-509	E	XISTING	PATEN	п	S-499	S-497	S-495	S-493	S-491	S-489	S-487	S-485		660' H	ST	1	

MILL SITE MAP

## SCALE 1" = 1320 ft.

- 1. The above map depicts the <u>RCMS-648</u> mill site claim, which is located in Section(s) <u>29</u>, Township <u>18 SOUTH</u>, Range <u>16 EAST</u>, Gila & Salt River Meridian, Pima County, Arizona.
- 2. The type of corner and location monuments used are as follows: <u>2"X2"X5' WOOD POSTS</u>.
- 3. <u>The SOUTHWEST CORNER of the claim is located 1997 feet South and 976 feet West from the Southwest</u> <u>Corner of Section 21, T18S, R16E, Gila & Salt River Meridian, Pima County, Arizona</u>. The bearings of side lines are <u>NORTH</u> and <u>SOUTH</u> and the bearings of the end lines are <u>EAST</u> and <u>WEST</u>. Distances in feet between claim corners are 330 feet for end lines and 660 for side lines.

NOT TO SCALE

### LOCATION NOTICE FOR MILL SITE CLAIM

NOTICE IS HEREBY GIVEN that the RCMS-649 mill site claim

has been located by:

Rosemont Copper Company 5255 East Williams Circle Suite 1065 Tucson, Arizona 85711

BLM Date Stamp	PHOENIX, ARIZON	2019 OCT 17 A 11: 3	BLM AZ STATE OFFICI
	P	200	4 * *

TE

01

S

8

-----

The general course of this claim is <u>NORTH TO SOUTH</u> and it is situated in the Rosemont Mining District in <u>Pima</u> County, Arizona. This claim is <u>660</u> feet in length and <u>330</u> feet in width, comprising approximately 5 acres. This claim is marked by five monuments, one at each corner and one at the location monument of each claim.

The location monument on which this notice is posted is situated within:

Section <u>29</u>, Township <u>18 SOUTH</u>, Range <u>16 EAST</u>, Gila & Salt River Meridian, Pima County, Arizona and this claim encompasses portions of the following quarter section(s): <u>THE SE 1/4 OF SECTION 29 & THE NE 1/4 OF SECTION</u> <u>29, T18S, R16E</u>, Gila & Salt River Meridian, Pima County, Arizona.

The location monument is set inside the <u>NORTHWEST</u> corner of the claim, approximately 1 foot <u>EAST</u> of the <u>WEST</u> line of the claim and 1 foot <u>SOUTH</u> of the <u>NORTH</u> line of the claim.

The locality of this claim with reference to some natural object or permanent monument and additional information (if any) concerning its locality are as follows:

<u>The NORTHWEST CORNER of the claim is located 1997 feet South and 976 feet West from the Southwest Corner of</u> <u>Section 21, T18S, R16E</u>, Gila & Salt River Meridian, Pima County, Arizona.

The undersigned, as agent for and on behalf of the locator, claims the ground as described above and as set forth on the attached claim map. This mill site claim is not intended to encroach on any private fee property or federal land that is not open for location. This mill site claim has been located for the purpose of appropriating nonmineral land (if any) that may lie within the boundaries of the underlying lode claim(s). This mill site claim is not intended as an abandonment of the underlying lode claim(s).

19 day of September, 2019. DATED AND POSTED on the ground this

By: <u>June Trupper</u> AGENT: Darling Geomatics

	RCMS-699 RCMS-698	RCMS-857	- <u>S.19</u> S.30	\$.20 5.29														/	-5.20 -5.20	8.21 5.28				
	RCA RCA	RCA						R	EFE	REN	ICE	MON					/	/						
RCMS-693	RCMS-691 RCMS-690	RCMS-856						sw	COF	SE	C 21	  , T1: 		N, OE R16E						RCMS-689	RCMS-688	RCMS-687	RCMS-686	RCMS-685
RCMS-676 RCMS-674	RCMS-672 RCMS-670	RCMS-668			EXISTIN PATEN DUNDAR							   		RCMS-654	RCMS-652	RCMS-650	RCMS-648	RCMS-646	RCMS-644	RCMS-642	RCMS-640	RCMS-638	RCMS-636	RCMS-635
RCMS-675 RCMS-673	RCMS-671	RCMS-667	RCMS-666	RCMS-665	RCMS-664	RCMS-663	RCMS-662	RCMS-661	RCMS-660	RCMS-659	2 RCMS-658	SRCMS-657	RCMS-656	RCMS-655	RCMS-653	RCMS-651	RCMS-649	RCMS-647	RCMS-645	RCMS-643	RCMS-641	RCMS-639	RCMS-637	
RCMS-628 RCMS-626	RCMS-624 RCMS-622	RCMS-620	RCMS-618	RCMS-616	RCMS-614	RCMS-612	RCMS-610	RCMS-608	RCMS-606	RCMS-604	RCMS-602	RCMS-600CRCMS-657	RCMS-598	RCMS-596	RCMS-594	RCMS-592	RCMS-590	RCMS-588	PCW\$-586	RCMS-584	RGMS-582	RCMS-580	DIN	•
RCMS-629 RCMS-627	RCMS-625 RCMS-623	RCMS-621	RCMS-619	RCMS-617	RCMS-615	RCMS-613	RCMS-611	RCMS-609	RCMS-607	RCMS-605	RCMS-603	RCMS-601	RCMS-599	RCMS-597	RCMS-595	RCMS-593	RCMS-591	RCMS-589	HEAVIN HI	RCMS-585	Echs-1880	RCMS-581	ATSTAT	RFCFN
RCMS-576 RCMS-574	RCMS-570	RCMS-568	RCMS-566	RCMS-564	RCMS-562	RCMS-560 RCMS-613	STRCMS-558	PARCMS-556	RCMS-554	RCMS-552	RCMS-550	RCMS-548	RCMS-546	RCMS-544	RCMS-542	RCMS-540	RCMS-538	RCMS-536	Reverent.	RCMS-532	Epho-61		STATE OFFICE	B
RCMS-577 RCMS-575	RCMS-573 RCMS-571	RCMS-569	«RCMS-567	RCMS-516 88 RCMS-565	RCMS-503	RCMS-56	RCMS-559	RCMS-557	RCMS-556	RCMS-553	RCMS-551	RCMS-549	RCMS-547	RCMS-545	RCMS-543	RCMS-541	RCMS-539	RCMS-537	BRCMS-535	&RCMS-533	28		TT I	
RCMS-528 RCMS-526	RCMS-524 RCMS-522	RCMS-520	RCMS-518 MarkCMS-567	RCMS-5168	RCMS-514	RCMS-512	RCMS-510	RCMS-508	RCMS-506	RCMS-504	RCMS-502	RCMS-500	RCMS-498	RCMS-496	RCMS-494	RCMS-492	RCMS-490	RCMS-488		YPI			M DE	TAI
S-527 S-525 S-525	S-521	S-519	S-517	S-515	S-513	S-511	S-509	E	EXISTING	S PATEN	п	S-499	S-497	S-495	S-493	S-491	S-489	S-487	S-485		660' BECMS-# 20	ST	1	

MILL SITE MAP

.....

# SCALE 1" = 1320 ft.

- 1. The above map depicts the <u>RCMS-649</u> mill site claim, which is located in Section(s) <u>29</u>, Township <u>18 SOUTH</u>, Range <u>16 EAST</u>, Gila & Salt River Meridian, Pima County, Arizona.
- 2. The type of corner and location monuments used are as follows: <u>2"X2"X5' WOOD POSTS</u>.
- 3. <u>The NORTHWEST CORNER of the claim is located 1997 feet South and 976 feet West from the Southwest</u> <u>Corner of Section 21, T18S, R16E, Gila & Salt River Meridian, Pima County, Arizona</u>. The bearings of side lines are <u>NORTH</u> and <u>SOUTH</u> and the bearings of the end lines are <u>EAST</u> and <u>WEST</u>. Distances in feet between claim corners are 330 feet for end lines and 660 for side lines.

### LOCATION NOTICE FOR MILL SITE CLAIM

NOTICE IS HEREBY GIVEN that the RCMS-650 mill site claim

has been located by:

Rosemont Copper Company 5255 East Williams Circle Suite 1065 Tucson, Arizona 85711

Stamp X - STATE	BLM Date	PHOE	2019 001	BLWAZ
		NX,	_	SIE
		NOZ		큉
ION III FIO		P	28	LL3

D

N C

5

S

8

42

The general course of this claim is <u>SOUTH TO NORTH</u> and it is situated in the Rosemont Mining District in <u>Pima</u> County, Arizona. This claim is <u>660</u> feet in length and <u>330</u> feet in width, comprising approximately 5 acres. This claim is marked by five monuments, one at each corner and one at the location monument of each claim.

The location monument on which this notice is posted is situated within:

Section <u>29</u>, Township <u>18 SOUTH</u>, Range <u>16 EAST</u>, Gila & Salt River Meridian, Pima County, Arizona and this claim encompasses portions of the following quarter section(s): <u>THE NE 1/4 OF SECTION 29</u>, <u>T18S</u>, <u>R16E</u>, Gila & Salt River Meridian, Pima County, Arizona.

The location monument is set inside the <u>SOUTHEAST</u> corner of the claim, approximately 1 foot <u>WEST</u> of the <u>EAST</u> line of the claim and 1 foot <u>NORTH</u> of the <u>SOUTH</u> line of the claim.

The locality of this claim with reference to some natural object or permanent monument and additional information (if any) concerning its locality are as follows:

The SOUTHEAST CORNER of the claim is located 1997 feet South and 976 feet West from the Southwest Corner of Section 21, T18S, R16E, Gila & Salt River Meridian, Pima County, Arizona.

The undersigned, as agent for and on behalf of the locator, claims the ground as described above and as set forth on the attached claim map. This mill site claim is not intended to encroach on any private fee property or federal land that is not open for location. This mill site claim has been located for the purpose of appropriating nonmineral land (if any) that may lie within the boundaries of the underlying lode claim(s). This mill site claim is not intended as an abandonment of the underlying lode claim(s).

DATED AND POSTED on the ground this

day of <u>September</u>, 2019. By: <u>bar Taille</u>

		6	8	2 E	- <u>S. 19</u> S. 30	S.20 S.29																S.21 S.28	e (x)			
		RCMS-699	RCMS-698	RCMS-857						R	EFE	REN	ICE						/	/	/					
RCMS-693	RCMS-692	RCMS-691	RCMS-690	RCMS-856						sw	COF	RSE	C 2	 1 , T1: 		N, OE R16E						RCMS-689	RCMS-688	RCMS-687	RCMS-686	RCMS-685
RCMS-676	RCMS-674	RCMS-672	RCMS-670	RCMS-668			EXISTIN PATEN DUNDAR	π -						   		RCMS-654	RCMS-652	RCMS-650	RCMS-648	RCMS-646	RCMS-644	RCMS-642	RCMS-640	RCMS-638	RCMS-636	RCMS-635
RCMS-675	RCMS-673	RCMS-671	RCMS-669	RCMS-667	RCMS-666	RCMS-665	RCMS-664	RCMS-663	RCMS-662	RCMS-661	RCMS-660	RCMS-659	2 RCMS-658	CRCMS-657	RCMS-656	RCMS-655	RCMS-653	RCMS-651	RCMS-649	RCMS-647	kdws-645	RCMS-643	RCMS-641	RCMS-639	RCMS-637	2
RCMS-628	RCMS-626	RCMS-624	RCMS-622	RCMS-620	RCMS-618	RCMS-616	RCMS-614	RCMS-612	RCMS-610	RCMS-608	RCMS-606	RCMS-604	RCMS-602	RCMS-600CRCMS-657	RCMS-598	RCMS-596	RCMS-594	RCMS-592	RCMS-590	RCMS-588	<b>WHYPE</b>	RCMS-584	RC125-231 1 RONG-582 4 CN 3932 3 4 6 MS-641	RCMS-580	1721	PFCF
RCMS-629	RCMS-627	RCMS-625	RCMS-623	RCMS-621	RCMS-619	RCMS-617	RCMS-615	RCMS-613	RCMS-611	RCMS-609	RCMS-607	RCMS-605	RCMS-603 RCMS-602	RCMS-601	RCMS-599	RCMS-597	RCMS-595	RCMS-593	RCMS-591	RCMS-589	Powsey?	RCMS-586	RCN5-584	RCMS-581	TEOF	No.
RCMS-576	RCMS-574	RCMS-572	RCMS-570	RCMS-568	RCMS-566	RCMS-564	RCMS-562	RCMS-560	TRCMS-558	BRCMS-556	RCMS-554	RCMS-552	RCMS-550	RCMS-548	RCMS-546	RCMS-544	RCMS-542	RCMS-540	RCMS-538	RCMS-536	RCMS-R34	RCMS-532	RCINE 231		R	6
RCMS-577	RCMS-575	RCMS-573	RCMS-571	RCMS-569	»RCMS-567	&RCMS-565	RCMS-563	RCMS-56	RCMS-559	RCMS-557	RCMS-556	RCMS-553	RCMS-551	RCMS-549	RCMS-547	RCMS-545	RCMS-543	RCMS-541	RCMS-539	RCMS-537	RCMS-535	RCMS-533				
RCMS-528	RCMS-526	RCMS-524	RCMS-522	RCMS-520	RCMS-518 MRCMS-567	RCMS-516 82 RCMS-565	RCMS-514	RCMS-512	RCMS-510	RCMS-508	RCMS-506	RCMS-504	RCMS-502	RCMS-500	RCMS-498	RCMS-496	RCMS-494	RCMS-492	RCMS-490	RCMS-488	RCMS-486	TYPI	LM-		M DE	TAIL
S-527	S-525	S-523	S-521	S-519	S-517	S-515	S-513	S-511	S-509	· E	EXISTIN	G PATEN	л	S-499	S-497	S-495	S-493	S-491	S-489	S-487	S-485		EA	ST	1	
																					7	N	T T OR TH NORTH	ST 0'		

MILL SITE MAP

. ....

. . ....

# SCALE 1" = 1320 ft.

- 1. The above map depicts the <u>RCMS-650</u> mill site claim, which is located in Section(s) <u>29</u>, Township <u>18 SOUTH</u>, Range <u>16 EAST</u>, Gila & Salt River Meridian, Pima County, Arizona.
- 2. The type of corner and location monuments used are as follows: <u>2"X2"X5' WOOD POSTS</u>.
- 3. <u>The SOUTHEAST CORNER of the claim is located 1997 feet South and 976 feet West from the Southwest</u> <u>Corner of Section 21, T18S, R16E, Gila & Salt River Meridian, Pima County, Arizona</u>. The bearings of side lines are <u>NORTH</u> and <u>SOUTH</u> and the bearings of the end lines are <u>EAST</u> and <u>WEST</u>. Distances in feet between claim corners are 330 feet for end lines and 660 for side lines.

### LOCATION NOTICE FOR MILL SITE CLAIM

NOTICE IS HEREBY GIVEN that the RCMS-651 mill site claim

has been located by:

Rosemont Copper Company 5255 East Williams Circle Suite 1065 Tucson, Arizona 85711

	ţ	-0	2019	四
BLM		5	\$	
Date		Ē	001	NB
Stamp		WX,	-+	SR
		N	_	<b>H</b> A
		R	Þ	90
		0		尝
		S	11:28	m

The general course of this claim is <u>NORTH TO SOUTH</u> and it is situated in the Rosemont Mining District in <u>Pima</u> County, Arizona. This claim is <u>660</u> feet in length and <u>330</u> feet in width, comprising approximately 5 acres. This claim is marked by five monuments, one at each corner and one at the location monument of each claim.

The location monument on which this notice is posted is situated within:

Section <u>29</u>, Township <u>18 SOUTH</u>, Range <u>16 EAST</u>, Gila & Salt River Meridian, Pima County, Arizona and this claim encompasses portions of the following quarter section(s): <u>THE SE 1/4 OF SECTION 29 & THE NE 1/4 OF SECTION</u> <u>29, T18S, R16E</u>, Gila & Salt River Meridian, Pima County, Arizona.

The location monument is set inside the <u>NORTHEAST</u> corner of the claim, approximately 1 foot <u>WEST</u> of the <u>EAST</u> line of the claim and 1 foot <u>SOUTH</u> of the <u>NORTH</u> line of the claim.

The locality of this claim with reference to some natural object or permanent monument and additional information (if any) concerning its locality are as follows:

The NORTHEAST CORNER of the claim is located 1997 feet South and 976 feet West from the Southwest Corner of Section 21, T18S, R16E, Gila & Salt River Meridian, Pima County, Arizona.

The undersigned, as agent for and on behalf of the locator, claims the ground as described above and as set forth on the attached claim map. This mill site claim is not intended to encroach on any private fee property or federal land that is not open for location. This mill site claim has been located for the purpose of appropriating nonmineral land (if any) that may lie within the boundaries of the underlying lode claim(s). This mill site claim is not intended as an abandonment of the underlying lode claim(s).

19 day of September, 2019. DATED AND POSTED on the ground this

GENT: Darling Geomatics

																			1	Aill S	ые	(X)	Pia	cer	
L	Ľ.	ш.	L.	S.19/	S.20 S.29									-	_					S.20	5.21	(//)	- 104		()
	RCMS-699	RCMS-698	RCMS-857	<u>5.30</u>	P829				R	EFE	REN	ICE	MON					/	/	S 20	S.28				
RCMS-693 RCMS-692	RCMS-691	RCMS-690	RCMS-856						sw	COF	R SE	C 21	  , T18 		1, OE R16E						RCMS-689	RCMS-688	RCMS-687	RCMS-686	RCMS-685
RCMS-676 RCMS-674	RCMS-672	RCMS-670	RCMS-668			EXISTING PATEN DUNDAR	T						   		RCMS-654	RCMS-652	RCMS-650	RCMS-648	RCMS-646	RCMS-644	RCMS-642	RCMS-640	RCMS-638	RCMS-636	RCMS-635
RCMS-675 RCMS-673	RCMS-671	RCMS-669	RCMS-667	RCMS-666	RCMS-665	RCMS-664	RCMS-663	RCMS-662	RCMS-661	RCMS-660	RCMS-659	2 RCMS-658	CRCMS-657	RCMS-656	RCMS-655	RCMS-653	RCMS-651	RCMS-649	RCMS-647	RCMS-645	RCMS-643	RCMS-641	RCMS-639	RCMS-637	
RCMS-628 RCMS-626	RCMS-624	RCMS-622	RCMS-620	RCMS-618	RCMS-616	RCMS-614	RCMS-612	RCMS-610	RCMS-608	RCMS-606	RCMS-604	RCMS-602	RCMS-600CRCMS-657	RCMS-598	RCMS-596	RCMS-594	RCMS-592	RCMS-590	RCMS-588	PC/14-586	RCMS-584	RGMSE582	RCMS-580	PIN	
RCMS-629 RCMS-627	RCMS-625	RCMS-623	RCMS-621	RCMS-619	RCMS-617	RCMS-615	RCMS-613	RCMS-611	RCMS-609	RCMS-607	RCMS-605	RCMS-603	RCMS-601	RCMS-599	RCMS-597	RCMS-595	RCMS-593	RCMS-591	RCMS-589	Feld And	RCMS-585	RCMS-180 RGMB 582	RCMS-581	N7 STN	RECEN
RCMS-576 RCMS-574	RCMS-572	RCMS-570	RCMS-568	RCMS-566	RCMS-564	RCMS-562	RCMS-560 RCMS-613	SRCMS-558	PARCMS-556	RCMS-554	RCMS-552	RCMS-550	RCMS-548	RCMS-546	RCMS-544	RCMS-542	RCMS-540	RCMS-538	RCMS-536	APPROV A	RCMIS-532	Remster	1	TOPFIOF INTE	3
RCMS-577 RCMS-575	RCMS-573	RCMS-571	RCMS-569	»RCMS-567	RCMS-565	RCMS-563	RCMS-56	RCMS-559	RCMS-557	RCMS-556	RCMS-553	RCMS-551	RCMS-549	RCMS-547	RCMS-545	RCMS-543	RCMS-541	RCMS-539	RCMS-537	RCMS-535	RCMS-533	28		11	
RCMS-528 RCMS-526	RCMS-524	RCMS-522	RCMS-520	RCMS-518 MRCMS-567	RCMS-516k	RCMS-514	RCMS-512	RCMS-510	RCMS-508	RCMS-506	RCMS-504	RCMS-502	RCMS-500 <sup>k</sup>	RCMS-498	RCMS-496	RCMS-494	RCMS-492	RCMS-490	RCMS-488	S-485 RCMS-486 MRCMS-535	YPI			M DE	
S-527 S-525	S-523	S-521	S-519	S-517	S-515	S-513	S-511	S-509	E	EXISTING	PATEN	т т	S-499	S-497	S-495	S-493	S-491	S-489	S-487	-485		RCMS-# 20	ST		

MILL SITE MAP

with ...

# SCALE 1" = 1320 ft.

- 1. The above map depicts the <u>RCMS-651</u> mill site claim, which is located in Section(s) <u>29</u>, Township <u>18 SOUTH</u>, Range <u>16 EAST</u>, Gila & Salt River Meridian, Pima County, Arizona.
- 2. The type of corner and location monuments used are as follows: <u>2"X2"X5' WOOD POSTS</u>.
- 3. <u>The NORTHEAST CORNER of the claim is located 1997 feet South and 976 feet West from the Southwest</u> <u>Corner of Section 21, T18S, R16E, Gila & Salt River Meridian, Pima County, Arizona</u>. The bearings of side lines are <u>NORTH</u> and <u>SOUTH</u> and the bearings of the end lines are <u>EAST</u> and <u>WEST</u>. Distances in feet between claim corners are 330 feet for end lines and 660 for side lines.

### LOCATION NOTICE FOR MILL SITE CLAIM

NOTICE IS HEREBY GIVEN that the RCMS-652 mill site claim

has been located by:

Rosemont Copper Company 5255 East Williams Circle Suite 1065 Tucson, Arizona 85711

BLM	무	2019	巴
Date	Õ	30 6	T
Stamp	E	5	い田
	,×	_	<b>予</b> 昭
	AP	*	司函
	2	P	30
	S	•••	3
	3	200	117

C

5

The general course of this claim is <u>SOUTH TO NORTH</u> and it is situated in the Rosemont Mining District in <u>Pima</u> County, Arizona. This claim is <u>660</u> feet in length and <u>330</u> feet in width, comprising approximately 5 acres. This claim is marked by five monuments, one at each corner and one at the location monument of each claim.

The location monument on which this notice is posted is situated within:

Section <u>29</u>, Township <u>18 SOUTH</u>, Range <u>16 EAST</u>, Gila & Salt River Meridian, Pima County, Arizona and this claim encompasses portions of the following quarter section(s): <u>THE NE 1/4 OF SECTION 29, T18S, R16E</u>, Gila & Salt River Meridian, Pima County, Arizona.

The location monument is set inside the <u>SOUTHWEST</u> corner of the claim, approximately 1 foot <u>EAST</u> of the <u>WEST</u> line of the claim and 1 foot <u>NORTH</u> of the <u>SOUTH</u> line of the claim.

The locality of this claim with reference to some natural object or permanent monument and additional information (if any) concerning its locality are as follows:

The SOUTHWEST CORNER of the claim is located 1997 feet South and 1636 feet West from the Southwest Corner of Section 21, T18S, R16E, Gila & Salt River Meridian, Pima County, Arizona.

The undersigned, as agent for and on behalf of the locator, claims the ground as described above and as set forth on the attached claim map. This mill site claim is not intended to encroach on any private fee property or federal land that is not open for location. This mill site claim has been located for the purpose of appropriating nonmineral land (if any) that may lie within the boundaries of the underlying lode claim(s). This mill site claim is not intended as an abandonment of the underlying lode claim(s).

19 day of <u>September</u>, 2019. DATED AND POSTED on the ground this

NT: Darling Geomatics

1.

	6699 F	698 F	857 F	- <u>\$.19</u> 5.30	\$.20 \$ 29																<u>S.21</u> S.28	<u> </u>			
	RCMS-699	RCMS-698	RCMS-857						R	EFE	REN	ICE						/	/						
RCMS-693 RCMS-692	RCMS-691	RCMS-690	RCMS-856						sw	COF	RSE	C 21	  , T1		N, OE R16E						RCMS-689	RCMS-688	RCMS-687	RCMS-686	RCMS-685
RCMS-676 RCMS-674	RCMS-672	RCMS-670	RCMS-668		!	EXISTING PATEN DUNDAR	ТП						   		RCMS-654	RCMS-652	RCMS-650	RCMS-648	RCMS-646	RCMS-644	RCMS-642	RCMS-640	RCMS-638	RCMS-636	RCMS-635
RCMS-675 RCMS-673	RCMS-671	RCMS-669	RCMS-667	RCMS-666	RCMS-665	RCMS-664	RCMS-663	RCMS-662	RCMS-661	RCMS-660	RCMS-659	RCMS-658	CRCMS-657	RCMS-656	RCMS-655	RCMS-653	RCMS-651	RCMS-649	RCMS-647	Ledms-645	RCMS-643	Hows-641	BCMS-639	ROMS-637	
RCMS-628 RCMS-626	RCMS-624	RCMS-622	RCMS-620	RCMS-618	RCMS-616	RCMS-614	RCMS-612	RCMS-610	RCMS-608	RCMS-606	RCMS-604	RCMS-602	RCMS-600CRCMS-657	RCMS-598	RCMS-596	RCMS-594	RCMS-592	RCMS-590	RCMS-588	<b>OENX</b>	RCMS-584	kclusters Hins-641	RCMS-580	11701	DEC
RCMS-629 RCMS-627	RCMS-625	RCMS-623	RCMS-621	RCMS-619	RCMS-617	RCMS-615	RCMS-613	RCMS-611	RCMS-609	RCMS-607	RCMS-605	RCMS-603	RCMS-601	RCMS-599	RCMS-597	RCMS-595	RCMS-593	RCMS-591	RCMS-589	AHA	RCMS-585	ROBS-531 ROVS-586	RCMS-581	ATE DE	
RCMS-576 RCMS-574	RCMS-572	RCMS-570	RCMS-568	RCMS-566	RCMS-564	RCMS-562	RCMS-560	TRCMS-558	ARCMS-556	RCMS-554	RCMS-552	RCMS-550	RCMS-548	RCMS-546	RCMS-544	RCMS-542	RCMS-540	RCMS-538	RCMS-536	ROWS APPORTUGE	RCMS-532	ROBS/531	NOC.	DELICE	
RCMS-577 RCMS-575	RCMS-573	RCMS-571	RCMS-569	"RCMS-567	RCMS-565	RCMS-563	RCMS-56	RCMS-559	RCMS-557	RCMS-556	RCMS-553	RCMS-551	RCMS-549	RCMS-547	RCMS-545	RCMS-543	RCMS-541	RCMS-539	RCMS-537	BRCMS-535	RCMS-533		-		
RCMS-528 RCMS-526	RCMS-524	RCMS-522	RCMS-520	RCMS-518 MoRCMS-567	RCMS-516 88 RCMS-565	RCMS-514	RCMS-512	RCMS-510	RCMS-508	RCMS-506	RCMS-504	RCMS-502	RCMS-500	RCMS-498	RCMS-496	RCMS-494	RCMS-492	RCMS-490	RCMS-488		TYPI			M DE	TAIL
S-527 S-525	S-523	S-521	S-519	S-517	S-515	S-513	S-511	S-509	E	EXISTIN	G PATEN	п	S-499	S-497	S-495	S-493	S-491	S-489	S-487	S-485		660' B	ST	1	

MILL SITE MAP

Lational and

- The above map depicts the RCMS-652 mill site claim, which is located in Section(s) 29, Township 18 SOUTH,
- Range 16 EAST, Gila & Salt River Meridian, Pima County, Arizona.
- 2. The type of corner and location monuments used are as follows: <u>2"X2"X5' WOOD POSTS</u>.
- 3. <u>The SOUTHWEST CORNER of the claim is located 1997 feet South and 1636 feet West from the Southwest</u> <u>Corner of Section 21, T18S, R16E, Gila & Salt River Meridian, Pima County, Arizona</u>. The bearings of side lines are <u>NORTH</u> and <u>SOUTH</u> and the bearings of the end lines are <u>EAST</u> and <u>WEST</u>. Distances in feet between claim corners are 330 feet for end lines and 660 for side lines.

#### LOCATION NOTICE FOR MILL SITE CLAIM

NOTICE IS HEREBY GIVEN that the RCMS-653 mill site claim

has been located by:

Rosemont Copper Company 5255 East Williams Circle Suite 1065 Tucson, Arizona 85711

DIM	목	1019	BEN
BLM	R	8	NB
Date			SB
Stamp	2~	_	E
	AP	~	四回
	Z	P	9
	9		3
	7	N	177
	247, °	00	

A

CH

The general course of this claim is <u>NORTH TO SOUTH</u> and it is situated in the Rosemont Mining District in <u>Pima</u> County, Arizona. This claim is <u>660</u> feet in length and <u>330</u> feet in width, comprising approximately 5 acres. This claim is marked by five monuments, one at each corner and one at the location monument of each claim.

The location monument on which this notice is posted is situated within:

Section <u>29</u>, Township <u>18 SOUTH</u>, Range <u>16 EAST</u>, Gila & Salt River Meridian, Pima County, Arizona and this claim encompasses portions of the following quarter section(s): <u>THE SE 1/4 OF SECTION 29 & THE NE 1/4 OF SECTION</u> <u>29, T18S, R16E</u>, Gila & Salt River Meridian, Pima County, Arizona.

The location monument is set inside the <u>NORTHWEST</u> corner of the claim, approximately 1 foot <u>EAST</u> of the <u>WEST</u> line of the claim and 1 foot <u>SOUTH</u> of the <u>NORTH</u> line of the claim.

The locality of this claim with reference to some natural object or permanent monument and additional information (if any) concerning its locality are as follows:

The NORTHWEST CORNER of the claim is located 1997 feet South and 1636 feet West from the Southwest Corner of Section 21, T18S, R16E, Gila & Salt River Meridian, Pima County, Arizona.

The undersigned, as agent for and on behalf of the locator, claims the ground as described above and as set forth on the attached claim map. This mill site claim is not intended to encroach on any private fee property or federal land that is not open for location. This mill site claim has been located for the purpose of appropriating nonmineral land (if any) that may lie within the boundaries of the underlying lode claim(s). This mill site claim is not intended as an abandonment of the underlying lode claim(s).

DATED AND POSTED on the ground this \_\_\_\_\_ day of \_\_\_\_\_\_ day of \_\_\_\_\_\_\_, 2019.

Darling Geomatica





Mill Site (x) Placer ()

When Filed Return To: Rosemont Copper Company 5255 East Williams Circle Suite 1065 Tucson, Arizona 85711

					70 3																C 20				
	RCMS-699	RCMS-698	RCMS-857	S.30	<u>8.20</u> 5.29				R	EFE	REN	ICE						/	/		1				
RCMS-693 RCMS-692	RCMS-691	RCMS-690	RCMS-856						sw	COF	RSE	C 21	  , T1  	ON BS, F	N, OE R16E						RCMS-689	RCMS-688	RCMS-687	RCMS-686	RCMS-685
RCMS-676 RCMS-674	RCMS-672	RCMS-670	RCMS-668		1	EXISTIN PATEN DUNDAR	T								RCMS-654	RCMS-652	RCMS-650	RCMS-648	RCMS-646	RCMS-644	RCMS-642	RCMS-640	RCMS-638	RCMS-636	RCMS-635
RCMS-675	RCMS-671	RCMS-669	RCMS-667	RCMS-666	RCMS-665	RCMS-664	RCMS-663	RCMS-662	RCMS-661	RCMS-660	RCMS-659	RCMS-658	CRCMS-657	RCMS-656	RCMS-655	RCMS-653	RCMS-651	RCMS-649	RCMS-647	RCMS-645	RCMS-643	RCMS-641	RCMS-639	TH WTRCMS-637	
RCMS-628 RCMS-626	RCMS-624	RCMS-622	RCMS-620	RCMS-618	RCMS-616	RCMS-614	RCMS-612	RCMS-610	RCMS-608	RCMS-606	RCMS-604	RCMS-602 RCMS-658	RCMS-600CRCMS-657	RCMS-598	RCMS-596	RCMS-594	RCMS-592	RCMS-590	RCMS-588	RCMS-586	Natural Natural	RCMS-582	RCMS-580		
RCMS-629 RCMS-627	RCMS-625	RCMS-623	RCMS-621	RCMS-619	RCMS-617	RCMS-615	RCMS-613	RCMS-611	RCMS-609	RCMS-607	RCMS-605	RCMS-603	RCMS-601	RCMS-599	RCMS-597	RCMS-595	RCMS-593	RCMS-591	RCMS-589			RCMS-583	RCMS-581	SIAIE UNTICE	
RCMS-576 RCMS-574	RCMS-572	RCMS-570	RCMS-568	RCMS-566	RCMS-564	RCMS-562	RCMS-560 RCMS-613	EXCMS-558	PARCMS-556	RCMS-554	RCMS-552	RCMS-550	RCMS-548	RCMS-546	RCMS-544	RCMS-542	RCMS-540	RCMS-538	RCMS-536	RCMS-534	RUNAL AL ROVS-546	RCMS-531	11:00	HCF	rrior
RCMS-577 RCMS-575	RCMS-573	RCMS-571	RCMS-569	"RCMS-567	RCMS-565	RCMS-563	RCMS-56	RCMS-559	RCMS-557	RCMS-556	RCMS-553	RCMS-551	RCMS-549	RCMS-547	RCMS-545	RCMS-543	RCMS-541	RCMS-539	RCMS-537	»RCMS-535	RCMS-533		-1		
RCMS-528 RCMS-526	RCMS-524	RCMS-522	RCMS-520	RCMS-518 MarkCMS-567	RCMS-516 BRRCMS-565	RCMS-514	RCMS-512	RCMS-510	RCMS-508	RCMS-506	RCMS-504	RCMS-502	RCMS-500 <sup>kl</sup>	RCMS-498	RCMS-496	RCMS-494	RCMS-492	RCMS-490	RCMS-488		TYPI			M DE	TA
S-527 S-525	S-523	S-521	S-519	S-517	S-515	S-513	S-511	S-509	E	EXISTING	G PATEN	π	S-499	S-497	S-495	S-493	S-491	S-489	S-487	S-485		660' # P	ST	1	

MILL SITE MAP

SCALE 1" = 1320 ft.

- 1. The above map depicts the <u>RCMS-653</u> mill site claim, which is located in Section(s) <u>29</u>, Township <u>18 SOUTH</u>, Range <u>16 EAST</u>, Gila & Salt River Meridian, Pima County, Arizona.
- 2. The type of corner and location monuments used are as follows: <u>2"X2"X5' WOOD POSTS</u>.
- 3. <u>The NORTHWEST CORNER of the claim is located 1997 feet South and 1636 feet West from the Southwest</u> <u>Corner of Section 21, T18S, R16E, Gila & Salt River Meridian, Pima County, Arizona</u>. The bearings of side lines are <u>NORTH</u> and <u>SOUTH</u> and the bearings of the end lines are <u>EAST</u> and <u>WEST</u>. Distances in feet between claim corners are 330 feet for end lines and 660 for side lines.

AMC457845

#### LOCATION NOTICE FOR MILL SITE CLAIM

NOTICE IS HEREBY GIVEN that the RCMS-654 mill site claim

has been located by:

Rosemont Copper Company 5255 East Williams Circle Suite 1065 Tucson, Arizona 85711

BLM Date Stamp	PHOENIX	2019 OCT 1	BLM AZ ST
**************************************	, ARIZONA	7 A 11: 29	ATE OFFICE

The general course of this claim is <u>SOUTH TO NORTH</u> and it is situated in the Rosemont Mining District in <u>Pima</u> County, Arizona. This claim is <u>660</u> feet in length and <u>330</u> feet in width, comprising approximately 5 acres. This claim is marked by five monuments, one at each corner and one at the location monument of each claim.

The location monument on which this notice is posted is situated within:

Section <u>29</u>, Township <u>18 SOUTH</u>, Range <u>16 EAST</u>, Gila & Salt River Meridian, Pima County, Arizona and this claim encompasses portions of the following quarter section(s): <u>THE NE 1/4 OF SECTION 29, T18S, R16E</u>, Gila & Salt River Meridian, Pima County, Arizona.

The location monument is set inside the <u>SOUTHEAST</u> corner of the claim, approximately 1 foot <u>WEST</u> of the <u>EAST</u> line of the claim and 1 foot <u>NORTH</u> of the <u>SOUTH</u> line of the claim.

The locality of this claim with reference to some natural object or permanent monument and additional information (if any) concerning its locality are as follows:

The SOUTHEAST CORNER of the claim is located 1997 feet South and 1636 feet West from the Southwest Corner of Section 21, T18S, R16E, Gila & Salt River Meridian, Pima County, Arizona.

The undersigned, as agent for and on behalf of the locator, claims the ground as described above and as set forth off the attached claim map. This mill site claim is not intended to encroach on any private fee property or federal land that is not open for location. This mill site claim has been located for the purpose of appropriating nonmineral land (if any) that may lie within the boundaries of the underlying lode claim(s). This mill site claim is not intended as an abandonment of the underlying lode claim(s).

DATED AND POSTED on the ground this \_\_\_\_\_ day of \_\_\_\_\_

		ш	-		S.19	\$.20						1							-		· S.20	S.21			cer	
		RCMS-699	RCMS-698	RCMS-857	- S.30	\$ 20 \$ 29				R	EFE	REN	ICE					1	/	/	5	S.28				
RCMS-693	RCMS-692	RCMS-691	RCMS-690	RCMS-856						sw	COF	RSE	C 21	  , T18 		N, OE R16E		<u> </u>				RCMS-689	RCMS-688	RCMS-687	RCMS-686	RCMS-685
RCMS-676	RCMS-674	RCMS-672	RCMS-670	RCMS-668			EXISTING PATEN UNDAR	T								RCMS-654	RCMS-652	RCMS-650	RCMS-648	RCMS-646	RCMS-644	RCMS-642	RCMS-640	RCMS-638	RCMS-636	RCMS-635
RCMS-675	RCMS-673	RCMS-671	RCMS-669	RCMS-667	RCMS-666	RCMS-665	RCMS-664	RCMS-663	RCMS-662	RCMS-661	RCMS-660	RCMS-659	RCMS-658	CRCMS-657	RCMS-656	RCMS-655	RCMS-653	RCMS-651	RCMS-649	RCMS-647	<b>JONdess</b>	RCMS-643	2 RCMS-641	PEWPRP	RCMS-637	1
RCMS-628	RCMS-626	RCMS-624	RCMS-622	RCMS-620	RCMS-618	RCMS-616	RCMS-614	RCMS-612	RCMS-610	RCMS-608	RCMS-606	RCMS-604	RCMS-602 R	RCMS-600CRCMS-657	RCMS-598	RCMS-596	RCMS-594	RCMS-592	RCMS-590	RCMS-588	AcwXIMEOHdes	RCMS-584	RCMS-582	Tewa-Part	ACCENT	ייירוור
RCMS-629	RCMS-627	RCMS-625	RCMS-623	RCMS-621	RCMS-619	RCMS-617	RCMS-615	RCMS-613	RCMS-611	RCMS-609	RCMS-607	RCMS-605	RCMS-603	RCMS-601	RCMS-599	RCMS-597	RCMS-595	RCMS-593	RCMS-591	RCMS-589	RCMS-534 PMO 24H	RCMS-585	RCMS-580	PGP-SM27		2
RCMS-576	RCMS-574	RCMS-572	RCMS-570	RCMS-568	RCMS-566	RCMS-564	RCMS-562	RCMS-560 RCMS-613	SRCMS-558	PARCMS-556	RCMS-554	RCMS-552	RCMS-55d	RCMS-548	RCMS-546	RCMS-544	RCMS-542	RCMS-540	RCMS-538	RCMS-536	RCMS-534	RCMS-532	RCMS-537 RCMS-568		1. 1. 1. 1. 1. 1. 1. 1. 1. 1. 1. 1. 1. 1	
RCMS-577	RCMS-575	RCMS-573	RCMS-571	RCMS-569	RCMS-567	BRCMS-565	RCMS-503	RCMS-561	RCMS-559	RCMS-557	RCMS-556	RCMS-553	RCMS-551	RCMS-549	RCMS-547	RCMS-545	RCMS-543	RCMS-541	RCMS-539	RCMS-537	RCMS-535	RCMS-533				
RCMS-528	RCMS-526	RCMS-524	RCMS-522	RCMS-520	RCMS-518 MoRCMS-567	RCMS-516k	RCMS-514	RCMS-512	RCMS-510	RCMS-508	RCMS-506	RCMS-504	RCMS-502	RCMS-500 <sup>k</sup>	RCMS-498	RCMS-496	RCMS-494	RCMS-492	RCMS-490	RCMS-488	RCMS-4	<b>TYPI</b>			M DE ⊢ 1'	TA
S-527	S-525	S-523	S-521	S-519	S-517	S-515	S-513	S-511	S-509	E	EXISTING	G PATEN	π	S-499	S-497	S-495	S-493	S-491	S-489	S-487	S-485		660' # 20	ST	1	

MILL SITE MAP

## SCALE 1" = 1320 ft.

A

Cu

5

100

NOT TO SCALE

- 1. The above map depicts the <u>RCMS-654</u> mill site claim, which is located in Section(s) <u>29</u>, Township <u>18 SOUTH</u>, Range <u>16 EAST</u>, Gila & Salt River Meridian, Pima County, Arizona.
- 2. The type of corner and location monuments used are as follows: <u>2"X2"X5' WOOD POSTS</u>.
- 3. <u>The SOUTHEAST CORNER of the claim is located 1997 feet South and 1636 feet West from the Southwest</u> <u>Corner of Section 21, T18S, R16E, Gila & Salt River Meridian, Pima County, Arizona</u>. The bearings of side lines are <u>NORTH</u> and <u>SOUTH</u> and the bearings of the end lines are <u>EAST</u> and <u>WEST</u>. Distances in feet between claim corners are 330 feet for end lines and 660 for side lines.

### LOCATION NOTICE FOR MILL SITE CLAIM

NOTICE IS HEREBY GIVEN that the RCMS-655 mill site claim

has been located by:

Rosemont Copper Company 5255 East Williams Circle Suite 1065 Tucson, Arizona 85711

	무	1010	e
BLM	O	-	
Date	<b>U</b>	130	NB
Stamp			SO
	-	_	AN
	R	$\triangleright$	B
	0		日
	5	N	2
	-	29	· · · ·

The general course of this claim is <u>NORTH TO SOUTH</u> and it is situated in the Rosemont Mining District in <u>Pima</u> County, Arizona. This claim is <u>660</u> feet in length and <u>330</u> feet in width, comprising approximately 5 acres. This claim is marked by five monuments, one at each corner and one at the location monument of each claim.

The location monument on which this notice is posted is situated within:

Section <u>29</u>, Township <u>18 SOUTH</u>, Range <u>16 EAST</u>, Gila & Salt River Meridian, Pima County, Arizona and this claim encompasses portions of the following quarter section(s): <u>THE SE 1/4 OF SECTION 29 & THE NE 1/4 OF SECTION</u> <u>29, T18S, R16E</u>, Gila & Salt River Meridian, Pima County, Arizona.

The location monument is set inside the <u>NORTHEAST</u> corner of the claim, approximately 1 foot <u>WEST</u> of the <u>EAST</u> line of the claim and 1 foot <u>SOUTH</u> of the <u>NORTH</u> line of the claim.

The locality of this claim with reference to some natural object or permanent monument and additional information (if any) concerning its locality are as follows:

The NORTHEAST CORNER of the claim is located 1997 feet South and 1636 feet West from the Southwest Corner of Section 21, T18S, R16E, Gila & Salt River Meridian, Pima County, Arizona.

The undersigned, as agent for and on behalf of the locator, claims the ground as described above and as set forth on the attached claim map. This mill site claim is not intended to encroach on any private fee property or federal land that is not open for location. This mill site claim has been located for the purpose of appropriating nonmineral land (if any) that may lie within the boundaries of the underlying lode claim(s). This mill site claim is not intended as an abandonment of the underlying lode claim(s).

1 day of September, 2019. DATED AND POSTED on the ground this

AGENT: Darling Geomatics

	E.	8	H 2	- 5.19	S.20 S.29														·		S.21 S.28			cer	
	RCMS-699	RCMS-698	RCMS-857						R	EFE	REN	ICE	MON					/	/						
RCMS-693 RCMS-692	RCMS-691	RCMS-690	RCMS-856						sw	COF	RSE	C 21	  , T18 		N, OE R16E						RCMS-689	RCMS-688	RCMS-687	RCMS-686	RCMS-685
RCMS-676 RCMS-674	RCMS-672	RCMS-670	RCMS-668		1	EXISTIN PATEN DUNDAR	Т						   		RCMS-654	RCMS-652	RCMS-650	RCMS-648	RCMS-646	RCMS-644	RCMS-642	RCMS-640	RCMS-638	RCMS-636	RCMS-635
RCMS-675 RCMS-673	RCMS-671	RCMS-669	RCMS-667	RCMS-666	RCMS-665	RCMS-664	RCMS-663	RCMS-662	RCMS-661	RCMS-660	RCMS-659	RCMS-658	CMS-657	RCMS-656	RCMS-655	RCMS-653	RCMS-651	RCMS-649	RCMS-647	RCMS-645	RCMS-643	ROWS-641	RCMS-639	RPMS-637	2 A 14
RCMS-628 RCMS-626	RCMS-624	RCMS-622	RCMS-620	RCMS-618	RCMS-616	RCMS-614	RCMS-612	RCMS-610	RCMS-608	RCMS-606	RCMS-604	RCMS-602 F	RCMS-600CRCMS-657	RCMS-598	RCMS-596	RCMS-594	RCMS-592	RCMS-590	RCMS-588	BGMS-596	AUNJAN A	RCNS-582	RCMS-580	AZST	HEUI
RCMS-629 RCMS-627	RCMS-625	RCMS-623	RCMS-621	RCMS-619	RCMS-617	RCMS-615	RCMS-613	RCMS-611	RCMS-609	RCMS-607	RCMS-605	RCMS-603	RCMS-601	RCMS-599	RCMS-597	RCMS-595	RCMS-593	RCMS-591	RCMS-589	RCMS-587	ALMAJ 865	RCMS-583	RCMS-581	ATE OFFICE	IVEU
RCMS-576 RCMS-574	RCMS-572	RCMS-570	RCMS-568	RCMS-566	RCMS-564	RCMS-562	RCMS-560 RCMS-613	SRCMS-558	ARCMS-556	RCMS-564	RCMS-552	RCMS-550	RCMS-548	RCMS-546	RCMS-544	RCMS-542	RCMS-540	RCMS-538	RCMS-536	RCMS-534	RCMS/384	RCMS-531	0	ę	
RCMS-577 RCMS-575	RCMS-573	RCMS-571	RCMS-569	RCMS-567	RCMS-565	RCMS-563	RCMS-56	RCMS-559	RCMS-557	RCMS-556	RCMS-553	RCMS-551	RCMS-549	RCMS-547	RCMS-545	RCMS-543	RCMS-541	RCMS-539	RCMS-537	RCMS-535	RCMS-533				
RCMS-528 RCMS-526	RCMS-524	RCMS-522	RCMS-520	RCMS-518 MRCMS-567	RCMS-516 88 RCMS-565	RCMS-514	RCMS-512	RCMS-510	RCMS-508	RCMS-506	RCMS-504	RCMS-502	RCMS-500	RCMS-498	RCMS-496	RCMS-494	RCMS-492	RCMS-490	RCMS-488	RCMS-486	TYPI			IM DE	TAI
S-527 S-525	S-523	S-521	S-519	S-517	S-515	S-513	S-511	S-509	E	EXISTING	B PATEN	Ŧ	S-499	S-497	S-495	S-493	S-491	S-489	S-487	S-485	,	MORTH 660' ===================================	,099		

MILL SITE MAP

Mill Otto (a) Discour ()

1

# SCALE 1" = 1320 ft.

- 1. The above map depicts the <u>RCMS-655</u> mill site claim, which is located in Section(s) <u>29</u>, Township <u>18 SOUTH</u>, Range <u>16 EAST</u>, Gila & Salt River Meridian, Pima County, Arizona.
- 2. The type of corner and location monuments used are as follows: <u>2"X2"X5' WOOD POSTS</u>.
- 3. <u>The NORTHEAST CORNER of the claim is located 1997 feet South and 1636 feet West from the Southwest</u> <u>Corner of Section 21, T18S, R16E, Gila & Salt River Meridian, Pima County, Arizona</u>. The bearings of side lines are <u>NORTH</u> and <u>SOUTH</u> and the bearings of the end lines are <u>EAST</u> and <u>WEST</u>. Distances in feet between claim corners are 330 feet for end lines and 660 for side lines.

#### LOCATION NOTICE FOR MILL SITE CLAIM

NOTICE IS HEREBY GIVEN that the RCMS-656 mill site claim

has been located by:

Rosemont Copper Company 5255 East Williams Circle Suite 1065 Tucson, Arizona 85711

305 0

-----

S 1

00 -----

00

The general course of this claim is NORTH TO SOUTH and it is situated in the Rosemont Mining District in Pima County, Arizona. This claim is 660 feet in length and 330 feet in width, comprising approximately 5 acres. This claim is marked by five monuments, one at each corner and one at the location monument of each claim.

The location monument on which this notice is posted is situated within:

Section 29, Township 18 SOUTH, Range 16 EAST, Gila & Salt River Meridian, Pima County, Arizona and this claim encompasses portions of the following quarter section(s): THE SE 1/4 OF SECTION 29 & THE NE 1/4 OF SECTION 29, T18S, R16E, Gila & Salt River Meridian, Pima County, Arizona.

The location monument is set inside the NORTHWEST corner of the claim, approximately 1 foot EAST of the WEST line of the claim and 1 foot SOUTH of the NORTH line of the claim.

The locality of this claim with reference to some natural object or permanent monument and additional information (if any) concerning its locality are as follows:

The NORTHWEST CORNER of the claim is located 1997 feet South and 2296 feet West from the Southwest Corner of Section 21, T18S, R16E, Gila & Salt River Meridian, Pima County, Arizona.

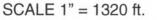
The undersigned, as agent for and on behalf of the locator, claims the ground as described above and as set forth on the attached claim map. This mill site claim is not intended to encroach on any private fee property or federal land that is not open for location. This mill site claim has been located for the purpose of appropriating nonmineral land (if any) that may lie within the boundaries of the underlying lode claim(s). This mill site claim is not intended as an abandonment of the underlying lode claim(s).

DATED AND POSTED on the ground this

19 day of September, 2019.

				S.21	S.20															S.20	- 5.19					
				5.20	*	/	/			ENT	IUMI	MON	CE	REN	EFE	R				-	S.30	RCMS-857	RCMS-698	RCMS-699		
RCMS-685	RCMS-686	RCMS-687	RCMS-688	RCMS-689						, 0E 816E		, T18	C 21	SE	COR	sw						RCMS-856	RCMS-690	RCMS-691	RCMS-692	RCMS-693
RCMS-635	RCMS-636	RCMS-638	RCMS-640	RCMS-642	RCMS-644	RCMS-646	RCMS-648	RCMS-650	RCMS-652	RCMS-654								- 1	EXISTING PATEN UNDARY			RCMS-668	RCMS-670	RCMS-672	RCMS-674	RCMS-676
	RCMS-637	RCMS-639	RCMS-641	RCMS-643	RCMS-645	RCMS-647	RCMS-649	RCMS-651	RCMS-653	RCMS-655	RCMS-656	CRCMS-657	CO RCMS-658	RCMS-659	RCMS-660	RCMS-661	RCMS-662	RCMS-663	RCMS-664	RCMS-665	RCMS-666	RCMS-667	RCMS-669	RCMS-671	RCMS-673	RCMS-675
4		RCMS-580	Bchilliez	RCMS-584	Phil-Be	RCMS-588	RCMS-590	RCMS-592	RCMS-594	RCMS-596	RCMS-598	RCMS-600CRCMS-667	RCMS-602	RCMS-604	RCMS-606	RCMS-608	RCMS-610	RCMS-612	RCMS-614	RCMS-616	RCMS-618	RCMS-620	RCMS-622	RCMS-624	RCMS-626	RCMS-628
RECEN	7 CTAT	RCMS-581	Rews-seal Bookslies2	RCMS-585	HNIX,-AI	RCMS-589	RCMS-591	RCMS-593	RCMS-595	RCMS-597	RCMS-599	RCMS-601	RCMS-603	RCMS-605	RCMS-607	RCMS-609	RCMS-611	RCMS-613	RCMS-615	RCMS-617	RCMS-619	RCMS-621	RCMS-623	RCMS-625	RCMS-627	RCMS-629
3	THE OFFICE	VIIV	CROWS-SEV	RCMS-532	PHZON/	RCMS-536	RCMS-538	RCMS-540	RCMS-542	RCMS-544	RCMS-546	RCMS-548	RCMS-550	RCMS-552	RCMS-554	BARCINS-556	SRCMS-558	RCMS-560	RCMS-562	RCMS-564	RCMS-566	RCMS-568	RCMS-570	RCMS-572	RCMS-574	RCMS-576
	.,		.0	&RCMS-533	BRCMS-535 AGO-74	RCMS-537	RCMS-539	RCMS-541	RCMS-543	RCMS-545	RCMS-547	RCMS-549	RCMS-551	RCMS-553	RCMS-556	RCMS-557	RCMS-559	RCMS-56	RCMS-563	RCMS-565	"RCMS-567	RCMS-569	RCMS-571	RCMS-573	RCMS-575	RCMS-577
TA				YPI	RCMS-486	RCMS-488	RCMS-490	RCMS-492	RCMS-494	RCMS-496	RCMS-498	RCMS-500 <sup>k</sup>	RCMS-502	RCMS-504	RCMS-506	RCMS-508	RCMS-510	RCMS-512	RCMS-514	RCMS-516 NBRCMS-565	RCMS-518 whRCMS-567	RCMS-520	RCMS-522	RCMS-524	RCMS-526	RCMS-528
	1	ST	RCMS-# P		S-485	S-487	S-489	S-491	S-493	S-495	S-497	S-499	т	PATEN	XISTING	E	S-509	S-511	S-513	S-515	S-517	S-519	S-521	S-523	S-525	S-527

MILL SITE MAP



- 1. The above map depicts the RCMS-656 mill site claim, which is located in Section(s) 29, Township 18 SOUTH, Range 16 EAST, Gila & Salt River Meridian, Pima County, Arizona.
- 2. The type of corner and location monuments used are as follows: 2"X2"X5' WOOD POSTS.
- 3. The NORTHWEST CORNER of the claim is located 1997 feet South and 2296 feet West from the Southwest Corner of Section 21, T18S, R16E, Gila & Salt River Meridian, Pima County, Arizona. The bearings of side lines are NORTH and SOUTH and the bearings of the end lines are EAST and WEST. Distances in feet between claim corners are 330 feet for end lines and 660 for side lines.

THE 0 -1---S 00 ..... 8

NOT TO SCALE

D

#### LOCATION NOTICE FOR MILL SITE CLAIM

NOTICE IS HEREBY GIVEN that the RCMS-657 mill site claim

has been located by:

Rosemont Copper Company 5255 East Williams Circle Suite 1065 Tucson, Arizona 85711

PHOENIX, ARIZONA	2019 OCT 17 A 11: 29	RECEIVED BLM AZ STATE OFFICE
	PHOENIX, ARIZONA	IT A II: IX, ARIZON

D

0

5

-1-

Ð

The general course of this claim is <u>NORTH TO SOUTH</u> and it is situated in the Rosemont Mining District in <u>Pima</u> County, Arizona. This claim is <u>660</u> feet in length and <u>330</u> feet in width, comprising approximately 5 acres. This claim is marked by five monuments, one at each corner and one at the location monument of each claim.

The location monument on which this notice is posted is situated within:

Section <u>29</u>, Township <u>18 SOUTH</u>, Range <u>16 EAST</u>, Gila & Salt River Meridian, Pima County, Arizona and this claim encompasses portions of the following quarter section(s): <u>THE SE 1/4 OF SECTION 29 & THE NE 1/4 OF SECTION</u> <u>29, T18S, R16E</u>, Gila & Salt River Meridian, Pima County, Arizona.

The location monument is set inside the <u>NORTHEAST</u> corner of the claim, approximately 1 foot <u>WEST</u> of the <u>EAST</u> line of the claim and 1 foot <u>SOUTH</u> of the <u>NORTH</u> line of the claim.

The locality of this claim with reference to some natural object or permanent monument and additional information (if any) concerning its locality are as follows:

The NORTHEAST CORNER of the claim is located 1997 feet South and 2296 feet West from the Southwest Corner of Section 21, T18S, R16E, Gila & Salt River Meridian, Pima County, Arizona.

The undersigned, as agent for and on behalf of the locator, claims the ground as described above and as set forth on the attached claim map. This mill site claim is not intended to encroach on any private fee property or federal land that is not open for location. This mill site claim has been located for the purpose of appropriating nonmineral land (if any) that may lie within the boundaries of the underlying lode claim(s). This mill site claim is not intended as an abandonment of the underlying lode claim(s).

DATED AND POSTED on the ground this \_\_\_\_\_ day of \_\_\_\_\_ day of \_\_\_\_\_\_ day of \_\_\_\_\_\_

By: Triff

					_ S. 19	S.20 S.29															S.20	8.21				
		RCMS-699	RCMS-698	RCMS-857	5.30	5.29				R	EFE	REN	ICE						/	/	*	5.28				
RCMS-693	RCMS-692	RCMS-691	RCMS-690	RCMS-856						sw	COF	R SE	C 21	  , T1  	ON BS, F	N, OE R16E						RCMS-689	RCMS-688	RCMS-687	RCMS-686	RCMS-685
RCMS-676	RCMS-674	RCMS-672	RCMS-670	RCMS-668			EXISTIN PATEN DUNDAR	T								RCMS-654	RCMS-652	RCMS-650	RCMS-648	RCMS-646	RCMS-644	RCMS-642	RCMS-640	RCMS-638	RCMS-636	RCMS-635
RCMS-675	RCMS-673	RCMS-671	RCMS-669	RCMS-667	RCMS-666	RCMS-665	RCMS-664	RCMS-663	RCMS-662	RCMS-661	RCMS-660	RCMS-659	CO RCMS-658	D DRCMS-657	RCMS-656	RCMS-655	RCMS-653	RCMS-651	RCMS-649	RCMS-647	RCMS-645	RCMS-643	RCMS-641	RCMS-639	CCMS-637	
RCMS-628	RCMS-626	RCMS-624	RCMS-622	RCMS-620	RCMS-618	RCMS-616	RCMS-614	RCMS-612	RCMS-610	RCMS-608	RCMS-606	RCMS-604	RCMS-602	RCMS-600	RCMS-598	RCMS-596	RCMS-594	RCMS-592	RCMS-590	RCMS-588	ELAND	RCMS-584	How	RCMS-580	MAZS	7
RCMS-629	RCMS-627	RCMS-625	RCMS-623	RCMS-621	RCMS-619	RCMS-617	RCMS-615	RCMS-560 RCMS-613	RCMS-611	RCMS-609	RCMS-607	RCMS-605	RCMS-603	RCMS-601	RCMS-599	RCMS-597	RCMS-595	RCMS-593	RCMS-591	RCMS-589	PPCN5#V	RCMS-586	Banshad	RCMS-581	TATE O	TWE
RCMS-576	RCMS-574	RCMS-572	RCMS-570	RCMS-568	RCMS-566	RCMS-564	RCMS-562	RCMS-560	SRCMS-558	BARCMS-556	RCMS-554	RCMS-552	RCMS-55d	RCMS-548	RCMS-546	RCMS-544	RCMS-542	RCMS-540	RCMS-538	RCMS-536	RCMS-534	RCMS-SAZ	Rews-sal		FIRE	
RCMS-577	RCMS-575	RCMS-573	RCMS-571	RCMS-569	»RCMS-567	RCMS-565	RCMS-563	RCMS-561	RCMS-559	RCMS-557	RCMS-556	RCMS-553	RCMS-551	RCMS-549	RCMS-547	RCMS-545	RCMS-543	RCMS-541	RCMS-539	RCMS-537	RCMS-535	RCMS-533				
RCMS-528	RCMS-526	RCMS-524	RCMS-522	RCMS-520	RCMS-518 MoRCMS-567	RCMS-51688RCMS-565	RCMS-514	RCMS-512	RCMS-510	RCMS-508	RCMS-506	RCMS-504	RCMS-502	RCMS-500	RCMS-498	RCMS-496	RCMS-494	RCMS-492	RCMS-490	RCMS-488	C Party	TYPI	CAL (		M DE	TAI
S-527	S-525	S-523	S-521	S-519	S-517	S-515	S-513	S-511	S-509	E	EXISTING	S PATEN	T	S-499	S-497	S-495	S-493	S-491	S-489	S-487	S-485		660' # P	ST		

MILL SITE MAP

....

NOT TO SCALE

## SCALE 1" = 1320 ft.

- 1. The above map depicts the RCMS-657 mill site claim, which is located in Section(s) 29, Township 18 SOUTH, Range 16 EAST, Gila & Salt River Meridian, Pima County, Arizona.
- 2. The type of corner and location monuments used are as follows: 2"X2"X5' WOOD POSTS.
- З. The NORTHEAST CORNER of the claim is located 1997 feet South and 2296 feet West from the Southwest Corner of Section 21, T18S, R16E, Gila & Salt River Meridian, Pima County, Arizona. The bearings of side lines are NORTH and SOUTH and the bearings of the end lines are EAST and WEST. Distances in feet between claim corners are 330 feet for end lines and 660 for side lines.

### LOCATION NOTICE FOR MILL SITE CLAIM

NOTICE IS HEREBY GIVEN that the RCMS-658 mill site claim

has been located by:

Rosemont Copper Company 5255 East Williams Circle Suite 1065 Tucson, Arizona 85711

BLM Date Stamp	PHOENIX, ARIZO	A LI 130 6107	RECEIVED BLM AZ STATE OF
	ANC	11:29	R

200

0

-the S

1

The general course of this claim is NORTH TO SOUTH and it is situated in the Rosemont Mining District in Pima County, Arizona. This claim is 660 feet in length and 330 feet in width, comprising approximately 5 acres. This claim is marked by five monuments, one at each corner and one at the location monument of each claim.

The location monument on which this notice is posted is situated within:

Section 29, Township 18 SOUTH, Range 16 EAST, Gila & Salt River Meridian, Pima County, Arizona and this claim encompasses portions of the following quarter section(s): THE NW 1/4 OF SECTION 29, THE SW 1/4 OF SECTION 29, THE SE 1/4 OF SECTION 29 & THE NE 1/4 OF SECTION 29, T18S, R16E, Gila & Salt River Meridian, Pima County, Arizona.

The location monument is set inside the NORTHWEST corner of the claim, approximately 1 foot EAST of the WEST line of the claim and 1 foot SOUTH of the NORTH line of the claim.

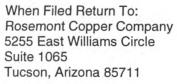
The locality of this claim with reference to some natural object or permanent monument and additional information (if any) concerning its locality are as follows:

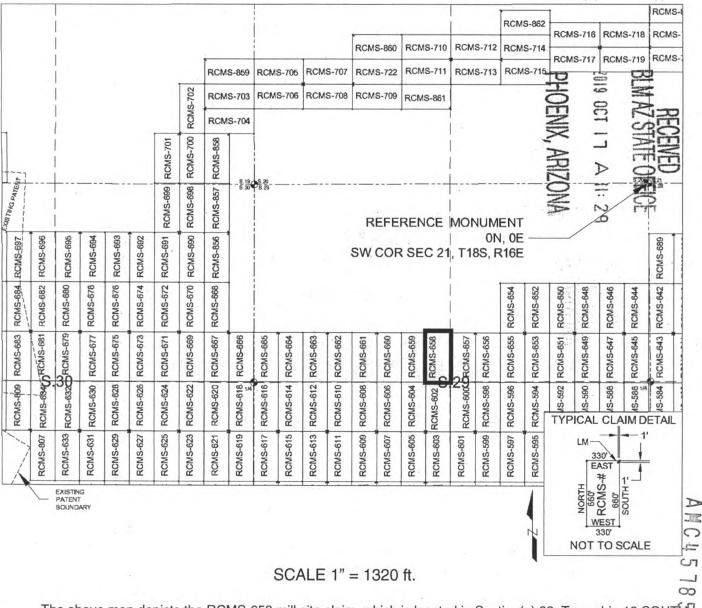
The NORTHWEST CORNER of the claim is located 1997 feet South and 2956 feet West from the Southwest Corner of Section 21, T18S, R16E, Gila & Salt River Meridian, Pima County, Arizona.

 $\infty$ The undersigned, as agent for and on behalf of the locator, claims the ground as described above and as set forth on 5 the attached claim map. This mill site claim is not intended to encroach on any private fee property or federal land that is not open for location. This mill site claim has been located for the purpose of appropriating nonmineral land (if any) that may lie within the boundaries of the underlying lode claim(s). This mill site claim is not intended as an abandonment of the underlying lode claim(s).

19 day of <u>September</u>, 2019. By: <u>Jewille</u> AGENT: Darling Geomatics DATED AND POSTED on the ground this







MILL SITE MAP

Mill Site (x) Placer ()

- 1. The above map depicts the <u>RCMS-658</u> mill site claim, which is located in Section(s) <u>29</u>, Township <u>18 SOUTH</u>, Range <u>16 EAST</u>, Gila & Salt River Meridian, Pima County, Arizona.
- 2. The type of corner and location monuments used are as follows: 2"X2"X5' WOOD POSTS.
- 3. <u>The NORTHWEST CORNER of the claim is located 1997 feet South and 2956 feet West from the Southwest</u> <u>Corner of Section 21, T18S, R16E, Gila & Salt River Meridian, Pima County, Arizona</u>. The bearings of side lines are <u>NORTH</u> and <u>SOUTH</u> and the bearings of the end lines are <u>EAST</u> and <u>WEST</u>. Distances in feet between claim corners are 330 feet for end lines and 660 for side lines.

### LOCATION NOTICE FOR MILL SITE CLAIM

NOTICE IS HEREBY GIVEN that the RCMS-659 mill site claim

has been located by:

**Rosemont Copper Company** 5255 East Williams Circle Suite 1065 Tucson, Arizona 85711

	무	6107	B
BLM	0		and the second s
Date	9	OCT	NR
Stamp	$\overline{\mathbb{R}}$		SIG
	N		<b>A</b> K
	B	Þ	OB
	8		开
	2		$\overline{\bigcirc}$
	- Carloran	0	1.1.1

D

SIC

The general course of this claim is NORTH TO SOUTH and it is situated in the Rosemont Mining District in Pima County, Arizona. This claim is 660 feet in length and 330 feet in width, comprising approximately 5 acres. This claim is marked by five monuments, one at each corner and one at the location monument of each claim.

The location monument on which this notice is posted is situated within:

Section 29, Township 18 SOUTH, Range 16 EAST, Gila & Salt River Meridian, Pima County, Arizona and this claim encompasses portions of the following quarter section(s): THE SW 1/4 OF SECTION 29 & THE NW 1/4 OF SECTION 29, T18S, R16E, Gila & Salt River Meridian, Pima County, Arizona.

The location monument is set inside the NORTHEAST corner of the claim, approximately 1 foot WEST of the EAST line of the claim and 1 foot SOUTH of the NORTH line of the claim.

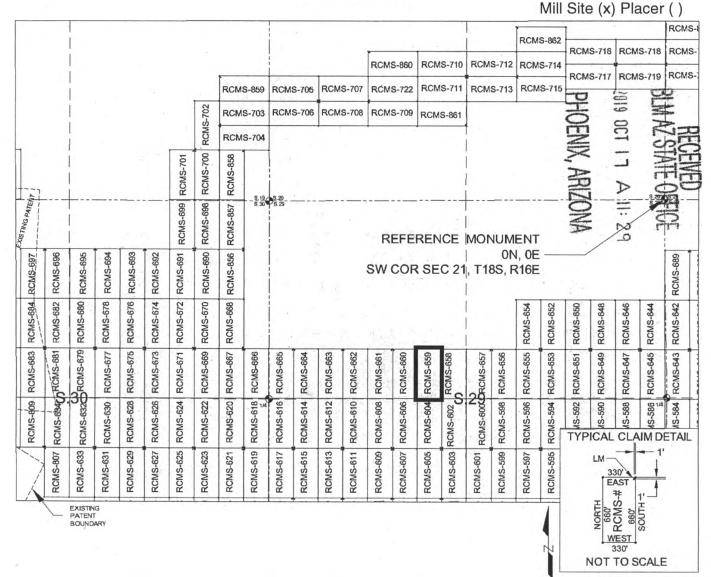
The locality of this claim with reference to some natural object or permanent monument and additional information (if any) concerning its locality are as follows:

0 The NORTHEAST CORNER of the claim is located 1997 feet South and 2956 feet West from the Southwest Corner of Section 21, T18S, R16E, Gila & Salt River Meridian, Pima County, Arizona. S

The undersigned, as agent for and on behalf of the locator, claims the ground as described above and as set forth on 8 the attached claim map. This mill site claim is not intended to encroach on any private fee property or federal land that is not open for location. This mill site claim has been located for the purpose of appropriating nonmineral land (if any) that may lie within the boundaries of the underlying lode claim(s). This mill site claim is not intended as an abandonment of the underlying lode claim(s).

\_day of <u>September</u>, 2019. DATED AND POSTED on the ground this

By: Faile Faile



MILL SITE MAP

## SCALE 1" = 1320 ft.

- The above map depicts the <u>RCMS-659</u> mill site claim, which is located in Section(s) <u>29</u>, Township <u>18 SOUTH</u>, Range <u>16 EAST</u>, Gila & Salt River Meridian, Pima County, Arizona.
- 2. The type of corner and location monuments used are as follows: <u>2"X2"X5' WOOD POSTS</u>.
- 3. <u>The NORTHEAST CORNER of the claim is located 1997 feet South and 2956 feet West from the Southwest</u> <u>Corner of Section 21, T18S, R16E, Gila & Salt River Meridian, Pima County, Arizona</u>. The bearings of side lines are <u>NORTH</u> and <u>SOUTH</u> and the bearings of the end lines are <u>EAST</u> and <u>WEST</u>. Distances in feet between claim corners are 330 feet for end lines and 660 for side lines.

MC45785

D

#### LOCATION NOTICE FOR MILL SITE CLAIM

NOTICE IS HEREBY GIVEN that the RCMS-660 mill site claim

has been located by:

**Rosemont Copper Company** 5255 East Williams Circle Suite 1065 Tucson, Arizona 85711

BLM	무	2019	B
Date	R	001	RB
Stamp	2	+	SB
	~	-	AB
- -	臣	Þ	SB
	10	=	王
	and the second s	: 29	0

1 THE

0

S

The general course of this claim is NORTH TO SOUTH and it is situated in the Rosemont Mining District in Pima County, Arizona. This claim is 660 feet in length and 330 feet in width, comprising approximately 5 acres. This claim is marked by five monuments, one at each corner and one at the location monument of each claim.

The location monument on which this notice is posted is situated within:

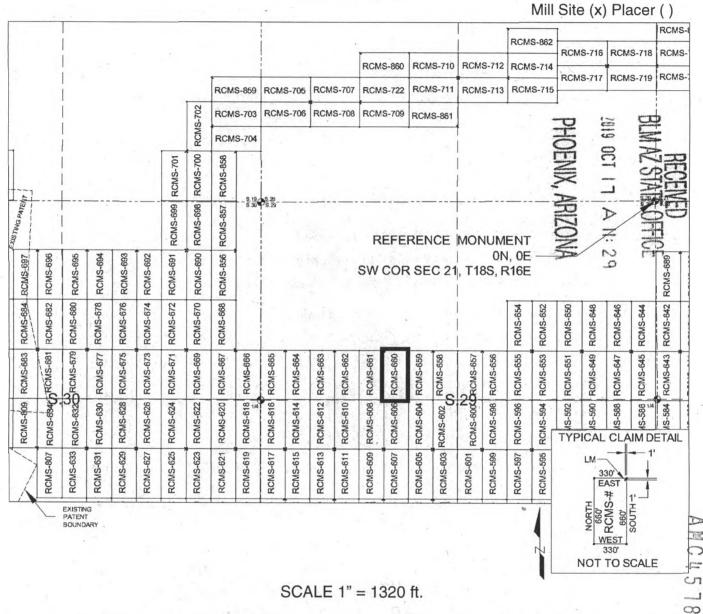
Section 29, Township 18 SOUTH, Range 16 EAST, Gila & Salt River Meridian, Pima County, Arizona and this claim encompasses portions of the following quarter section(s): THE SW 1/4 OF SECTION 29 & THE NW 1/4 OF SECTION 29, T18S, R16E, Gila & Salt River Meridian, Pima County, Arizona.

The location monument is set inside the NORTHWEST corner of the claim, approximately 1 foot EAST of the WEST line of the claim and 1 foot SOUTH of the NORTH line of the claim.

The locality of this claim with reference to some natural object or permanent monument and additional information (if any) concerning its locality are as follows:

The NORTHWEST CORNER of the claim is located 1997 feet South and 3616 feet West from the Southwest Corner of Section 21, T18S, R16E, Gila & Salt River Meridian, Pima County, Arizona.

The undersigned, as agent for and on behalf of the locator, claims the ground as described above and as set forth on the attached claim map. This mill site claim is not intended to encroach on any private fee property or federal land that is not open for location. This mill site claim has been located for the purpose of appropriating nonmineral land (if any) 🛰 that may lie within the boundaries of the underlying lode claim(s). This mill site claim is not intended as an abandonment of the underlying lode claim(s).



MILL SITE MAP

1. The above map depicts the <u>RCMS-660</u> mill site claim, which is located in Section(s) <u>29</u>, Township <u>18 SOUTH</u>, Range <u>16 EAST</u>, Gila & Salt River Meridian, Pima County, Arizona.

- 2. The type of corner and location monuments used are as follows: 2"X2"X5' WOOD POSTS.
- 3. <u>The NORTHWEST CORNER of the claim is located 1997 feet South and 3616 feet West from the Southwest</u> <u>Corner of Section 21, T18S, R16E, Gila & Salt River Meridian, Pima County, Arizona</u>. The bearings of side lines are <u>NORTH</u> and <u>SOUTH</u> and the bearings of the end lines are <u>EAST</u> and <u>WEST</u>. Distances in feet between claim corners are 330 feet for end lines and 660 for side lines.

#### LOCATION NOTICE FOR MILL SITE CLAIM

NOTICE IS HEREBY GIVEN that the RCMS-661 mill site claim

has been located by:

Rosemont Copper Company 5255 East Williams Circle Suite 1065 Tucson, Arizona 85711

4			and the second sec
BLM Date Stamp	PHOENIX, ARIZONA	2019 OCT 17 A 11: 29	RECEIVED BLM AZ STATE OFFICE

0

The general course of this claim is <u>NORTH TO SOUTH</u> and it is situated in the Rosemont Mining District in <u>Pima</u> County, Arizona. This claim is <u>660</u> feet in length and <u>330</u> feet in width, comprising approximately 5 acres. This claim is marked by five monuments, one at each corner and one at the location monument of each claim.

The location monument on which this notice is posted is situated within:

Section <u>29</u>, Township <u>18 SOUTH</u>, Range <u>16 EAST</u>, Gila & Salt River Meridian, Pima County, Arizona and this claim encompasses portions of the following quarter section(s): <u>THE NW 1/4 OF SECTION 29</u>, <u>T18S</u>, <u>R16E</u>, Gila & Salt River Meridian, Pima County, Arizona.

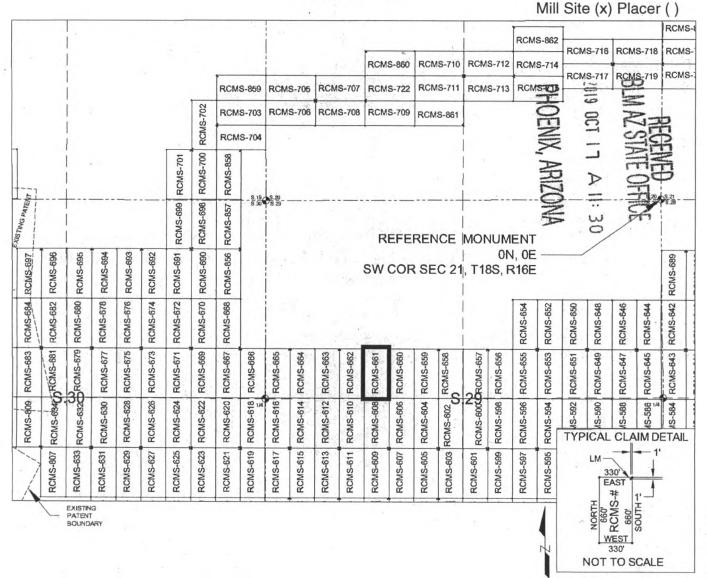
The location monument is set inside the <u>NORTHEAST</u> corner of the claim, approximately 1 foot <u>WEST</u> of the <u>EAST</u> line of the claim and 1 foot <u>SOUTH</u> of the <u>NORTH</u> line of the claim.

The locality of this claim with reference to some natural object or permanent monument and additional information (if any) concerning its locality are as follows:

The NORTHEAST CORNER of the claim is located 1997 feet South and 3616 feet West from the Southwest Corner of -= Section 21, T18S, R16E, Gila & Salt River Meridian, Pima County, Arizona.

The undersigned, as agent for and on behalf of the locator, claims the ground as described above and as set forth on the attached claim map. This mill site claim is not intended to encroach on any private fee property or federal land that is not open for location. This mill site claim has been located for the purpose of appropriating nonmineral land (if any) that may lie within the boundaries of the underlying lode claim(s). This mill site claim is not intended as an abandonment of the underlying lode claim(s).

DATED AND POSTED on the ground this \_\_\_\_\_\_ day of \_\_\_\_\_\_ September\_, 2019.



## MILL SITE MAP

1. The above map depicts the RCMS-661 mill site claim, which is located in Section(s) 29, Township 18 SOUTH, U Range 16 EAST, Gila & Salt River Meridian, Pima County, Arizona.

SCALE 1" = 1320 ft.

- 2. The type of corner and location monuments used are as follows: 2"X2"X5' WOOD POSTS.
- 3. The NORTHEAST CORNER of the claim is located 1997 feet South and 3616 feet West from the Southwest Corner of Section 21, T18S, R16E, Gila & Salt River Meridian, Pima County, Arizona. The bearings of side lines are NORTH and SOUTH and the bearings of the end lines are EAST and WEST. Distances in feet between claim corners are 330 feet for end lines and 660 for side lines.

0 5 c n 1 3 S

D

35



#### LOCATION NOTICE FOR MILL SITE CLAIM

NOTICE IS HEREBY GIVEN that the <u>RCMS-662</u> mill site claim

has been located by:

Rosemont Copper Company 5255 East Williams Circle Suite 1065 Tucson, Arizona 85711

BLM Date Stamp	PHOENIX, ARIZONA	2019 OCT 17 A 11: 30	RECEIVED BLM AZ STATE OFFICE
----------------------	------------------	----------------------	---------------------------------

D

N C

-

S

The general course of this claim is <u>NORTH TO SOUTH</u> and it is situated in the Rosemont Mining District in <u>Pima</u> County, Arizona. This claim is <u>660</u> feet in length and <u>330</u> feet in width, comprising approximately 5 acres. This claim is marked by five monuments, one at each corner and one at the location monument of each claim.

The location monument on which this notice is posted is situated within:

Section <u>29</u>, Township <u>18 SOUTH</u>, Range <u>16 EAST</u>, Gila & Salt River Meridian, Pima County, Arizona and this claim encompasses portions of the following quarter section(s): <u>THE NW 1/4 OF SECTION 29, T18S, R16E</u>, Gila & Salt River Meridian, Pima County, Arizona.

The location monument is set inside the <u>NORTHWEST</u> corner of the claim, approximately 1 foot <u>EAST</u> of the <u>WEST</u> line of the claim and 1 foot <u>SOUTH</u> of the <u>NORTH</u> line of the claim.

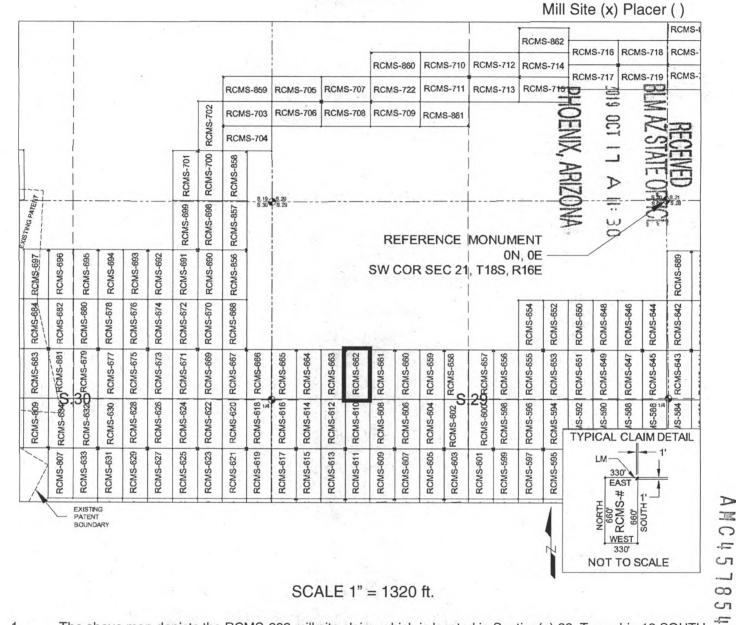
The locality of this claim with reference to some natural object or permanent monument and additional information (if any) concerning its locality are as follows:

<u>The NORTHWEST CORNER of the claim is located 1997 feet South and 4276 feet West from the Southwest Corner</u> of Section 21, T18S, R16E, Gila & Salt River Meridian, Pima County, Arizona.

The undersigned, as agent for and on behalf of the locator, claims the ground as described above and as set forth on the attached claim map. This mill site claim is not intended to encroach on any private fee property or federal land that is not open for location. This mill site claim has been located for the purpose of appropriating nonmineral land (if any) that may lie within the boundaries of the underlying lode claim(s). This mill site claim is not intended as an abandonment of the underlying lode claim(s).

DATED AND POSTED on the ground this \_\_\_\_\_\_ day of \_\_\_\_\_\_ day of \_\_\_\_\_\_\_ September\_\_\_\_\_, 2019.

By: AGENT: Darling Geomatics



**MILL SITE MAP** 

- 1. The above map depicts the <u>RCMS-662</u> mill site claim, which is located in Section(s) <u>29</u>, Township <u>18 SOUTH</u>, Range <u>16 EAST</u>, Gila & Salt River Meridian, Pima County, Arizona.
- 2. The type of corner and location monuments used are as follows: <u>2"X2"X5' WOOD POSTS</u>.
- 3. <u>The NORTHWEST CORNER of the claim is located 1997 feet South and 4276 feet West from the Southwest</u> <u>Corner of Section 21, T18S, R16E, Gila & Salt River Meridian, Pima County, Arizona</u>. The bearings of side lines are <u>NORTH</u> and <u>SOUTH</u> and the bearings of the end lines are <u>EAST</u> and <u>WEST</u>. Distances in feet between claim corners are 330 feet for end lines and 660 for side lines.

#### LOCATION NOTICE FOR MILL SITE CLAIM

NOTICE IS HEREBY GIVEN that the RCMS-663 mill site claim

has been located by:

Rosemont Copper Company 5255 East Williams Circle Suite 1065 Tucson, Arizona 85711

	꾿	6107	BEN
BLM	9	00	
Date	2	4	い出
Stamp	X, F	_	AE
	AR	$\triangleright$	GB
	10		픸
	5	30	F

JER

0

The general course of this claim is NORTH TO SOUTH and it is situated in the Rosemont Mining District in Pima County, Arizona. This claim is 660 feet in length and 330 feet in width, comprising approximately 5 acres. This claim is marked by five monuments, one at each corner and one at the location monument of each claim.

The location monument on which this notice is posted is situated within:

Section 29, Township 18 SOUTH, Range 16 EAST, Gila & Salt River Meridian, Pima County, Arizona and this claim encompasses portions of the following quarter section(s): THE NW 1/4 OF SECTION 29, T18S, R16E, Gila & Salt River Meridian, Pima County, Arizona.

The location monument is set inside the NORTHEAST corner of the claim, approximately 1 foot WEST of the EAST line of the claim and 1 foot SOUTH of the NORTH line of the claim.

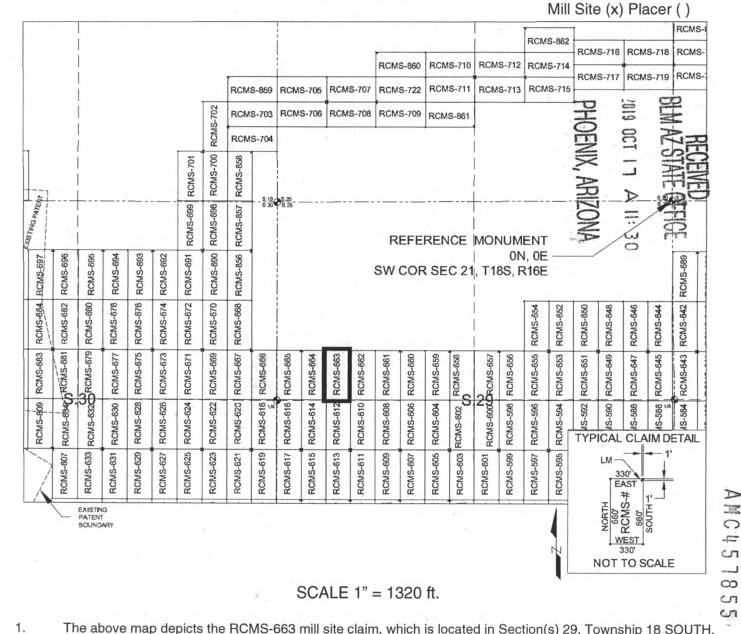
The locality of this claim with reference to some natural object or permanent monument and additional information (if any) concerning its locality are as follows:

-from The NORTHEAST CORNER of the claim is located 1997 feet South and 4276 feet West from the Southwest Corner of S Section 21, T18S, R16E, Gila & Salt River Meridian, Pima County, Arizona.

00 The undersigned, as agent for and on behalf of the locator, claims the ground as described above and as set forth on C.M the attached claim map. This mill site claim is not intended to encroach on any private fee property or federal land that is not open for location. This mill site claim has been located for the purpose of appropriating nonmineral land (if any) that may lie within the boundaries of the underlying lode claim(s). This mill site claim is not intended as an abandonment of the underlying lode claim(s).

DATED AND POSTED on the ground this \_\_\_\_\_\_ day of <u>September</u>, 2019. By:\_\_\_\_\_\_\_\_

NT: Darling Geoma



MILL SITE MAP

The above map depicts the RCMS-663 mill site claim, which is located in Section(s) 29, Township 18 SOUTH, Range 16 EAST, Gila & Salt River Meridian, Pima County, Arizona.

\_

- 2. The type of corner and location monuments used are as follows: 2"X2"X5' WOOD POSTS.
- 3. The NORTHEAST CORNER of the claim is located 1997 feet South and 4276 feet West from the Southwest Corner of Section 21, T18S, R16E, Gila & Salt River Meridian, Pima County, Arizona. The bearings of side lines are NORTH and SOUTH and the bearings of the end lines are EAST and WEST. Distances in feet between claim corners are 330 feet for end lines and 660 for side lines.

#### LOCATION NOTICE FOR MILL SITE CLAIM

NOTICE IS HEREBY GIVEN that the RCMS-664 mill site claim

has been located by:

Rosemont Copper Company 5255 East Williams Circle Suite 1065 Tucson, Arizona 85711

BLM Date Stamp	PHOENIX, ARIZO	1019 OCT 17 A 11:	RECEIVED BLM AZ STATE OFFI
	NA	0	R

A

0

5

1

The general course of this claim is <u>NORTH TO SOUTH</u> and it is situated in the Rosemont Mining District in <u>Pima</u> County, Arizona. This claim is <u>660</u> feet in length and <u>330</u> feet in width, comprising approximately 5 acres. This claim is marked by five monuments, one at each corner and one at the location monument of each claim.

The location monument on which this notice is posted is situated within:

Section <u>29</u>, Township <u>18 SOUTH</u>, Range <u>16 EAST</u>, Gila & Salt River Meridian, Pima County, Arizona and this claim encompasses portions of the following quarter section(s): <u>THE NW 1/4 OF SECTION 29</u>, <u>T18S</u>, <u>R16E</u>, Gila & Salt River Meridian, Pima County, Arizona.

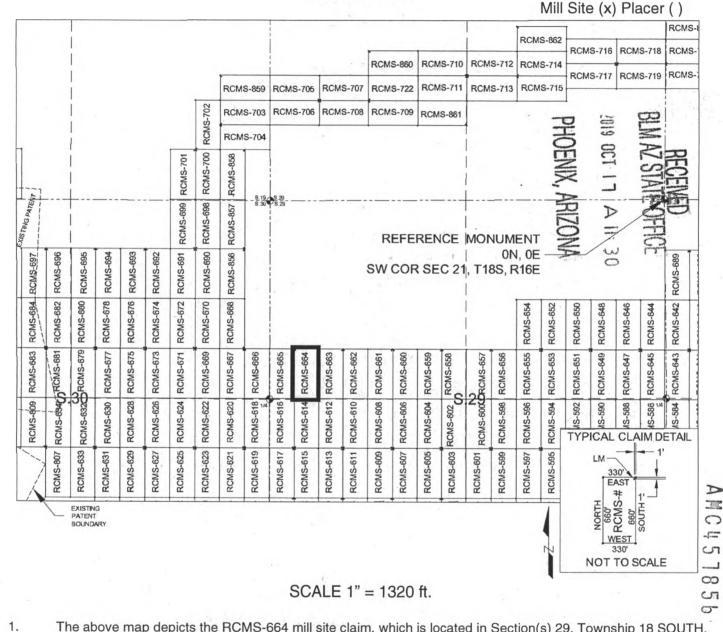
The location monument is set inside the <u>NORTHWEST</u> corner of the claim, approximately 1 foot <u>EAST</u> of the <u>WEST</u> line of the claim and 1 foot <u>SOUTH</u> of the <u>NORTH</u> line of the claim.

The locality of this claim with reference to some natural object or permanent monument and additional information (if any) concerning its locality are as follows:

<u>The NORTHWEST CORNER of the claim is located 1997 feet South and 4936 feet West from the Southwest Corner</u> of Section 21, T18S, R16E, Gila & Salt River Meridian, Pima County, Arizona.

The undersigned, as agent for and on behalf of the locator, claims the ground as described above and as set forth on the attached claim map. This mill site claim is not intended to encroach on any private fee property or federal land that is not open for location. This mill site claim has been located for the purpose of appropriating nonmineral land (if any) that may lie within the boundaries of the underlying lode claim(s). This mill site claim is not intended as an abandonment of the underlying lode claim(s).

DATED AND POSTED on the ground this \_\_\_\_\_\_ day of \_\_\_\_\_\_ day of \_\_\_\_\_\_\_ day of \_\_\_\_\_\_\_, 2019. 



MILL SITE MAP

- The above map depicts the <u>RCMS-664</u> mill site claim, which is located in Section(s) <u>29</u>, Township <u>18 SOUTH</u>, Range <u>16 EAST</u>, Gila & Salt River Meridian, Pima County, Arizona.
- 2. The type of corner and location monuments used are as follows: 2"X2"X5' WOOD POSTS.
- 3. <u>The NORTHWEST CORNER of the claim is located 1997 feet South and 4936 feet West from the Southwest</u> <u>Corner of Section 21, T18S, R16E, Gila & Salt River Meridian, Pima County, Arízona</u>. The bearings of side lines are <u>NORTH</u> and <u>SOUTH</u> and the bearings of the end lines are <u>EAST</u> and <u>WEST</u>. Distances in feet between claim corners are 330 feet for end lines and 660 for side lines.

### LOCATION NOTICE FOR MILL SITE CLAIM

NOTICE IS HEREBY GIVEN that the RCMS-665 mill site claim

has been located by:

Rosemont Copper Company 5255 East Williams Circle Suite 1065 Tucson, Arizona 85711

BLM Date Stamp	PHOENIX, ARIZONA	2019 OCT 17 A 11: 30 .	RECEIVED BLM AZ STATE OFFICE

D

C

-

The general course of this claim is <u>NORTH TO SOUTH</u> and it is situated in the Rosemont Mining District in <u>Pima</u> County, Arizona. This claim is <u>660</u> feet in length and <u>330</u> feet in width, comprising approximately 5 acres. This claim is marked by five monuments, one at each corner and one at the location monument of each claim.

The location monument on which this notice is posted is situated within:

Section <u>29</u>, Township <u>18 SOUTH</u>, Range <u>16 EAST</u>, Gila & Salt River Meridian, Pima County, Arizona and this claim encompasses portions of the following quarter section(s): <u>THE NW 1/4 OF SECTION 29 & THE NE 1/4 OF SECTION</u> <u>30, T18S, R16E</u>, Gila & Salt River Meridian, Pima County, Arizona.

The location monument is set inside the <u>NORTHEAST</u> corner of the claim, approximately 1 foot <u>WEST</u> of the <u>EAST</u> line of the claim and 1 foot <u>SOUTH</u> of the <u>NORTH</u> line of the claim.

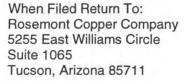
The locality of this claim with reference to some natural object or permanent monument and additional information (if any) concerning its locality are as follows:

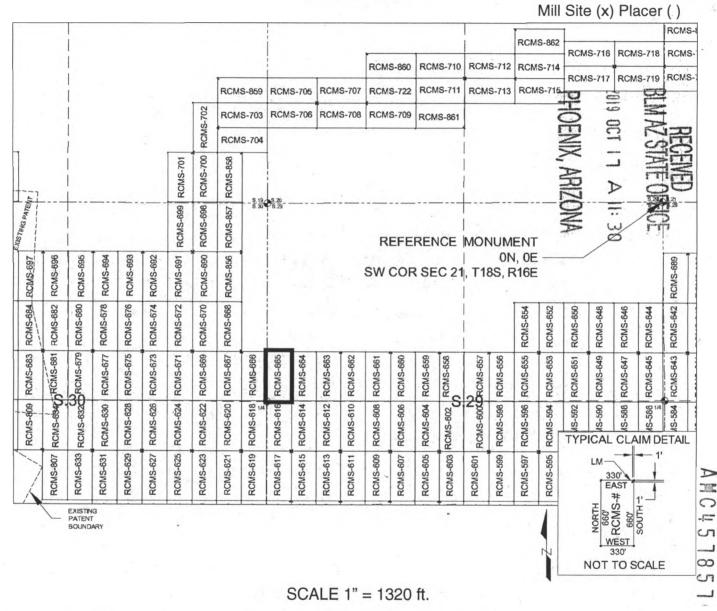
The NORTHEAST CORNER of the claim is located 1997 feet South and 4936 feet West from the Southwest Corner of Section 21, T18S, R16E, Gila & Salt River Meridian, Pima County, Arizona.

The undersigned, as agent for and on behalf of the locator, claims the ground as described above and as set forth on the attached claim map. This mill site claim is not intended to encroach on any private fee property or federal land that is not open for location. This mill site claim has been located for the purpose of appropriating nonmineral land (if any) that may lie within the boundaries of the underlying lode claim(s). This mill site claim is not intended as an abandonment of the underlying lode claim(s).

19 day of <u>September</u>, 2019. DATED AND POSTED on the ground this







MILL SITE MAP

- 1. The above map depicts the <u>RCMS-665</u> mill site claim, which is located in Section(s) <u>29 & 30</u>, Township <u>18 SOUTH</u>, Range <u>16 EAST</u>, Gila & Salt River Meridian, Pima County, Arizona.
- 2. The type of corner and location monuments used are as follows: <u>2"X2"X5' WOOD POSTS</u>.
- 3. <u>The NORTHEAST CORNER of the claim is located 1997 feet South and 4936 feet West from the Southwest Corner of Section 21, T18S, R16E, Gila & Salt River Meridian, Pima County, Arizona</u>. The bearings of side lines are <u>NORTH</u> and <u>SOUTH</u> and the bearings of the end lines are <u>EAST</u> and <u>WEST</u>. Distances in feet between claim corners are 330 feet for end lines and 660 for side lines.

### LOCATION NOTICE FOR MILL SITE CLAIM

NOTICE IS HEREBY GIVEN that the RCMS-666 mill site claim

has been located by:

Rosemont Copper Company 5255 East Williams Circle Suite 1065 Tucson, Arizona 85711

			00	14
BLM	Ť	9	Lucia	
Date	$\underline{\bigcirc}$	8	-	
Stamp	2	9	NB	
	X		SER	
	D	_	2E	
	50	D	00	
	B	-		
		**		

770

N C

45

\_

85

00

The general course of this claim is <u>NORTH TO SOUTH</u> and it is situated in the Rosemont Mining District in <u>Pima</u> County, Arizona. This claim is <u>660</u> feet in length and <u>330</u> feet in width, comprising approximately 5 acres. This claim is marked by five monuments, one at each corner and one at the location monument of each claim.

The location monument on which this notice is posted is situated within:

Section <u>30</u>, Township <u>18 SOUTH</u>, Range <u>16 EAST</u>, Gila & Salt River Meridian, Pima County, Arizona and this claim encompasses portions of the following quarter section(s): <u>THE NE 1/4 OF SECTION 30</u>, <u>T18S</u>, <u>R16E</u>, Gila & Salt River Meridian, Pima County, Arizona.

The location monument is set inside the <u>NORTHWEST</u> corner of the claim, approximately 1 foot <u>EAST</u> of the <u>WEST</u> line of the claim and 1 foot <u>SOUTH</u> of the <u>NORTH</u> line of the claim.

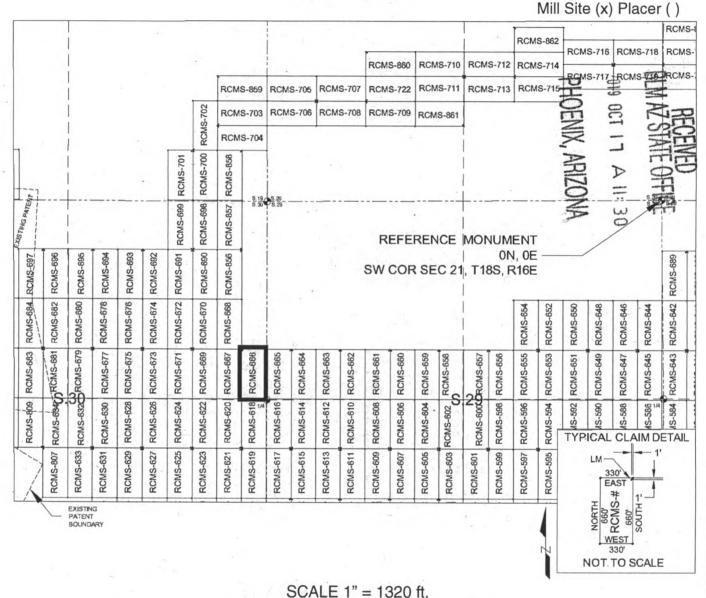
The locality of this claim with reference to some natural object or permanent monument and additional information (if any) concerning its locality are as follows:

<u>The NORTHWEST CORNER of the claim is located 1997 feet South and 5596 feet West from the Southwest Corner</u> of Section 21, T18S, R16E, Gila & Salt River Meridian, Pima County, Arizona.

The undersigned, as agent for and on behalf of the locator, claims the ground as described above and as set forth on the attached claim map. This mill site claim is not intended to encroach on any private fee property or federal land that is not open for location. This mill site claim has been located for the purpose of appropriating nonmineral land (if any) that may lie within the boundaries of the underlying lode claim(s). This mill site claim is not intended as an abandonment of the underlying lode claim(s).

DATED AND POSTED on the ground this	19th	_ day of	SEPT		, 2019.
-------------------------------------	------	----------	------	--	---------

BY: JOEL KARTCHNER AGENT: Darling Geomatics



MILL SITE MAP

1. The above map depicts the <u>RCMS-666</u> mill site claim, which is located in Section(s) <u>30</u>, Township <u>18 SOUTH</u>, Range <u>16 EAST</u>, Gila & Salt River Meridian, Pima County, Arizona.

2. The type of corner and location monuments used are as follows: <u>2"X2"X5' WOOD POSTS</u>.

3. <u>The NORTHWEST CORNER of the claim is located 1997 feet South and 5596 feet West from the Southwest</u> <u>Corner of Section 21, T18S, R16E, Gila & Salt River Meridian, Pima County, Arizona</u>. The bearings of side lines are <u>NORTH</u> and <u>SOUTH</u> and the bearings of the end lines are <u>EAST</u> and <u>WEST</u>. Distances in feet between claim corners are 330 feet for end lines and 660 for side lines.

45785

00

T

100

0



#### LOCATION NOTICE FOR MILL SITE CLAIM

NOTICE IS HEREBY GIVEN that the RCMS-667 mill site claim

has been located by:

Rosemont Copper Company 5255 East Williams Circle Suite 1065 Tucson, Arizona 85711

BLM	2	10	巴
Date	5	9	
	5	5	<b>N</b> 理
Stamp			Sig
	-	_	AK
	50	Þ	OB
	23		H
	2	w	3

N C

The general course of this claim is <u>NORTH TO SOUTH</u> and it is situated in the Rosemont Mining District in <u>Pima</u> County, Arizona. This claim is <u>660</u> feet in length and <u>330</u> feet in width, comprising approximately 5 acres. This claim is marked by five monuments, one at each corner and one at the location monument of each claim.

The location monument on which this notice is posted is situated within:

Section <u>30</u>, Township <u>18 SOUTH</u>, Range <u>16 EAST</u>, Gila & Salt River Meridian, Pima County, Arizona and this claim encompasses portions of the following quarter section(s): <u>THE NE 1/4 OF SECTION 30, T18S, R16E</u>, Gila & Salt River Meridian, Pima County, Arizona.

The location monument is set inside the <u>NORTHEAST</u> corner of the claim, approximately 1 foot <u>WEST</u> of the <u>EAST</u> line of the claim and 1 foot <u>SOUTH</u> of the <u>NORTH</u> line of the claim.

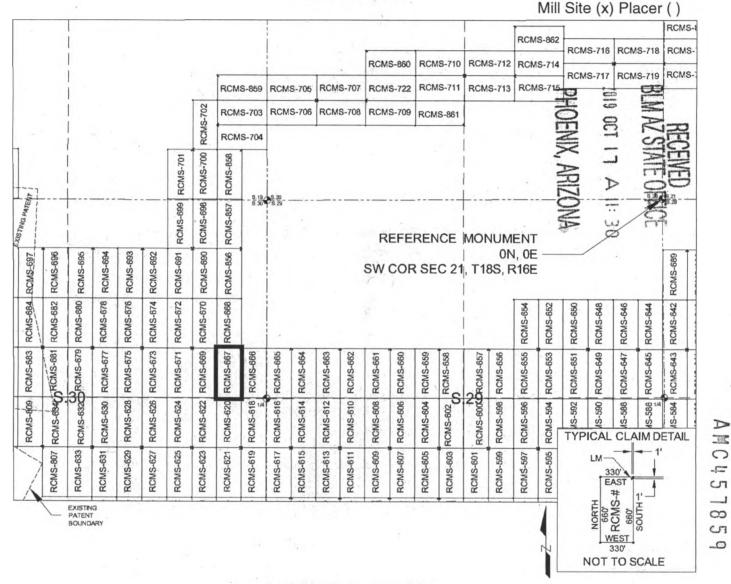
The locality of this claim with reference to some natural object or permanent monument and additional information (if any) concerning its locality are as follows:

The NORTHEAST CORNER of the claim is located 1997 feet South and 5596 feet West from the Southwest Corner of Section 21, T18S, R16E, Gila & Salt River Meridian, Pima County, Arizona.

The undersigned, as agent for and on behalf of the locator, claims the ground as described above and as set forth on the attached claim map. This mill site claim is not intended to encroach on any private fee property or federal land that is not open for location. This mill site claim has been located for the purpose of appropriating nonmineral land (if any) that may lie within the boundaries of the underlying lode claim(s). This mill site claim is not intended as an abandonment of the underlying lode claim(s).

DATED AND POSTED on the ground this 19th day of SEPT, 2019.

alo By: JOEL KARTCHNER AGENT: Darling Geomatics



MILL SITE MAP

# SCALE 1" = 1320 ft.

- 1. The above map depicts the <u>RCMS-667</u> mill site claim, which is located in Section(s) <u>30</u>, Township <u>18 SOUTH</u>, Range <u>16 EAST</u>, Gila & Salt River Meridian, Pima County, Arizona.
- 2. The type of corner and location monuments used are as follows: <u>2"X2"X5' WOOD POSTS</u>.
- 3. <u>The NORTHEAST CORNER of the claim is located 1997 feet South and 5596 feet West from the Southwest</u> <u>Corner of Section 21, T18S, R16E, Gila & Salt River Meridian, Pima County, Arizona</u>. The bearings of side lines are <u>NORTH</u> and <u>SOUTH</u> and the bearings of the end lines are <u>EAST</u> and <u>WEST</u>. Distances in feet between claim corners are 330 feet for end lines and 660 for side lines.

### LOCATION NOTICE FOR MILL SITE CLAIM

NOTICE IS HEREBY GIVEN that the RCMS-668 mill site claim

has been located by:

Rosemont Copper Company 5255 East Williams Circle Suite 1065 Tucson, Arizona 85711

BLM Date Stamp	PHOENIX, ARIZONA	2019 OCT 17 A 11: 30	RECEIVED BLM AZ STATE OFFICE
----------------------	------------------	----------------------	---------------------------------

D

10

-

S

0

The general course of this claim is <u>SOUTH TO NORTH</u> and it is situated in the Rosemont Mining District in <u>Pima</u> County, Arizona. This claim is <u>660</u> feet in length and <u>330</u> feet in width, comprising approximately 5 acres. This claim is marked by five monuments, one at each corner and one at the location monument of each claim.

The location monument on which this notice is posted is situated within:

Section <u>30</u>, Township <u>18 SOUTH</u>, Range <u>16 EAST</u>, Gila & Salt River Meridian, Pima County, Arizona and this claim encompasses portions of the following quarter section(s): <u>THE NE 1/4 OF SECTION 30</u>, <u>T18S</u>, <u>R16E</u>, Gila & Salt River Meridian, Pima County, Arizona.

The location monument is set inside the <u>SOUTHEAST</u> corner of the claim, approximately 1 foot <u>WEST</u> of the <u>EAST</u> line of the claim and 1 foot <u>NORTH</u> of the <u>SOUTH</u> line of the claim.


The locality of this claim with reference to some natural object or permanent monument and additional information (if any) concerning its locality are as follows:

The SOUTHEAST CORNER of the claim is located 1997 feet South and 5596 feet West from the Southwest Corner of Section 21, T18S, R16E, Gila & Salt River Meridian, Pima County, Arizona.

The undersigned, as agent for and on behalf of the locator, claims the ground as described above and as set forth on the attached claim map. This mill site claim is not intended to encroach on any private fee property or federal land that is not open for location. This mill site claim has been located for the purpose of appropriating nonmineral land (if any) that may lie within the boundaries of the underlying lode claim(s). This mill site claim is not intended as an abandonment of the underlying lode claim(s).

DATED AND POSTED on the ground this  $12^{th}$  day of <u>SEPT</u>, 2019.

BY: JOEL KARTCHNER for les AGENT: Darling Geomatics



MILL SITE MAP

- 1. The above map depicts the <u>RCMS-668</u> mill site claim, which is located in Section(s) <u>30</u>, Township <u>18 SOUTH</u>, Range <u>16 EAST</u>, Gila & Salt River Meridian, Pima County, Arizona.
- 2. The type of corner and location monuments used are as follows: <u>2"X2"X5' WOOD POSTS</u>.
- 3. <u>The SOUTHEAST CORNER of the claim is located 1997 feet South and 5596 feet West from the Southwest</u> <u>Corner of Section 21, T18S, R16E, Gila & Salt River Meridian, Pima County, Arizona</u>. The bearings of side lines are <u>NORTH</u> and <u>SOUTH</u> and the bearings of the end lines are <u>EAST</u> and <u>WEST</u>. Distances in feet between claim corners are 330 feet for end lines and 660 for side lines.

#### LOCATION NOTICE FOR MILL SITE CLAIM

NOTICE IS HEREBY GIVEN that the RCMS-669 mill site claim

has been located by:

Rosemont Copper Company 5255 East Williams Circle Suite 1065 Tucson, Arizona 85711

BLM Date Stamp	PHOENIX	1130 CT 1	BLM AZ STI
Stamp	(, ARIZONA	7 A II: 31	ATE OFFICE

AN

0

45

11

00

The general course of this claim is <u>NORTH TO SOUTH</u> and it is situated in the Rosemont Mining District in <u>Pima</u> County, Arizona. This claim is <u>660</u> feet in length and <u>330</u> feet in width, comprising approximately 5 acres. This claim is marked by five monuments, one at each corner and one at the location monument of each claim.

The location monument on which this notice is posted is situated within:

Section <u>30</u>, Township <u>18 SOUTH</u>, Range <u>16 EAST</u>, Gila & Salt River Meridian, Pima County, Arizona and this claim encompasses portions of the following quarter section(s): <u>THE NE 1/4 OF SECTION 30</u>, <u>T18S</u>, <u>R16E</u>, Gila & Salt River Meridian, Pima County, Arizona.

The location monument is set inside the <u>NORTHWEST</u> corner of the claim, approximately 1 foot <u>EAST</u> of the <u>WEST</u> line of the claim and 1 foot <u>SOUTH</u> of the <u>NORTH</u> line of the claim.

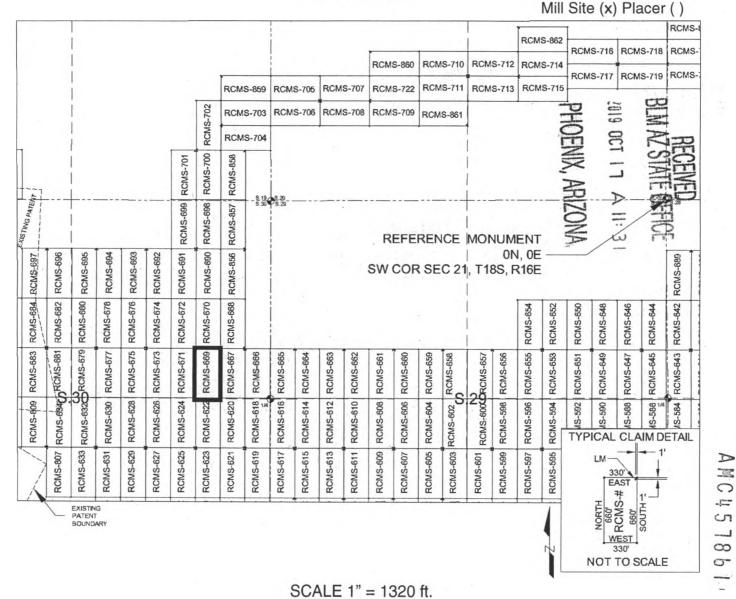
The locality of this claim with reference to some natural object or permanent monument and additional information (if any) concerning its locality are as follows:

The NORTHWEST CORNER of the claim is located 1997 feet South and 6256 feet West from the Southwest Corner of Section 21, T18S, R16E, Gila & Salt River Meridian, Pima County, Arizona.

The undersigned, as agent for and on behalf of the locator, claims the ground as described above and as set forth on the attached claim map. This mill site claim is not intended to encroach on any private fee property or federal land that is not open for location. This mill site claim has been located for the purpose of appropriating nonmineral land (if any) that may lie within the boundaries of the underlying lode claim(s). This mill site claim is not intended as an abandonment of the underlying lode claim(s).

DATED AND POSTED on the ground this  $19^{Th}$  day of 5EPT, 2019.

BY: JOEL KARTCHNER AGENT: Darling Geomatics



MILL SITE MAP

1. The above map depicts the <u>RCMS-669</u> mill site claim, which is located in Section(s) <u>30</u>, Township <u>18 SOUTH</u>, Range <u>16 EAST</u>, Gila & Salt River Meridian, Pima County, Arizona.

- 2. The type of corner and location monuments used are as follows: <u>2"X2"X5' WOOD POSTS</u>.
- 3. <u>The NORTHWEST CORNER of the claim is located 1997 feet South and 6256 feet West from the Southwest Corner of Section 21, T18S, R16E, Gila & Salt River Meridian, Pima County, Arizona</u>. The bearings of side lines are <u>NORTH</u> and <u>SOUTH</u> and the bearings of the end lines are <u>EAST</u> and <u>WEST</u>. Distances in feet between claim corners are 330 feet for end lines and 660 for side lines.

## LOCATION NOTICE FOR MILL SITE CLAIM

NOTICE IS HEREBY GIVEN that the RCMS-670 mill site claim

has been located by:

Rosemont Copper Company 5255 East Williams Circle Suite 1065 Tucson, Arizona 85711

BLM	무	2019	BLN
Date	R	3	RB
	2		SH
Stamp	X,	_	国国
	25		<b>H</b> A
	R	Þ	90
	Ó		H
	5	w	Fri
		(the state of the	
			2 1 10

AMC

-

S

3

The general course of this claim is <u>SOUTH TO NORTH</u> and it is situated in the Rosemont Mining District in <u>Pima</u> County, Arizona. This claim is <u>660</u> feet in length and <u>330</u> feet in width, comprising approximately 5 acres. This claim is marked by five monuments, one at each corner and one at the location monument of each claim.

The location monument on which this notice is posted is situated within:

Section <u>30</u>, Township <u>18 SOUTH</u>, Range <u>16 EAST</u>, Gila & Salt River Meridian, Pima County, Arizona and this claim encompasses portions of the following quarter section(s): <u>THE NE 1/4 OF SECTION 30</u>, <u>T18S</u>, <u>R16E</u>, Gila & Salt River Meridian, Pima County, Arizona.

The location monument is set inside the <u>SOUTHWEST</u> corner of the claim, approximately 1 foot <u>EAST</u> of the <u>WEST</u> line of the claim and 1 foot <u>NORTH</u> of the <u>SOUTH</u> line of the claim.

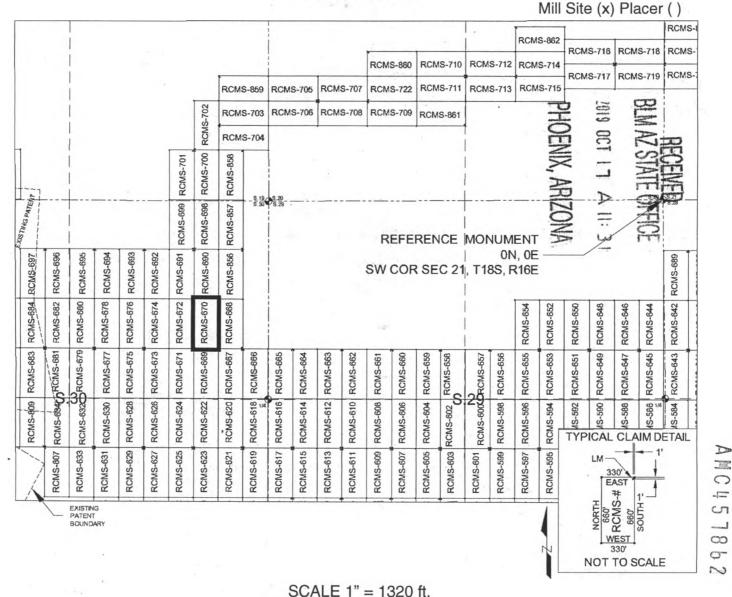
The locality of this claim with reference to some natural object or permanent monument and additional information (if any) concerning its locality are as follows:

The SOUTHWEST CORNER of the claim is located 1997 feet South and 6256 feet West from the Southwest Corner of Section 21, T18S, R16E, Gila & Salt River Meridian, Pima County, Arizona.

The undersigned, as agent for and on behalf of the locator, claims the ground as described above and as set forth on the attached claim map. This mill site claim is not intended to encroach on any private fee property or federal land that is not open for location. This mill site claim has been located for the purpose of appropriating nonmineral land (if any) that may lie within the boundaries of the underlying lode claim(s). This mill site claim is not intended as an abandonment of the underlying lode claim(s).

DATED AND POSTED on the ground this 19th day of SEPT \_\_\_\_\_, 2019.

2/-BY: JOEL KARTCHNER AGENT: Darling Geomatics



D

THE

1-

1

MILL SITE MAP

1. The above map depicts the RCMS-670 mill site claim, which is located in Section(s) 30. Township 18 SOUTH. Range 16 EAST, Gila & Salt River Meridian, Pima County, Arizona.

- 2. The type of corner and location monuments used are as follows: 2"X2"X5' WOOD POSTS.
- 3. The SOUTHWEST CORNER of the claim is located 1997 feet South and 6256 feet West from the Southwest Corner of Section 21, T18S, R16E, Gila & Salt River Meridian, Pima County, Arizona. The bearings of side lines are NORTH and SOUTH and the bearings of the end lines are EAST and WEST. Distances in feet between claim corners are 330 feet for end lines and 660 for side lines.

## LOCATION NOTICE FOR MILL SITE CLAIM

NOTICE IS HEREBY GIVEN that the RCMS-671 mill site claim

has been located by:

Rosemont Copper Company 5255 East Williams Circle Suite 1065 Tucson, Arizona 85711

	BLM Date Stamp	PHOENIX, ARIZON	1019 OCT 17 A 11:	RECEIVED BLM AZ STATE OFFICI
--	----------------------	-----------------	-------------------	---------------------------------

T

30

5

1

The general course of this claim is <u>NORTH TO SOUTH</u> and it is situated in the Rosemont Mining District in <u>Pima</u> County, Arizona. This claim is <u>660</u> feet in length and <u>330</u> feet in width, comprising approximately 5 acres. This claim is marked by five monuments, one at each corner and one at the location monument of each claim.

The location monument on which this notice is posted is situated within:

Section <u>30</u>, Township <u>18 SOUTH</u>, Range <u>16 EAST</u>, Gila & Salt River Meridian, Pima County, Arizona and this claim encompasses portions of the following quarter section(s): <u>THE NE 1/4 OF SECTION 30</u>, <u>T18S</u>, <u>R16E</u>, Gila & Salt River Meridian, Pima County, Arizona.

The location monument is set inside the <u>NORTHEAST</u> corner of the claim, approximately 1 foot <u>WEST</u> of the <u>EAST</u> line of the claim and 1 foot <u>SOUTH</u> of the <u>NORTH</u> line of the claim.

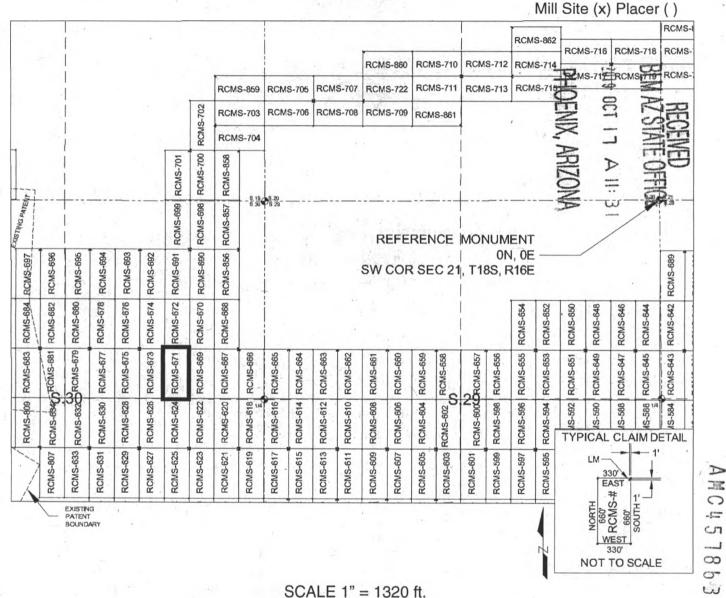
The locality of this claim with reference to some natural object or permanent monument and additional information (if any) concerning its locality are as follows:

The NORTHEAST CORNER of the claim is located 1997 feet South and 6256 feet West from the Southwest Corner of Section 21, T18S, R16E, Gila & Salt River Meridian, Pima County, Arizona.

The undersigned, as agent for and on behalf of the locator, claims the ground as described above and as set forth on the attached claim map. This mill site claim is not intended to encroach on any private fee property or federal land that is not open for location. This mill site claim has been located for the purpose of appropriating nonmineral land (if any) that may lie within the boundaries of the underlying lode claim(s). This mill site claim is not intended as an abandonment of the underlying lode claim(s).

DATED AND POSTED on the ground this  $19^{t}$  day of 5EPT, 2019.

AGENT: Darling Geomatics BY: JOEL KARTCHNER



MILL SITE MAP

- 1. The above map depicts the <u>RCMS-671</u> mill site claim, which is located in Section(s) <u>30</u>, Township <u>18 SOUTH</u>, Range <u>16 EAST</u>, Gila & Salt River Meridian, Pima County, Arizona.
- 2. The type of corner and location monuments used are as follows: 2"X2"X5' WOOD POSTS.
- 3. <u>The NORTHEAST CORNER of the claim is located 1997 feet South and 6256 feet West from the Southwest</u> <u>Corner of Section 21, T18S, R16E, Gila & Salt River Meridian, Pima County, Arizona</u>. The bearings of side lines are <u>NORTH</u> and <u>SOUTH</u> and the bearings of the end lines are <u>EAST</u> and <u>WEST</u>. Distances in feet between claim corners are 330 feet for end lines and 660 for side lines.

## LOCATION NOTICE FOR MILL SITE CLAIM

NOTICE IS HEREBY GIVEN that the RCMS-672 mill site claim

has been located by:

Rosemont Copper Company 5255 East Williams Circle Suite 1065 Tucson, Arizona 85711

BLM Date Stamp	PHOENIX, ARIZONA	JUIS OCT IN A II: 31	RECEIVED BLM AZ STATE OFFICE

AN

10

S

The general course of this claim is <u>SOUTH TO NORTH</u> and it is situated in the Rosemont Mining District in <u>Pima</u> County, Arizona. This claim is <u>660</u> feet in length and <u>330</u> feet in width, comprising approximately 5 acres. This claim is marked by five monuments, one at each corner and one at the location monument of each claim.

The location monument on which this notice is posted is situated within:

Section <u>30</u>, Township <u>18 SOUTH</u>, Range <u>16 EAST</u>, Gila & Salt River Meridian, Pima County, Arizona and this claim encompasses portions of the following quarter section(s): <u>THE NE 1/4 OF SECTION 30</u>, <u>T18S</u>, <u>R16E</u>, Gila & Salt River Meridian, Pima County, Arizona.

The location monument is set inside the <u>SOUTHEAST</u> corner of the claim, approximately 1 foot <u>WEST</u> of the <u>EAST</u> line of the claim and 1 foot <u>NORTH</u> of the <u>SOUTH</u> line of the claim.

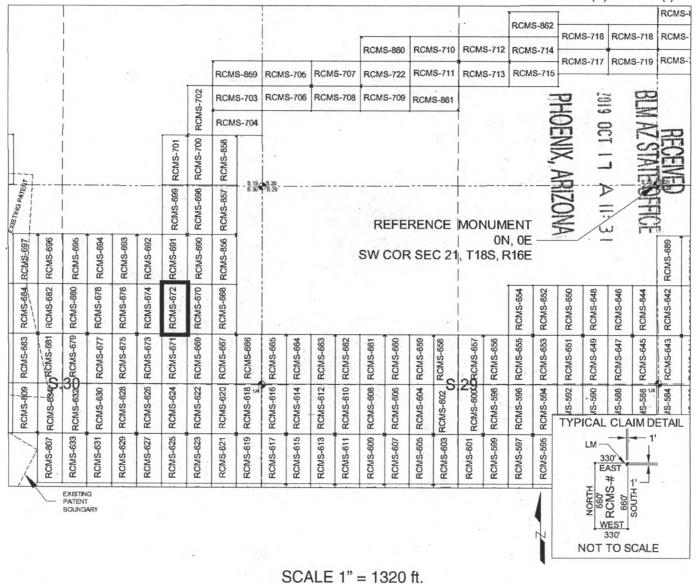
The locality of this claim with reference to some natural object or permanent monument and additional information (if any) concerning its locality are as follows:

The SOUTHEAST CORNER of the claim is located 1997 feet South and 6256 feet West from the Southwest Corner of Section 21, T18S, R16E, Gila & Salt River Meridian, Pima County, Arizona.

The undersigned, as agent for and on behalf of the locator, claims the ground as described above and as set forth on the attached claim map. This mill site claim is not intended to encroach on any private fee property or federal land that is not open for location. This mill site claim has been located for the purpose of appropriating nonmineral land (if any) that may lie within the boundaries of the underlying lode claim(s). This mill site claim is not intended as an abandonment of the underlying lode claim(s).

DATED AND POSTED on the ground this \_\_\_\_\_\_ day of \_\_\_\_\_\_ day of \_\_\_\_\_\_, 2019.

AGENT: Darling Geomatics.



# MILL SITE MAP

 The above map depicts the <u>RCMS-672</u> mill site claim, which is located in Section(s) <u>30</u>, Township <u>18 SOUTH</u>, Range <u>16 EAST</u>, Gila & Salt River Meridian, Pima County, Arizona.

- 2. The type of corner and location monuments used are as follows: <u>2"X2"X5' WOOD POSTS</u>.
- 3. <u>The SOUTHEAST CORNER of the claim is located 1997 feet South and 6256 feet West from the Southwest</u> <u>Corner of Section 21, T18S, R16E, Gila & Salt River Meridian, Pima County, Arizona</u>. The bearings of side lines are <u>NORTH</u> and <u>SOUTH</u> and the bearings of the end lines are <u>EAST</u> and <u>WEST</u>. Distances in feet between claim corners are 330 feet for end lines and 660 for side lines.

C457864

D

305



Mill Site (x) Placer ()

## LOCATION NOTICE FOR MILL SITE CLAIM

NOTICE IS HEREBY GIVEN that the RCMS-673 mill site claim

has been located by:

Rosemont Copper Company 5255 East Williams Circle Suite 1065 Tucson, Arizona 85711

DIM		R	1019	BLM
BLM Date		Ĕ	130	RA
		0		50
Stamp	) ¥	1		NU
		A	D	BB
		2		五
		Z		0
	4	1>	12	11

C C

5

\_

00

ന

The general course of this claim is <u>NORTH TO SOUTH</u> and it is situated in the Rosemont Mining District in <u>Pima</u> County, Arizona. This claim is <u>660</u> feet in length and <u>330</u> feet in width, comprising approximately 5 acres. This claim is marked by five monuments, one at each corner and one at the location monument of each claim.

The location monument on which this notice is posted is situated within:

Section <u>30</u>, Township <u>18 SOUTH</u>, Range <u>16 EAST</u>, Gila & Salt River Meridian, Pima County, Arizona and this claim encompasses portions of the following quarter section(s): <u>THE NE 1/4 OF SECTION 30, T18S, R16E</u>, Gila & Salt River Meridian, Pima County, Arizona.

The location monument is set inside the <u>NORTHWEST</u> corner of the claim, approximately 1 foot <u>EAST</u> of the <u>WEST</u> line of the claim and 1 foot <u>SOUTH</u> of the <u>NORTH</u> line of the claim.


The locality of this claim with reference to some natural object or permanent monument and additional information (if any) concerning its locality are as follows:

The NORTHWEST CORNER of the claim is located 1997 feet South and 6916 feet West from the Southwest Corner of Section 21, T18S, R16E, Gila & Salt River Meridian, Pima County, Arizona.

The undersigned, as agent for and on behalf of the locator, claims the ground as described above and as set forth on the attached claim map. This mill site claim is not intended to encroach on any private fee property or federal land that is not open for location. This mill site claim has been located for the purpose of appropriating nonmineral land (if any) that may lie within the boundaries of the underlying lode claim(s). This mill site claim is not intended as an abandonment of the underlying lode claim(s).

DATED AND POSTED on the ground this day	of SEPT	, 2019.
-----------------------------------------	---------	---------

BY: JOEL KAETCHNER AGENT: Darling Geomatics



T

350

1

MILL SITE MAP

- 1. The above map depicts the RCMS-673 mill site claim, which is located in Section(s) 30. Township 18 SOUTH. Range 16 EAST, Gila & Salt River Meridian, Pima County, Arizona.
- 2. The type of corner and location monuments used are as follows: 2"X2"X5' WOOD POSTS.
- 3. The NORTHWEST CORNER of the claim is located 1997 feet South and 6916 feet West from the Southwest Corner of Section 21, T18S, R16E, Gila & Salt River Meridian, Pima County, Arizona. The bearings of side lines are NORTH and SOUTH and the bearings of the end lines are EAST and WEST. Distances in feet between claim corners are 330 feet for end lines and 660 for side lines.

#### LOCATION NOTICE FOR MILL SITE CLAIM

NOTICE IS HEREBY GIVEN that the RCMS-674 mill site claim

has been located by:

Rosemont Copper Company 5255 East Williams Circle Suite 1065 Tucson, Arizona 85711

	무	201	B
BLM	õ	0	
Date	9	C	<b>N</b> 昭
Stamp	Ś		SO
	-		22
	5	D	E
	2	1	<u> </u>
	9		3
		w	111

A

10

S

The general course of this claim is <u>SOUTH TO NORTH</u> and it is situated in the Rosemont Mining District in <u>Pima</u> County, Arizona. This claim is <u>660</u> feet in length and <u>330</u> feet in width, comprising approximately 5 acres. This claim is marked by five monuments, one at each corner and one at the location monument of each claim.

The location monument on which this notice is posted is situated within:

Section <u>30</u>, Township <u>18 SOUTH</u>, Range <u>16 EAST</u>, Gila & Salt River Meridian, Pima County, Arizona and this claim encompasses portions of the following quarter section(s): <u>THE NE 1/4 OF SECTION 30, T18S, R16E</u>, Gila & Salt River Meridian, Pima County, Arizona.

The location monument is set inside the <u>SOUTHWEST</u> corner of the claim, approximately 1 foot <u>EAST</u> of the <u>WEST</u> line of the claim and 1 foot <u>NORTH</u> of the <u>SOUTH</u> line of the claim.

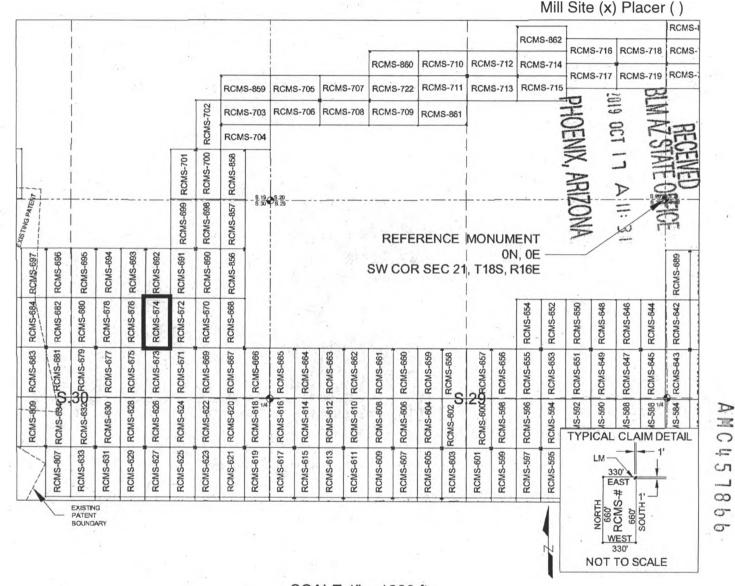
The locality of this claim with reference to some natural object or permanent monument and additional information (if any) concerning its locality are as follows:

The SOUTHWEST CORNER of the claim is located 1997 feet South and 6916 feet West from the Southwest Corner of Section 21, T18S, R16E, Gila & Salt River Meridian, Pima County, Arizona.

The undersigned, as agent for and on behalf of the locator, claims the ground as described above and as set forth on the attached claim map. This mill site claim is not intended to encroach on any private fee property or federal land that is not open for location. This mill site claim has been located for the purpose of appropriating nonmineral land (if any) that may lie within the boundaries of the underlying lode claim(s). This mill site claim is not intended as an abandonment of the underlying lode claim(s).

DATED AND POSTED on the ground this <u>19th</u> day of <u>SEPT</u>, 2019.

BY: JOEL KARTCHNER AGENT: Darling Geomatics



D

- 1

MILL SITE MAP

SCALE 1" = 1320 ft.

- The above map depicts the RCMS-674 mill site claim, which is located in Section(s) 30, Township 18 SOUTH, 1. Range 16 EAST, Gila & Salt River Meridian, Pima County, Arizona.
- 2. The type of corner and location monuments used are as follows: 2"X2"X5' WOOD POSTS.
- The SOUTHWEST CORNER of the claim is located 1997 feet South and 6916 feet West from the Southwest 3. Corner of Section 21, T18S, R16E, Gila & Salt River Meridian, Pima County, Arizona. The bearings of side lines are NORTH and SOUTH and the bearings of the end lines are EAST and WEST. Distances in feet between claim corners are 330 feet for end lines and 660 for side lines.

#### LOCATION NOTICE FOR MILL SITE CLAIM

NOTICE IS HEREBY GIVEN that the RCMS-675 mill site claim

has been located by:

Rosemont Copper Company 5255 East Williams Circle Suite 1065 Tucson, Arizona 85711

BLM		P	2019	<b>P</b>
Date		0	9	
Stamp		E	OCT	NR R
		X,		SIG
		$\geq$		<b>H</b>
		HZ HZ	υ	QU
	4	9		Ħ
		S	-	r f

00

The general course of this claim is <u>NORTH TO SOUTH</u> and it is situated in the Rosemont Mining District in <u>Pima</u> County, Arizona. This claim is <u>660</u> feet in length and <u>330</u> feet in width, comprising approximately 5 acres. This claim is marked by five monuments, one at each corner and one at the location monument of each claim.

The location monument on which this notice is posted is situated within:

Section <u>30</u>, Township <u>18 SOUTH</u>, Range <u>16 EAST</u>, Gila & Salt River Meridian, Pima County, Arizona and this claim encompasses portions of the following quarter section(s): <u>THE NE 1/4 OF SECTION 30</u>, <u>T18S</u>, <u>R16E</u>, Gila & Salt River Meridian, Pima County, Arizona.

The location monument is set inside the <u>NORTHEAST</u> corner of the claim, approximately 1 foot <u>WEST</u> of the <u>EAST</u> line of the claim and 1 foot <u>SOUTH</u> of the <u>NORTH</u> line of the claim.

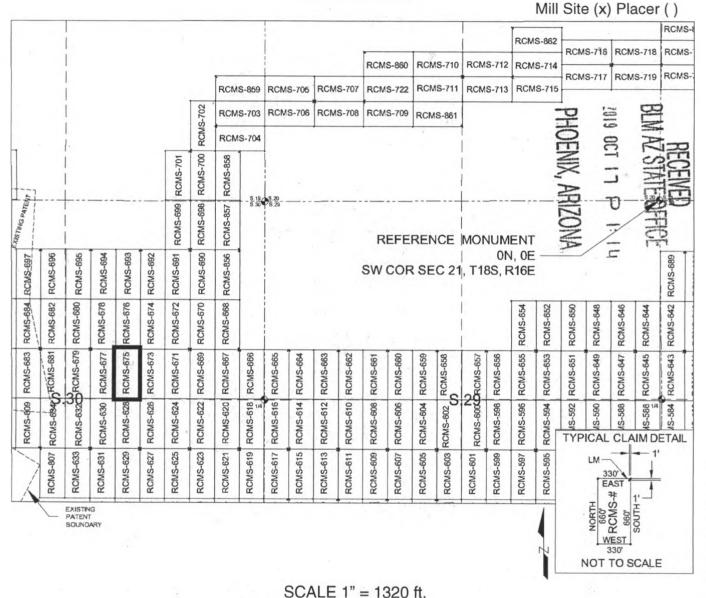
The locality of this claim with reference to some natural object or permanent monument and additional information (if any) concerning its locality are as follows:

The NORTHEAST CORNER of the claim is located 1997 feet South and 6916 feet West from the Southwest Corner of Section 21, T18S, R16E, Gila & Salt River Meridian, Pima County, Arizona.

The undersigned, as agent for and on behalf of the locator, claims the ground as described above and as set forth on the attached claim map. This mill site claim is not intended to encroach on any private fee property or federal land that is not open for location. This mill site claim has been located for the purpose of appropriating nonmineral land (if any) that may lie within the boundaries of the underlying lode claim(s). This mill site claim is not intended as an abandonment of the underlying lode claim(s).

DATED AND POSTED on the ground this  $197^{-1}$  day of 5Fr, 2019.

BY: JOEL KARTCHNER AGENT: Darling Geomatics



MILL SITE MAP

### 1. The above map depicts the <u>RCMS-675</u> mill site claim, which is located in Section(s) <u>30</u>, Township <u>18 SOUTH</u>, Range <u>16 EAST</u>, Gila & Salt River Meridian, Pima County, Arizona.

- 2. The type of corner and location monuments used are as follows: <u>2"X2"X5' WOOD POSTS</u>.
- 3. <u>The NORTHEAST CORNER of the claim is located 1997 feet South and 6916 feet West from the Southwest</u> <u>Corner of Section 21, T18S, R16E, Gila & Salt River Meridian, Pima County, Arizona</u>. The bearings of side lines are <u>NORTH</u> and <u>SOUTH</u> and the bearings of the end lines are <u>EAST</u> and <u>WEST</u>. Distances in feet between claim corners are 330 feet for end lines and 660 for side lines.

MC45786

D

## LOCATION NOTICE FOR MILL SITE CLAIM

NOTICE IS HEREBY GIVEN that the RCMS-676 mill site claim

has been located by:

Rosemont Copper Company 5255 East Williams Circle Suite 1065 Tucson, Arizona 85711

BLM	F	000	
Date	B	001	NH
Stamp	IX, /	_	SIA
	ARIZ	σ	EB
	10		丑
		Ē	řří

AM

04

S

18

000

The general course of this claim is <u>SOUTH TO NORTH</u> and it is situated in the Rosemont Mining District in <u>Pima</u> County, Arizona. This claim is <u>660</u> feet in length and <u>330</u> feet in width, comprising approximately 5 acres. This claim is marked by five monuments, one at each corner and one at the location monument of each claim.

The location monument on which this notice is posted is situated within:

Section <u>30</u>, Township <u>18 SOUTH</u>, Range <u>16 EAST</u>, Gila & Salt River Meridian, Pima County, Arizona and this claim encompasses portions of the following quarter section(s): <u>THE NE 1/4 OF SECTION 30, T18S, R16E</u>, Gila & Salt River Meridian, Pima County, Arizona.

The location monument is set inside the <u>SOUTHEAST</u> corner of the claim, approximately 1 foot <u>WEST</u> of the <u>EAST</u> line of the claim and 1 foot <u>NORTH</u> of the <u>SOUTH</u> line of the claim.

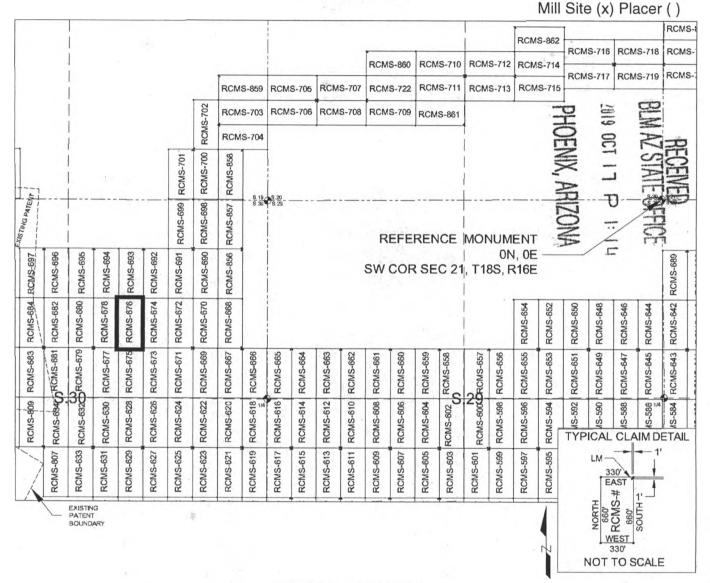
The locality of this claim with reference to some natural object or permanent monument and additional information (if any) concerning its locality are as follows:

The SOUTHEAST CORNER of the claim is located 1997 feet South and 6916 feet West from the Southwest Corner of Section 21, T18S, R16E, Gila & Salt River Meridian, Pima County, Arizona.

The undersigned, as agent for and on behalf of the locator, claims the ground as described above and as set forth on the attached claim map. This mill site claim is not intended to encroach on any private fee property or federal land that is not open for location. This mill site claim has been located for the purpose of appropriating nonmineral land (if any) that may lie within the boundaries of the underlying lode claim(s). This mill site claim is not intended as an abandonment of the underlying lode claim(s).

DATED AND POSTED on the ground this  $19^{Tb}$  day of <u>SEPT</u>, 2019.

By: JOEL KARTCHWER AGENT: Darling Geomatics



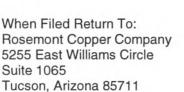
# MILL SITE MAP

SCALE 1" = 1320 ft.

- 1. The above map depicts the <u>RCMS-676</u> mill site claim, which is located in Section(s) <u>30</u>, Township <u>18 SOUTH</u>, Range <u>16 EAST</u>, Gila & Salt River Meridian, Pima County, Arizona.
- 2. The type of corner and location monuments used are as follows: <u>2"X2"X5' WOOD POSTS</u>.
- 3. <u>The SOUTHEAST CORNER of the claim is located 1997 feet South and 6916 feet West from the Southwest</u> <u>Corner of Section 21, T18S, R16E, Gila & Salt River Meridian, Pima County, Arizona</u>. The bearings of side lines are <u>NORTH</u> and <u>SOUTH</u> and the bearings of the end lines are <u>EAST</u> and <u>WEST</u>. Distances in feet between claim corners are 330 feet for end lines and 660 for side lines.

MC457868

D



## LOCATION NOTICE FOR MILL SITE CLAIM

NOTICE IS HEREBY GIVEN that the RCMS-677 mill site claim

has been located by:

Rosemont Copper Company 5255 East Williams Circle Suite 1065 Tucson, Arizona 85711

Date Stamp NIX, ARIZONA		PHOENIX, ARIZONA	2019 OCT IN P 1: 14	RECEIVED BLM AZ STATE OFFICE
----------------------------	--	------------------	---------------------	---------------------------------

D

30

-----

5

98

0

The general course of this claim is <u>NORTH TO SOUTH</u> and it is situated in the Rosemont Mining District in <u>Pima</u> County, Arizona. This claim is <u>660</u> feet in length and <u>330</u> feet in width, comprising approximately 5 acres. This claim is marked by five monuments, one at each corner and one at the location monument of each claim.

The location monument on which this notice is posted is situated within:

Section <u>30</u>, Township <u>18 SOUTH</u>, Range <u>16 EAST</u>, Gila & Salt River Meridian, Pima County, Arizona and this claim encompasses portions of the following quarter section(s): <u>THE NE 1/4 OF SECTION 30, T18S, R16E</u>, Gila & Salt River Meridian, Pima County, Arizona.

The location monument is set inside the <u>NORTHWEST</u> corner of the claim, approximately 1 foot <u>EAST</u> of the <u>WEST</u> line of the claim and 1 foot <u>SOUTH</u> of the <u>NORTH</u> line of the claim.

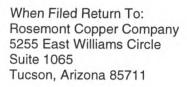
The locality of this claim with reference to some natural object or permanent monument and additional information (if any) concerning its locality are as follows:

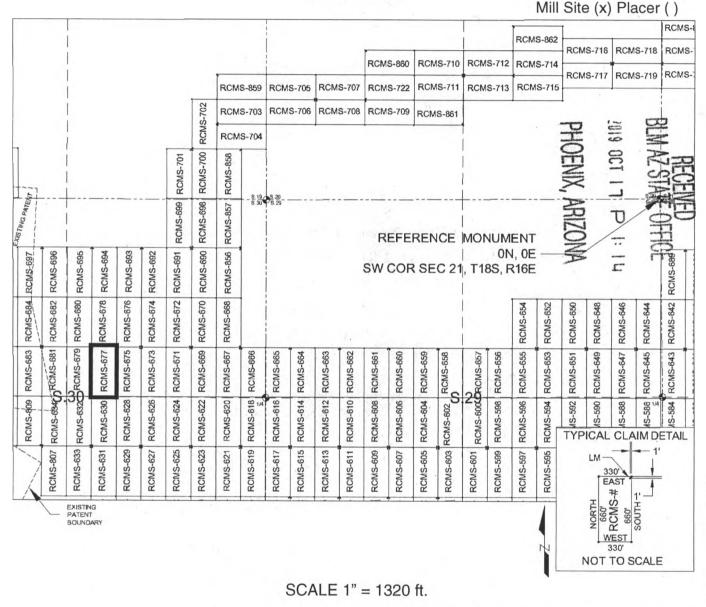
<u>The NORTHWEST CORNER of the claim is located 1997 feet South and 7576 feet West from the Southwest Corner</u> of Section 21, T18S, R16E, Gila & Salt River Meridian, Pima County, Arizona.

The undersigned, as agent for and on behalf of the locator, claims the ground as described above and as set forth on the attached claim map. This mill site claim is not intended to encroach on any private fee property or federal land that is not open for location. This mill site claim has been located for the purpose of appropriating nonmineral land (if any) that may lie within the boundaries of the underlying lode claim(s). This mill site claim is not intended as an abandonment of the underlying lode claim(s).

DATED AND POSTED on the ground this  $19^{tt}$  day of SEPT, 2019.

100 BY: JOEL KARTCHNER AGENT: Darling Geomatics





# MILL SITE MAP

- The above map depicts the <u>RCMS-677</u> mill site claim, which is located in Section(s) <u>30</u>, Township <u>18 SOUTH</u>, Range <u>16 EAST</u>, Gila & Salt River Meridian, Pima County, Arizona.
- 2. The type of corner and location monuments used are as follows: <u>2"X2"X5' WOOD POSTS</u>.
- 3. <u>The NORTHWEST CORNER of the claim is located 1997 feet South and 7576 feet West from the Southwest</u> <u>Corner of Section 21, T18S, R16E, Gila & Salt River Meridian, Pima County, Arizona</u>. The bearings of side lines are <u>NORTH</u> and <u>SOUTH</u> and the bearings of the end lines are <u>EAST</u> and <u>WEST</u>. Distances in feet between claim corners are 330 feet for end lines and 660 for side lines.

D

Tex



#### LOCATION NOTICE FOR MILL SITE CLAIM

NOTICE IS HEREBY GIVEN that the RCMS-678 mill site claim

has been located by:

Rosemont Copper Company 5255 East Williams Circle Suite 1065 Tucson, Arizona 85711

		1-	00
DIAA	H	000	5
BLM	m	8	RID
Date	2		い日
Stamp	X,	-	国际
	HIZ	υ	OF U
	NO.		B
	P	in	2.2.3

D

MC4578

\_

0

The general course of this claim is <u>SOUTH TO NORTH</u> and it is situated in the Rosemont Mining District in <u>Pima</u> County, Arizona. This claim is <u>660</u> feet in length and <u>330</u> feet in width, comprising approximately 5 acres. This claim is marked by five monuments, one at each corner and one at the location monument of each claim.

The location monument on which this notice is posted is situated within:

Section <u>30</u>, Township <u>18 SOUTH</u>, Range <u>16 EAST</u>, Gila & Salt River Meridian, Pima County, Arizona and this claim encompasses portions of the following quarter section(s): <u>THE NE 1/4 OF SECTION 30, T18S, R16E</u>, Gila & Salt River Meridian, Pima County, Arizona.

The location monument is set inside the <u>SOUTHWEST</u> corner of the claim, approximately 1 foot <u>EAST</u> of the <u>WEST</u> line of the claim and 1 foot <u>NORTH</u> of the <u>SOUTH</u> line of the claim.

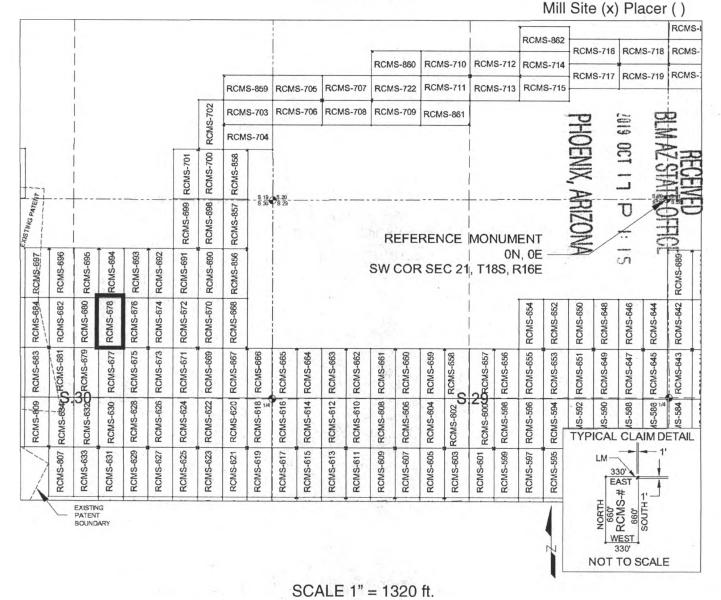
The locality of this claim with reference to some natural object or permanent monument and additional information (if any) concerning its locality are as follows:

The SOUTHWEST CORNER of the claim is located 1997 feet South and 7576 feet West from the Southwest Corner of Section 21, T18S, R16E, Gila & Salt River Meridian, Pima County, Arizona.

The undersigned, as agent for and on behalf of the locator, claims the ground as described above and as set forth on the attached claim map. This mill site claim is not intended to encroach on any private fee property or federal land that is not open for location. This mill site claim has been located for the purpose of appropriating nonmineral land (if any) that may lie within the boundaries of the underlying lode claim(s). This mill site claim is not intended as an abandonment of the underlying lode claim(s).

DATED AND POSTED on the ground this \_\_\_\_\_ day of \_\_\_\_\_ day of \_\_\_\_\_\_, 2019.

BY: JOEL KARTCHNE AGENT: Darling Geomatics



# MILL SITE MAP

1. The above map depicts the <u>RCMS-678</u> mill site claim, which is located in Section(s) <u>30</u>, Township <u>18 SOUTH</u>, Range <u>16 EAST</u>, Gila & Salt River Meridian, Pima County, Arizona.

- 2. The type of corner and location monuments used are as follows: <u>2"X2"X5' WOOD POSTS</u>.
- 3. <u>The SOUTHWEST CORNER of the claim is located 1997 feet South and 7576 feet West from the Southwest</u> <u>Corner of Section 21, T18S, R16E, Gila & Salt River Meridian, Pima County, Arizona</u>. The bearings of side lines are <u>NORTH</u> and <u>SOUTH</u> and the bearings of the end lines are <u>EAST</u> and <u>WEST</u>. Distances in feet between claim corners are 330 feet for end lines and 660 for side lines.

D

## LOCATION NOTICE FOR MILL SITE CLAIM

NOTICE IS HEREBY GIVEN that the RCMS-679 mill site claim

has been located by:

Rosemont Copper Company 5255 East Williams Circle Suite 1065 Tucson, Arizona 85711

BLM Date Stamp	PHOENIX, ARIZO	1 d LI 130 6107	RECEIVED BLM AZ STATE OFFI
	N.	5.57	R

D

300

C 4

S

The general course of this claim is <u>NORTH TO SOUTH</u> and it is situated in the Rosemont Mining District in <u>Pima</u> County, Arizona. This claim is <u>660</u> feet in length and <u>330</u> feet in width, comprising approximately 5 acres. This claim is marked by five monuments, one at each corner and one at the location monument of each claim.

The location monument on which this notice is posted is situated within:

Section <u>30</u>, Township <u>18 SOUTH</u>, Range <u>16 EAST</u>, Gila & Salt River Meridian, Pima County, Arizona and this claim encompasses portions of the following quarter section(s): <u>THE NE 1/4 OF SECTION 30, T18S, R16E</u>, Gila & Salt River Meridian, Pima County, Arizona.

The location monument is set inside the <u>NORTHEAST</u> corner of the claim, approximately 1 foot <u>WEST</u> of the <u>EAST</u> line of the claim and 1 foot <u>SOUTH</u> of the <u>NORTH</u> line of the claim.

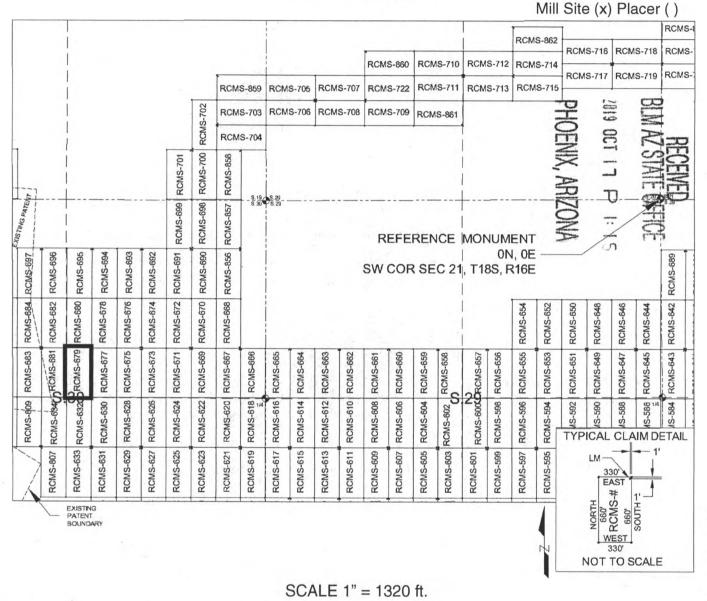
The locality of this claim with reference to some natural object or permanent monument and additional information (if any) concerning its locality are as follows:

The NORTHEAST CORNER of the claim is located 1997 feet South and 7576 feet West from the Southwest Corner of Section 21, T18S, R16E, Gila & Salt River Meridian, Pima County, Arizona.

The undersigned, as agent for and on behalf of the locator, claims the ground as described above and as set forth on the attached claim map. This mill site claim is not intended to encroach on any private fee property or federal land that is not open for location. This mill site claim has been located for the purpose of appropriating nonmineral land (if any) that may lie within the boundaries of the underlying lode claim(s). This mill site claim is not intended as an abandonment of the underlying lode claim(s).

DATED AND POSTED on the ground this 19th day of SEPT , 2019.

By: JOEL KARTCHNER ball



MILL SITE MAP

- 1. The above map depicts the <u>RCMS-679</u> mill site claim, which is located in Section(s) <u>30</u>, Township <u>18 SOUTH</u>, Range <u>16 EAST</u>, Gila & Salt River Meridian, Pima County, Arizona.
- 2. The type of corner and location monuments used are as follows: <u>2"X2"X5' WOOD POSTS</u>.
- 3. <u>The NORTHEAST CORNER of the claim is located 1997 feet South and 7576 feet West from the Southwest</u> <u>Corner of Section 21, T18S, R16E, Gila & Salt River Meridian, Pima County, Arizona</u>. The bearings of side lines are <u>NORTH</u> and <u>SOUTH</u> and the bearings of the end lines are <u>EAST</u> and <u>WEST</u>. Distances in feet between claim corners are 330 feet for end lines and 660 for side lines.

D

TE



#### LOCATION NOTICE FOR MILL SITE CLAIM

NOTICE IS HEREBY GIVEN that the RCMS-680 mill site claim

has been located by:

Rosemont Copper Company 5255 East Williams Circle Suite 1065 Tucson, Arizona 85711

BLM Date Stamp	HOENIX,	019 OCT 1	REO LIN AZ STI
	ARIZONA		ATE OFFICE

D

THE

0

S

8

NO

The general course of this claim is <u>SOUTH TO NORTH</u> and it is situated in the Rosemont Mining District in <u>Pima</u> County, Arizona. This claim is <u>660</u> feet in length and <u>330</u> feet in width, comprising approximately 5 acres. This claim is marked by five monuments, one at each corner and one at the location monument of each claim.

The location monument on which this notice is posted is situated within:

Section <u>30</u>, Township <u>18 SOUTH</u>, Range <u>16 EAST</u>, Gila & Salt River Meridian, Pima County, Arizona and this claim encompasses portions of the following quarter section(s): <u>THE NE 1/4 OF SECTION 30, T18S, R16E</u>, Gila & Salt River Meridian, Pima County, Arizona.

The location monument is set inside the <u>SOUTHEAST</u> corner of the claim, approximately 1 foot <u>WEST</u> of the <u>EAST</u> line of the claim and 1 foot <u>NORTH</u> of the <u>SOUTH</u> line of the claim.

The locality of this claim with reference to some natural object or permanent monument and additional information (if any) concerning its locality are as follows:

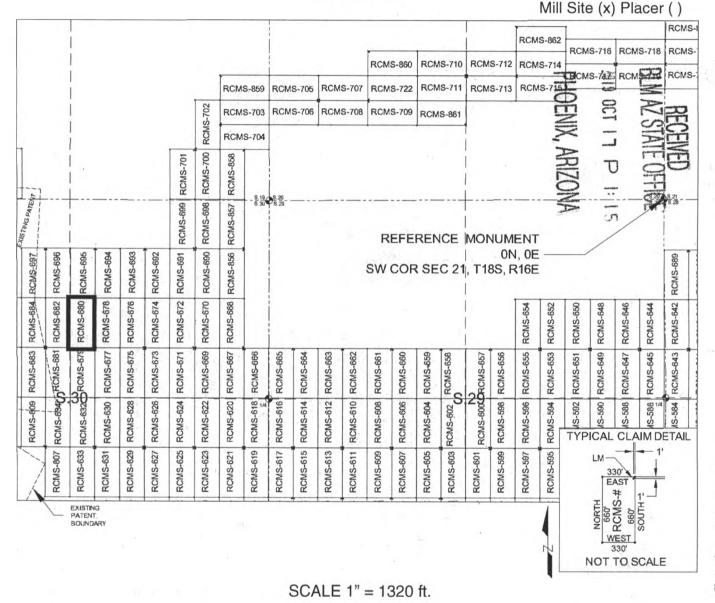
The SOUTHEAST CORNER of the claim is located 1997 feet South and 7576 feet West from the Southwest Corner of Section 21, T18S, R16E, Gila & Salt River Meridian, Pima County, Arizona.

The undersigned, as agent for and on behalf of the locator, claims the ground as described above and as set forth on the attached claim map. This mill site claim is not intended to encroach on any private fee property or federal land that is not open for location. This mill site claim has been located for the purpose of appropriating nonmineral land (if any) that may lie within the boundaries of the underlying lode claim(s). This mill site claim is not intended as an abandonment of the underlying lode claim(s).

DATED AND POSTED on the ground this 19th day of SEPT, 2019.

BY: JOEI KARTCHNER AGENT: Darling Geomatics

1.



MILL SITE MAP

#### The above map depicts the <u>RCMS-680</u> mill site claim, which is located in Section(s) <u>30</u>, Township <u>18 SOUTH</u>, Range <u>16 EAST</u>, Gila & Salt River Meridian, Pima County, Arizona.

2. The type of corner and location monuments used are as follows: 2"X2"X5' WOOD POSTS.

3. <u>The SOUTHEAST CORNER of the claim is located 1997 feet South and 7576 feet West from the Southwest</u> <u>Corner of Section 21, T18S, R16E, Gila & Salt River Meridian, Pima County, Arizona</u>. The bearings of side lines are <u>NORTH</u> and <u>SOUTH</u> and the bearings of the end lines are <u>EAST</u> and <u>WEST</u>. Distances in feet between claim corners are 330 feet for end lines and 660 for side lines.

457872

D

TRE

0

#### LOCATION NOTICE FOR MILL SITE CLAIM

NOTICE IS HEREBY GIVEN that the RCMS-681 mill site claim

has been located by:

Rosemont Copper Company 5255 East Williams Circle Suite 1065 Tucson, Arizona 85711

BLM	ž	919	
Date	Ĕ	130	NB
Stamp			SB
	A	_	NU
	RIZ	υ	GB
	9	-	
	2	-	S.

D

0

5

\_\_\_\_\_1

The general course of this claim is <u>NORTH TO SOUTH</u> and it is situated in the Rosemont Mining District in <u>Pima</u> County, Arizona. This claim is <u>660</u> feet in length and <u>330</u> feet in width, comprising approximately 5 acres. This claim is marked by five monuments, one at each corner and one at the location monument of each claim.

The location monument on which this notice is posted is situated within:

Section <u>30</u>, Township <u>18 SOUTH</u>, Range <u>16 EAST</u>, Gila & Salt River Meridian, Pima County, Arizona and this claim encompasses portions of the following quarter section(s): <u>THE NE 1/4 OF SECTION 30 & THE NW 1/4 OF SECTION</u> <u>30, T18S, R16E</u>, Gila & Salt River Meridian, Pima County, Arizona.

The location monument is set inside the <u>NORTHWEST</u> corner of the claim, approximately 1 foot <u>EAST</u> of the <u>WEST</u> line of the claim and 1 foot <u>SOUTH</u> of the <u>NORTH</u> line of the claim.

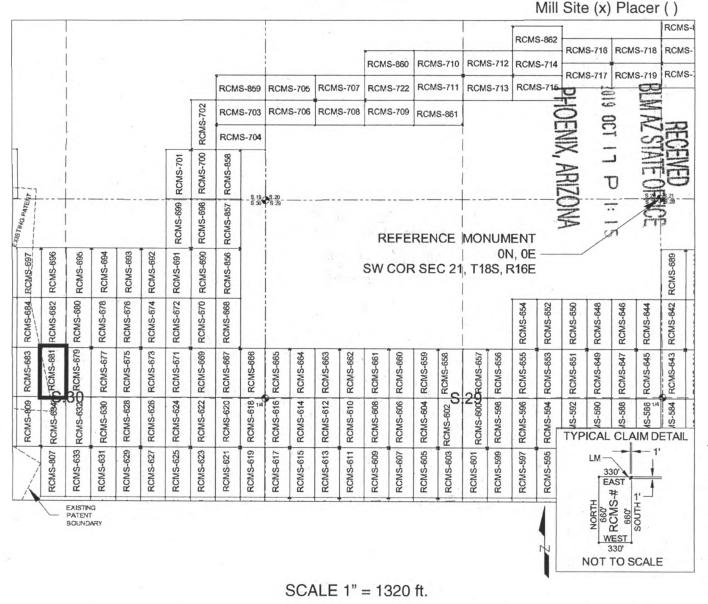
The locality of this claim with reference to some natural object or permanent monument and additional information (if any) concerning its locality are as follows:

The NORTHWEST CORNER of the claim is located 1997 feet South and 8236 feet West from the Southwest Corner of Section 21, T18S, R16E, Gila & Salt River Meridian, Pima County, Arizona.

The undersigned, as agent for and on behalf of the locator, claims the ground as described above and as set forth on the attached claim map. This mill site claim is not intended to encroach on any private fee property or federal land that is not open for location. This mill site claim has been located for the purpose of appropriating nonmineral land (if any) that may lie within the boundaries of the underlying lode claim(s). This mill site claim is not intended as an abandonment of the underlying lode claim(s).

DATED AND POSTED on the ground this <u>19th</u> day of <u>SEPT</u>, 2019.

By: <u>JOEL KARTCHNER</u> AGENT: Darling Geomatics



MILL SITE MAP

- The above map depicts the <u>RCMS-681</u> mill site claim, which is located in Section(s) <u>30</u>, Township <u>18 SOUTH</u>, Range <u>16 EAST</u>, Gila & Salt River Meridian, Pima County, Arizona.
- 2. The type of corner and location monuments used are as follows: <u>2"X2"X5' WOOD POSTS</u>.
- 3. <u>The NORTHWEST CORNER of the claim is located 1997 feet South and 8236 feet West from the Southwest</u> <u>Corner of Section 21, T18S, R16E, Gila & Salt River Meridian, Pima County, Arizona</u>. The bearings of side lines are <u>NORTH</u> and <u>SOUTH</u> and the bearings of the end lines are <u>EAST</u> and <u>WEST</u>. Distances in feet between claim corners are 330 feet for end lines and 660 for side lines.

MC45787

00



## LOCATION NOTICE FOR MILL SITE CLAIM

NOTICE IS HEREBY GIVEN that the RCMS-682 mill site claim

has been located by:

Rosemont Copper Company 5255 East Williams Circle Suite 1065 Tucson, Arizona 85711

	-0	10	B
BLM	J.	819 (	
Date	Y	OCT	NH NH
Stamp	X.	_	<b>XR</b>
	AR	υ	RE
	20		Ť
	S	ī	A

D

N C

1-

The general course of this claim is <u>SOUTH TO NORTH</u> and it is situated in the Rosemont Mining District in <u>Pima</u> County, Arizona. This claim is <u>660</u> feet in length and <u>330</u> feet in width, comprising approximately 5 acres. This claim is marked by five monuments, one at each corner and one at the location monument of each claim.

The location monument on which this notice is posted is situated within:

Section <u>30</u>, Township <u>18 SOUTH</u>, Range <u>16 EAST</u>, Gila & Salt River Meridian, Pima County, Arizona and this claim encompasses portions of the following quarter section(s): <u>THE NE 1/4 OF SECTION 30 & THE NW 1/4 OF SECTION</u> <u>30, T18S, R16E</u>, Gila & Salt River Meridian, Pima County, Arizona.

The location monument is set inside the <u>SOUTHWEST</u> corner of the claim, approximately 1 foot <u>EAST</u> of the <u>WEST</u> line of the claim and 1 foot <u>NORTH</u> of the <u>SOUTH</u> line of the claim.

The locality of this claim with reference to some natural object or permanent monument and additional information (if any) concerning its locality are as follows:

The SOUTHWEST CORNER of the claim is located 1997 feet South and 8236 feet West from the Southwest Corner of Section 21, T18S, R16E, Gila & Salt River Meridian, Pima County, Arizona.

The undersigned, as agent for and on behalf of the locator, claims the ground as described above and as set forth on the attached claim map. This mill site claim is not intended to encroach on any private fee property or federal land that is not open for location. This mill site claim has been located for the purpose of appropriating nonmineral land (if any) that may lie within the boundaries of the underlying lode claim(s). This mill site claim is not intended as an abandonment of the underlying lode claim(s).

DATED AND POSTED on the ground this  $19^{TL}$  day of SEPT, 2019.

By: JOEL ILARTCHNER AGENT: Darling Geomatics

Mill Site (x) Placer () RCMS-RCMS-862 RCMS-716 RCMS-718 RCMS RCMS-710 RCMS-712 **RCMS-860** RCMS-714 RCMS-RCMS-717 RCMS-719 RCMS-707 **RCMS-711** RCMS-715 RCMS-859 RCMS-705 **RCMS-713** RCMS-722 702 **RCMS-703 RCMS-706 RCMS-708 RCMS-709** 1019 RCMS-861 RCMS-RCMS-704 RCMS-700 **RCMS-858** RCMS-701 PATENT S.19 S.20 S.30 S.29 Ū RCMS-698 RCMS-699 RCMS-857 DNIL ... REFERENCE MONUMENT S 0N. 0E RCMS-690 **RCMS-856** RCMS-696 RCMS-695 RCMS-694 RCMS-693 RCMS-692 **RCMS-691** RCMS-697 **RCMS-689** SW COR SEC 21, T18S, R16E RCMS-684 **RCMS-680 RCMS-678** RCMS-676 **RCMS-674** RCMS-672 **RCMS-670 RCMS-668** RCMS-682 RCMS-642 RCMS-654 RCMS-652 RCMS-650 **RCMS-648 RCMS-646** RCMS-644 RCMS-679 RCMS-675 **RCMS-683** RCMS-677 RCMS-673 **RCMS-669** RCMS-671 RCMS-667 RCMS-655 RCMS-653 **RCMS-666** RCMS-600CRCMS-657 **RCMS-651 RCMS-649 RCMS-645 RCMS-643** RCMS-68 **RCMS-665** RCMS-664 **RCMS-663** RCMS-662 **RCMS-660** RCMS-659 RCMS-658 RCMS-656 RCMS-647 RCMS-661 RCMS-632C RCMS-618 AS-586 RCMS-809 RCMS-628 RCMS-622 RCMS-616 RCMS-614 RCMS-612 RCMS-610 **RCMS-608 RCMS-606** AS-592 **RCMS-630** RCMS-626 RCMS-624 RCMS-620 RCMS-604 **AS-590 IS-588** 584 RCMS-602 RCMS-598 RCMS-596 **RCMS-594** Ś RCMS-I TYPICAL CLAIM DETAIL **RCMS-623 RCMS-619 RCMS-615 RCMS-633** RCMS-629 **RCMS-625** RCMS-617 **RCMS-613** RCMS-609 RCMS-631 RCMS-621 **RCMS-611** RCMS-607 RCMS-605 RCMS-603 RCMS-599 RCMS-807 RCMS-627 RCMS-597 **RCMS-595** RCMS-601 LM 330' EAST # RCMS-EXISTING PATENT WEST 330 NOT TO SCALE

# MILL SITE MAP

1. The above map depicts the <u>RCMS-682</u> mill site claim, which is located in Section(s) <u>30</u>, Township <u>18 SOUTH</u>, Range <u>16 EAST</u>, Gila & Salt River Meridian, Pima County, Arizona.

SCALE 1" = 1320 ft.

- 2. The type of corner and location monuments used are as follows: 2"X2"X5' WOOD POSTS.
- 3. <u>The SOUTHWEST CORNER of the claim is located 1997 feet South and 8236 feet West from the Southwest</u> <u>Corner of Section 21, T18S, R16E, Gila & Salt River Meridian, Pima County, Arizona</u>. The bearings of side lines are <u>NORTH</u> and <u>SOUTH</u> and the bearings of the end lines are <u>EAST</u> and <u>WEST</u>. Distances in feet between claim corners are 330 feet for end lines and 660 for side lines.

MC457874

D

#### LOCATION NOTICE FOR MILL SITE CLAIM

NOTICE IS HEREBY GIVEN that the RCMS-683 mill site claim

has been located by:

Rosemont Copper Company 5255 East Williams Circle Suite 1065 Tucson, Arizona 85711

BLM Date Stamp	HOENIX	BIS OCT I	REC ILM AZ ST
Stamp	, ARIZON	Ч Ч Ц	ATE OFFIC
	P	in	(TT)

AN

0

45

00

S

The general course of this claim is <u>NORTH TO SOUTH</u> and it is situated in the Rosemont Mining District in <u>Pima</u> County, Arizona. This claim is <u>660</u> feet in length and <u>330</u> feet in width, comprising approximately 5 acres. This claim is marked by five monuments, one at each corner and one at the location monument of each claim.

The location monument on which this notice is posted is situated within:

Section <u>30</u>, Township <u>18 SOUTH</u>, Range <u>16 EAST</u>, Gila & Salt River Meridian, Pima County, Arizona and this claim encompasses portions of the following quarter section(s): <u>THE SW 1/4 OF SECTION 30 & THE NW 1/4 OF SECTION</u> <u>30, T18S, R16E</u>, Gila & Salt River Meridian, Pima County, Arizona.

The location monument is set inside the <u>NORTHEAST</u> corner of the claim, approximately 1 foot <u>WEST</u> of the <u>EAST</u> line of the claim and 1 foot <u>SOUTH</u> of the <u>NORTH</u> line of the claim.

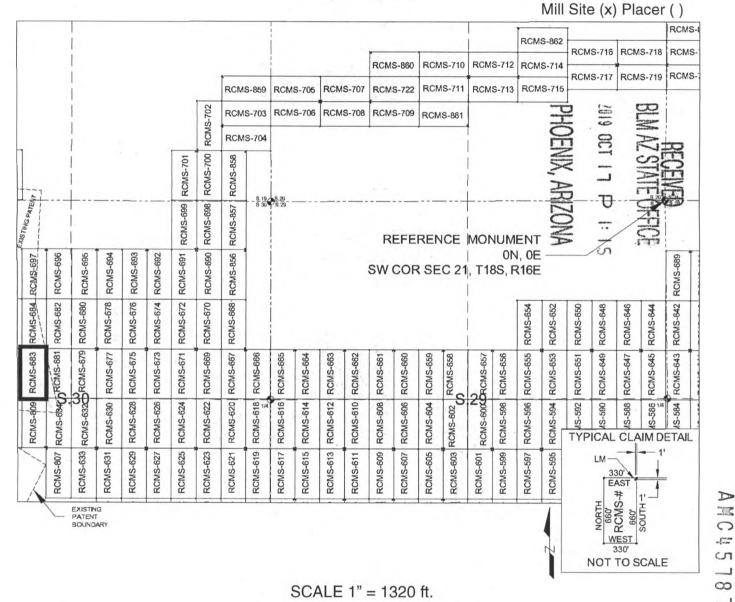
The locality of this claim with reference to some natural object or permanent monument and additional information (if any) concerning its locality are as follows:

The NORTHEAST CORNER of the claim is located 1997 feet South and 8236 feet West from the Southwest Corner of Section 21, T18S, R16E, Gila & Salt River Meridian, Pima County, Arizona.

The undersigned, as agent for and on behalf of the locator, claims the ground as described above and as set forth on the attached claim map. This mill site claim is not intended to encroach on any private fee property or federal land that is not open for location. This mill site claim has been located for the purpose of appropriating nonmineral land (if any) that may lie within the boundaries of the underlying lode claim(s). This mill site claim is not intended as an abandonment of the underlying lode claim(s).

DATED AND POSTED on the ground this  $19^{7^{th}}$  day of SEPT, 2019.

By: JOEL KARTCHNER G AGENT: Darling Geomatics



# **MILL SITE MAP**

1. The above map depicts the RCMS-683 mill site claim, which is located in Section(s) 30, Township 18 SOUTH, Range 16 EAST, Gila & Salt River Meridian, Pima County, Arizona,

\_

\_\_\_\_\_ S

- 2. The type of corner and location monuments used are as follows: 2"X2"X5' WOOD POSTS.
- 3. The NORTHEAST CORNER of the claim is located 1997 feet South and 8236 feet West from the Southwest Corner of Section 21, T18S, R16E, Gila & Salt River Meridian, Pima County, Arizona. The bearings of side lines are NORTH and SOUTH and the bearings of the end lines are EAST and WEST. Distances in feet between claim corners are 330 feet for end lines and 660 for side lines.

# LOCATION NOTICE FOR MILL SITE CLAIM

NOTICE IS HEREBY GIVEN that the <u>RCMS-684</u> mill site claim

has been located by:

Rosemont Copper Company 5255 East Williams Circle Suite 1065 Tucson, Arizona 85711

	무	919	B
BLM	PH PH	OCT	
Date	~		NH NH
Stamp	X, F	Ξ	TAN
	ARIZ	σ	EB
	9		
	5	ī	Fri-

10

СЛ

The general course of this claim is <u>SOUTH TO NORTH</u> and it is situated in the Rosemont Mining District in <u>Pima</u> County, Arizona. This claim is <u>660</u> feet in length and <u>330</u> feet in width, comprising approximately 5 acres. This claim is marked by five monuments, one at each corner and one at the location monument of each claim.

The location monument on which this notice is posted is situated within:

Section <u>30</u>, Township <u>18 SOUTH</u>, Range <u>16 EAST</u>, Gila & Salt River Meridian, Pima County, Arizona and this claim encompasses portions of the following quarter section(s): <u>THE NW 1/4 OF SECTION 30, T18S, R16E</u>, Gila & Salt River Meridian, Pima County, Arizona.

The location monument is set inside the <u>SOUTHEAST</u> corner of the claim, approximately 1 foot <u>WEST</u> of the <u>EAST</u> line of the claim and 1 foot <u>NORTH</u> of the <u>SOUTH</u> line of the claim.

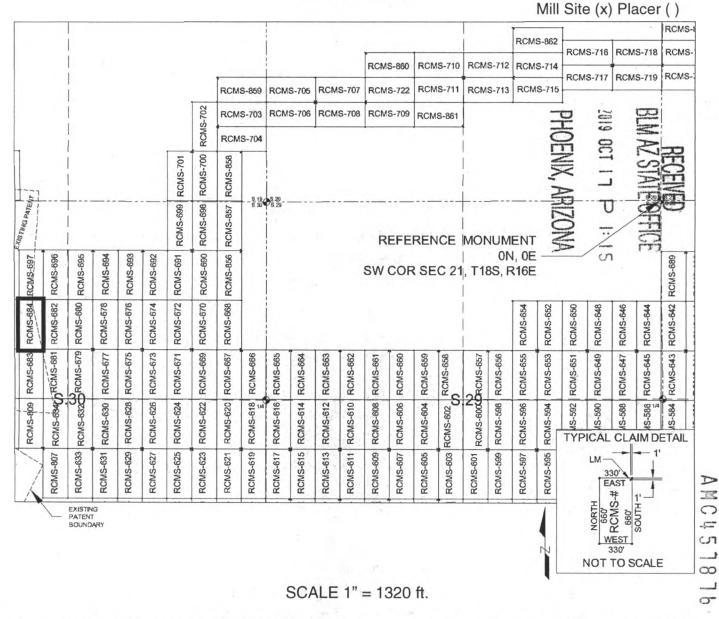
The locality of this claim with reference to some natural object or permanent monument and additional information (if any) concerning its locality are as follows:

The SOUTHEAST CORNER of the claim is located 1997 feet South and 8236 feet West from the Southwest Corner of Section 21, T18S, R16E, Gila & Salt River Meridian, Pima County, Arizona.

The undersigned, as agent for and on behalf of the locator, claims the ground as described above and as set forth on the attached claim map. This mill site claim is not intended to encroach on any private fee property or federal land that  $\frac{1}{c^2}$  is not open for location. This mill site claim has been located for the purpose of appropriating nonmineral land (if any) that may lie within the boundaries of the underlying lode claim(s). This mill site claim is not intended as an abandonment of the underlying lode claim(s).

DATED AND POSTED on the ground this <u>19</u> day of <u>SEPT</u>, 2019.

KARTCHNER BY: JOEL **AGENT: Darling Geomatics** 



MILL SITE MAP

- 1. The above map depicts the <u>RCMS-684</u> mill site claim, which is located in Section(s) <u>30</u>, Township <u>18 SOUTH</u>, Range <u>16 EAST</u>, Gila & Salt River Meridian, Pima County, Arizona.
- 2. The type of corner and location monuments used are as follows: <u>2"X2"X5' WOOD POSTS</u>.
- 3. <u>The SOUTHEAST CORNER of the claim is located 1997 feet South and 8236 feet West from the Southwest</u> <u>Corner of Section 21, T18S, R16E, Gila & Salt River Meridian, Pima County, Arizona</u>. The bearings of side lines are <u>NORTH</u> and <u>SOUTH</u> and the bearings of the end lines are <u>EAST</u> and <u>WEST</u>. Distances in feet between claim corners are 330 feet for end lines and 660 for side lines.

# LOCATION NOTICE FOR MILL SITE CLAIM

NOTICE IS HEREBY GIVEN that the RCMS-685 mill site claim

has been located by:

**Rosemont Copper Company** 5255 East Williams Circle Suite 1065 Tucson, Arizona 85711

BLM Date Stamp	PHOENIX, ARIZONA	111 D I: 130 010	BLM AZ STATE OFFICE

00

The general course of this claim is NORTH TO SOUTH and it is situated in the Rosemont Mining District in Pima County, Arizona. This claim is 660 feet in length and 330 feet in width, comprising approximately 5 acres. This claim is marked by five monuments, one at each corner and one at the location monument of each claim.

The location monument on which this notice is posted is situated within:

Section 28, Township 18 SOUTH, Range 16 EAST, Gila & Salt River Meridian, Pima County, Arizona and this claim encompasses portions of the following quarter section(s): THE NW 1/4 OF SECTION 28, T18S, R16E, Gila & Salt River Meridian, Pima County, Arizona.

The location monument is set inside the NORTHEAST corner of the claim, approximately 1 foot WEST of the EAST line of the claim and 1 foot SOUTH of the NORTH line of the claim.

D The locality of this claim with reference to some natural object or permanent monument and additional information SEC (if any) concerning its locality are as follows: 0

. C..... The NORTHEAST CORNER of the claim is located 677 feet South and 1664 feet East from the Southwest Corner of Section 21, T18S, R16E, Gila & Salt River Meridian, Pima County, Arizona.

The undersigned, as agent for and on behalf of the locator, claims the ground as described above and as set forth onthe attached claim map. This mill site claim is not intended to encroach on any private fee property or federal land that is not open for location. This mill site claim has been located for the purpose of appropriating nonmineral land (if any) that may lie within the boundaries of the underlying lode claim(s). This mill site claim is not intended as an abandonment of the underlying lode claim(s).

26 day of September, 2019. By: boo Trujub DATED AND POSTED on the ground this

	Ľ.		L.	S. 19,	\$.20 \$.29		-							_			1			S.20	S.21		Pla		
	RCMS-699	RCMS-698	RCMS-857	<u>5.30</u>	<b>\$</b> 29				R	EFE	REN	ICE						/	/	ST	S.28				
RCMS-693 RCMS-692	RCMS-691	RCMS-690	RCMS-856						sw	COF	RSE	C 21	  , T1  		N, OE R16E						RCMS-689	RCMS-688	RCMS-687	RCMS-686	RCMS-685
RCMS-676 RCMS-674	RCMS-672	RCMS-670	RCMS-668			EXISTIN PATEN DUNDAR									RCMS-654	RCMS-652	RCMS-650	RCMS-648	RCMS-646	RCMS-644	RCMS-642	RCMS-640	RCMS-638	RCMS-636	RCMS-635
RCMS-675 RCMS-673	RCMS-671	RCMS-669	RCMS-667	RCMS-666	RCMS-665	RCMS-664	RCMS-663	RCMS-662	RCMS-661	RCMS-660	RCMS-659	2 RCMS-658	D. CRCMS-657	RCMS-656	RCMS-655	RCMS-653	RCMS-651	RCMS-649	RCMS-647	RCMS-645	RCMS-643	RCMS-641	RCMS-639	RCMS-637	- 0
RCMS-628 RCMS-626	RCMS-624	RCMS-622	RCMS-620	RCMS-618	RCMS-616	RCMS-614	RCMS-612	RCMS-610	RCMS-608	RCMS-606	RCMS-604	RCMS-602	RCMS-600CRCMS-657	RCMS-598	RCMS-596	RCMS-594	RCMS-592	RCMS-590	RCMS-588	RCMS-586	Benel sea	RCMS-582	RCMS-580	MTR	2
RCMS-629 RCMS-627	RCMS-625	RCMS-623	RCMS-621	RCMS-619	RCMS-617	RCMS-615	RCMS-613	RCMS-611	RCMS-609	RCMS-607	RCMS-605	RCMS-603	RCMS-601	RCMS-599	RCMS-597	RCMS-595	RCMS-593	RCMS-591	RCMS-589	-	10000	RCMS-583	RCMS-581	A SIAI	
RCMS-576 RCMS-574	RCMS-572	RCMS-570	RCMS-568	RCMS-566	RCMS-564	RCMS-562	RCMS-560	SRCMS-558	BARCINS-556	RCMS-554	RCMS-552	RCMS-55d	RCMS-548	RCMS-546	RCMS-544	RCMS-542	RCMS-540	RCMS-538	RCMS-536	RCMS-534	RCMS-534 NOVE 191 VRCMS 1853	RCMS-531	0	BLM AZ SIMIE UFFICE	
RCMS-577 RCMS-575	RCMS-573	RCMS-571	RCMS-569	"RCMS-567	SRCMS-565	RCMS-563	RCMS-56	RCMS-559	RCMS-557	RCMS-556	RCMS-553	RCMS-551	RCMS-549	RCMS-547	RCMS-545	RCMS-543	RCMS-541	RCMS-539	RCMS-537	BRCMS-535	RCMS-53	d	-	i'''	T.
RCMS-528 RCMS-526	RCMS-524	RCMS-522	RCMS-520	RCMS-518 MRCMS-567	RCMS-516 88 RCMS-565	RCMS-514	RCMS-512	RCMS-510	RCMS-508	RCMS-506	RCMS-504	RCMS-502	RCMS-500	RCMS-498	RCMS-496	RCMS-494	RCMS-492	RCMS-490	RCMS-488	RCMS-486	TYPI			M DE	TAI
S-527 S-525	S-523	S-521	S-519	S-517	S-515	S-513	S-511	S-509	E	XISTING	G PATEN	π	S-499	S-497	S-495	S-493	S-491	S-489	S-487	S-485		660' H P	ST		

MILL SITE MAP

1. The above map depicts the <u>RCMS-685</u> mill site claim, which is located in Section(s) <u>28</u>, Township <u>18 SOUTH</u>, Range 16 EAST, Gila & Salt River Meridian, Pima County, Arizona.

SCALE 1" = 1320 ft.

1

- 2. The type of corner and location monuments used are as follows: <u>2"X2"X5' WOOD POSTS</u>.
- 3. <u>The NORTHEAST CORNER of the claim is located 677 feet South and 1664 feet East from the Southwest Corner of Section 21, T18S, R16E, Gila & Salt River Meridian, Pima County, Arizona</u>. The bearings of side lines are <u>NORTH</u> and <u>SOUTH</u> and the bearings of the end lines are <u>EAST</u> and <u>WEST</u>. Distances in feet between claim corners are 330 feet for end lines and 660 for side lines.

## LOCATION NOTICE FOR MILL SITE CLAIM

NOTICE IS HEREBY GIVEN that the RCMS-686 mill site claim

has been located by:

Rosemont Copper Company 5255 East Williams Circle Suite 1065 Tucson, Arizona 85711

BLM Date Stamp	PHOENIX, ARIZON/	I d LI 130 610	RECEIVED BLM AZ STATE OFFIC
	. and and	o	1.5.1

The general course of this claim is NORTH TO SOUTH and it is situated in the Rosemont Mining District in Pima County, Arizona. This claim is 660 feet in length and 330 feet in width, comprising approximately 5 acres. This claim is marked by five monuments, one at each corner and one at the location monument of each claim.

The location monument on which this notice is posted is situated within:

Section 28, Township 18 SOUTH, Range 16 EAST, Gila & Salt River Meridian, Pima County, Arizona and this claim encompasses portions of the following quarter section(s): THE NW 1/4 OF SECTION 28, T18S, R16E, Gila & Salt River Meridian, Pima County, Arizona.

The location monument is set inside the NORTHWEST corner of the claim, approximately 1 foot EAST of the WEST line of the claim and 1 foot SOUTH of the NORTH line of the claim.

The locality of this claim with reference to some natural object or permanent monument and additional information (if any) concerning its locality are as follows:

The NORTHWEST CORNER of the claim is located 677 feet South and 1004 feet East from the Southwest Corner of Section 21, T18S, R16E, Gila & Salt River Meridian, Pima County, Arizona.

The undersigned, as agent for and on behalf of the locator, claims the ground as described above and as set forth on the attached claim map. This mill site claim is not intended to encroach on any private fee property or federal land that is not open for location. This mill site claim has been located for the purpose of appropriating nonmineral land (if any) that may lie within the boundaries of the underlying lode claim(s). This mill site claim is not intended as an abandonment of the underlying lode claim(s).

DATED AND POSTED on the ground this 26 day of <u>September</u>, 2019. By: <u>Justo Trugitte</u>

		-		L.	5.19	\$.20 \$ 29															S.20	S.21			acer	
		RCMS-699	RCMS-698	RCMS-857	S.30	Y 5 29				R	EFE	REN	ICE						/	/		5.28				
RCMS-693	RCMS-692	RCMS-691	RCMS-690	RCMS-856						SW	COF	RSE	C 21	  , T1		N, OE R16E						RCMS-689	RCMS-688	RCMS-687	RCMS-686	RCMS-685
RCMS-676	RCMS-674	RCMS-672	RCMS-670	RCMS-668			EXISTING PATEN DUNDAR	T						   		RCMS-654	RCMS-652	RCMS-650	RCMS-648	RCMS-646	RCMS-644	RCMS-642	RCMS-640	RCMS-638	RCMS-636	RCMS-635
RCMS-675	RCMS-673	RCMS-671	RCMS-669	RCMS-667	RCMS-666	RCMS-665	RCMS-664	RCMS-663	RCMS-662	RCMS-661	RCMS-660	RCMS-659	RCMS-658	RCMS-657	RCMS-656	RCMS-655	RCMS-653	RCMS-651	RCMS-649	RCMS-647	RCMS-645	RCMS-643	RCMS-641	RCMS-639	RCMS-637	
RCMS-628	RCMS-626	RCMS-624	RCMS-622	RCMS-620	RCMS-618	RCMS-616	RCMS-614	RCMS-612	RCMS-610	RCMS-608	RCMS-606	RCMS-604	RCMS-602 F	RCMS-600CRCMS-657	RCMS-598	RCMS-596	RCMS-594	RCMS-592	RCMS-590	RCMS-588	0		BCN97682	RCMS-580	BINA	
RCMS-629	RCMS-627	RCMS-625	RCMS-623	RCMS-621	RCMS-619	RCMS-617	RCMS-615	RCMS-613	RCMS-611	RCMS-609	RCMS-607	RCMS-605	RCMS-603 RCMS-602	RCMS-601	RCMS-599	RCMS-597	RCMS-595	RCMS-593	RCMS-591	RCMS-589	BGWS787	DRCMS-998	RQMS-582 DBCNS 1092	RCMS-581	Z STATE	RECEIVE
RCMS-576	RCMS-574	RCMS-572	RCMS-570	RCMS-568	RCMS-566	RCMS-564	RCMS-562	RCMS-560 RCMS-613	TERCINS-558	BARCMS-556	RCMS-554	RCMS-552	RCMS-550	RCMS-548	RCMS-546	RCMS-544	RCMS-542	RCMS-540	RCMS-538	RCMS-536	RCWS-574	HONALLIN	Reivis-531	-	OFFICE	8
RCMS-577	RCMS-575	RCMS-573	RCMS-571	RCMS-569	RCMS-567	RCMS-565	RCMS-563	RCMS-56	RCMS-559	RCMS-557	RCMS-556	RCMS-553	RCMS-551	RCMS-549	RCMS-547	RCMS-545	RCMS-543	RCMS-541	RCMS-539	RCMS-537	BRCMS-535	RCMS-533	σ			
RCMS-528	RCMS-526	RCMS-524	RCMS-522	RCMS-520	RCMS-518 000 RCMS-567	RCMS-516 82 RCMS-565	RCMS-514	RCMS-512	RCMS-510	RCMS-508	RCMS-506	RCMS-504	RCMS-502	RCMS-500	RCMS-498	RCMS-496	RCMS-494	RCMS-492	RCMS-490	RCMS-488	C INC	TYPI			IM DE 	TAIL
S-527	S-525	S-523	S-521	S-519	S-517	S-515	S-513	S-511	S-509	E	XISTING	G PATEN	π.	S-499	S-497	S-495	S-493	S-491	S-489	S-487	S-485		EA	ST	1-1	
		-	+	-				-	-				1			-	-		-	-	Z S-485 R		NORTH 860'# 33	ST ,099 ST		

MILL SITE MAP

....

The above map depicts the RCMS-686 mill site claim, which is located in Section(s) 28, Township 18 SOUTH, 1. Range 16 EAST, Gila & Salt River Meridian, Pima County, Arizona.

SCALE 1" = 1320 ft.

2. The type of corner and location monuments used are as follows: 2"X2"X5' WOOD POSTS.

З. The NORTHWEST CORNER of the claim is located 677 feet South and 1004 feet East from the Southwest Corner of Section 21, T18S, R16E, Gila & Salt River Meridian, Pima County, Arizona. The bearings of side lines are NORTH and SOUTH and the bearings of the end lines are EAST and WEST. Distances in feet between claim corners are 330 feet for end lines and 660 for side lines.

#### LOCATION NOTICE FOR MILL SITE CLAIM

NOTICE IS HEREBY GIVEN that the RCMS-687 mill site claim

has been located by:

**Rosemont Copper Company** 5255 East Williams Circle Suite 1065 Tucson, Arizona 85711

DIAA	물	1019	BLW
BLM Date	B	8	NB
Stamp	N		SB
Stamp		_	NE
	ARIZ	σ	EB
	0		土
	5		FA

395

0 5

57

00 \_\_\_\_\_

The general course of this claim is NORTH TO SOUTH and it is situated in the Rosemont Mining District in Pima County, Arizona. This claim is 660 feet in length and 330 feet in width, comprising approximately 5 acres. This claim is marked by five monuments, one at each corner and one at the location monument of each claim.

The location monument on which this notice is posted is situated within:

Section 28, Township 18 SOUTH, Range 16 EAST, Gila & Salt River Meridian, Pima County, Arizona and this claim encompasses portions of the following quarter section(s): THE NW 1/4 OF SECTION 28, T18S, R16E, Gila & Salt River Meridian, Pima County, Arizona.

The location monument is set inside the NORTHEAST corner of the claim, approximately 1 foot WEST of the EAST line of the claim and 1 foot SOUTH of the NORTH line of the claim.

The locality of this claim with reference to some natural object or permanent monument and additional information (if any) concerning its locality are as follows:

The NORTHEAST CORNER of the claim is located 677 feet South and 1004 feet East from the Southwest Corner of Section 21, T18S, R16E, Gila & Salt River Meridian, Pima County, Arizona.

The undersigned, as agent for and on behalf of the locator, claims the ground as described above and as set forth on the attached claim map. This mill site claim is not intended to encroach on any private fee property or federal land that is not open for location. This mill site claim has been located for the purpose of appropriating nonmineral land (if any) that may lie within the boundaries of the underlying lode claim(s). This mill site claim is not intended as an abandonment of the underlying lode claim(s).

DATED AND POSTED on the ground this 26 day of <u>September</u>, 2019. By: <u>June June</u> AGENT: Darling Geomatics

					- 5.19	S.20 S 29															S.20	S.21				
		RCMS-699	RCMS-698	RCMS-857	8.30					R	EFE	REN	ICE						/	/	*	0.20				
RCMS-693	RCMS-692	RCMS-691	RCMS-690	RCMS-856						sw	COF	RSE	C 21	  , T1; 		N, OE R16E						RCMS-689	RCMS-688	RCMS-687	RCMS-686	RCMS-685
RCMS-676	RCMS-674	RCMS-672	RCMS-670	RCMS-668			EXISTING PATEN UNDAR	T -								RCMS-654	RCMS-652	RCMS-650	RCMS-648	RCMS-646	RCMS-644	RCMS-642	RCMS-640	RCMS-638	RCMS-636	RCMS-635
RCMS-675	RCMS-673	RCMS-671	RCMS-669	RCMS-667	RCMS-666	RCMS-665	RCMS-664	RCMS-663	RCMS-662	RCMS-661	RCMS-660	RCMS-659	RCMS-658	DRCMS-657	RCMS-656	RCMS-655	RCMS-653	RCMS-651	RCMS-649	RCMS-647	RCMS-645	RCMS-643	RCMS-641	RCMS-639	RCMS-637	
RCMS-628	RCMS-626	RCMS-624	RCMS-622	RCMS-620	RCMS-618	RCMS-616	RCMS-614	RCMS-612	RCMS-610	RCMS-608	RCMS-606	RCMS-604	RCMS-602 R	RCMS-600CRCMS-667	RCMS-598	RCMS-596	RCMS-594	RCMS-592	RCMS-590	RCMS-588	POMS-586	RCMS-584	FROMS-582	RCMS-580	BIN	
RCMS-629	RCMS-627	RCMS-625	RCMS-623	RCMS-621	RCMS-619	RCMS-617	RCMS-615	RCMS-613	RCMS-611	RCMS-609	RCMS-607	RCMS-605	RCMS-603	RCMS-601	RCMS-599	RCMS-597	RCMS-595	RCMS-593	RCMS-591	RCMS-589	LEANNA .	RCMS-585	<b>Echsley</b>	RCMS-581	AZ STA	AFCH
RCMS-576	RCMS-574	RCMS-572	RCMS-570	RCMS-568	RCMS-566	RCMS-564	RCMS-562	RCMS-560	SRCMS-558	BARCMS-556	RCMS-554	RCMS-552	RCMS-550	RCMS-548	RCMS-546	RCMS-544	RCMS-542	RCMS-540	RCMS-538	RCMS-536	Reverted 1	Relvis-532	Rows-Ser		IE OFFICE	E
RCMS-577	RCMS-575	RCMS-573	RCMS-571	RCMS-569	"RCMS-567	BRCMS-565	RCMS-563	RCMS-56	RCMS-559	RCMS-557	RCMS-556	RCMS-553	RCMS-551	RCMS-549	RCMS-547	RCMS-545	RCMS-543	RCMS-541	RCMS-539	RCMS-537	RCMS-535	RCMS-533	5		-m	н -
RCMS-528	RCMS-526	RCMS-524	RCMS-522	RCMS-520	RCMS-518 MRCMS-567	RCMS-516k	RCMS-514	RCMS-512	RCMS-510	RCMS-508	RCMS-506	RCMS-504	RCMS-502	RCMS-500 <sup>kl</sup>	RCMS-498	RCMS-496	RCMS-494	RCMS-492	RCMS-490	RCMS-488		TYPI			M DE	TA
S-527	S-525	S-523	S-521	S-519	S-517	S-515	S-513	S-511	S-509	E	EXISTING	G PATEN	п	S-499	S-497	S-495	S-493	S-491	S-489	S-487	S-485		660' m	ST		

MILL SITE MAP

## SCALE 1" = 1320 ft.

AMC45

8

10

NOT TO SCALE

- The above map depicts the <u>RCMS-687</u> mill site claim, which is located in Section(s) <u>28</u>, Township <u>18 SOUTH</u>, Range <u>16 EAST</u>, Gila & Salt River Meridian, Pima County, Arizona.
- 2. The type of corner and location monuments used are as follows: <u>2"X2"X5' WOOD POSTS</u>.
- 3. <u>The NORTHEAST CORNER of the claim is located 677 feet South and 1004 feet East from the Southwest Corner of Section 21, T18S, R16E, Gila & Salt River Meridian, Pima County, Arizona</u>. The bearings of side lines are <u>NORTH</u> and <u>SOUTH</u> and the bearings of the end lines are <u>EAST</u> and <u>WEST</u>. Distances in feet between claim corners are 330 feet for end lines and 660 for side lines.

## LOCATION NOTICE FOR MILL SITE CLAIM

NOTICE IS HEREBY GIVEN that the RCMS-688 mill site claim

has been located by:

Rosemont Copper Company 5255 East Williams Circle Suite 1065 Tucson, Arizona 85711

BLM	R	610	No.
Date	巴	OCT	NR
Stamp	×.	_	SIA
	ARI	τ	RE
	10		T
	Ś	-	R

The general course of this claim is NORTH TO SOUTH and it is situated in the Rosemont Mining District in Pima County, Arizona. This claim is 660 feet in length and 330 feet in width, comprising approximately 5 acres. This claim is marked by five monuments, one at each corner and one at the location monument of each claim.

The location monument on which this notice is posted is situated within:

Section 28, Township 18 SOUTH, Range 16 EAST, Gila & Salt River Meridian, Pima County, Arizona and this claim encompasses portions of the following quarter section(s): THE NW 1/4 OF SECTION 28, T18S, R16E, Gila & Salt River Meridian, Pima County, Arizona.

The location monument is set inside the NORTHWEST corner of the claim, approximately 1 foot EAST of the WEST line of the claim and 1 foot SOUTH of the NORTH line of the claim.

The locality of this claim with reference to some natural object or permanent monument and additional information (if any) concerning its locality are as follows:

The NORTHWEST CORNER of the claim is located 677 feet South and 344 feet East from the Southwest Corner of Section 21, T18S, R16E, Gila & Salt River Meridian, Pima County, Arizona.

The undersigned, as agent for and on behalf of the locator, claims the ground as described above and as set forth on the attached claim map. This mill site claim is not intended to encroach on any private fee property or federal land that is not open for location. This mill site claim has been located for the purpose of appropriating nonmineral land (if any) that may lie within the boundaries of the underlying lode claim(s). This mill site claim is not intended as an abandonment of the underlying lode claim(s).

DATED AND POSTED on the ground this 26 day of September, 2019. By: <u>for Taujuk</u> AGENT: Darling Geomatics

0 = S 1 00 00 0

		9 669	698 F	857 F	- <u>\$.19</u> 5.30	\$.20 \$ 29															\$.20 \$ 2	<u>8.21</u> 5.28			· — ·	
		RCMS-699	RCMS-698	RCMS-857						R	EFE	REN	ICE						/	/						
RCMS-693	RCMS-692	RCMS-691	RCMS-690	RCMS-856						sw	COF	R SE	C 21	  , T18 	ON BS, F	N, OE R16E						RCMS-689	RCMS-688	RCMS-687	RCMS-686	RCMS-685
RCMS-676	RCMS-674	RCMS-672	RCMS-670	RCMS-668		1	EXISTING PATEN DUNDAR	T -						 		RCMS-654	RCMS-652	RCMS-650	RCMS-648	RCMS-646	RCMS-644	RCMS-642	RCMS-640	RCMS-638	RCMS-636	RCMS-635
RCMS-675	RCMS-673	RCMS-671	RCMS-669	RCMS-667	RCMS-666	RCMS-665	RCMS-664	RCMS-663	RCMS-662	RCMS-661	RCMS-660	RCMS-659	RCMS-658	RCMS-657	RCMS-656	RCMS-655	RCMS-653	RCMS-651	RCMS-649	RCMS-647	RCMS-645	RCMS-643	RCMS-641	RCMS-639	RCMS-637	
RCMS-628	RCMS-626	RCMS-624	RCMS-622	RCMS-620	RCMS-618	RCMS-616	RCMS-614	RCMS-612	RCMS-610	RCMS-608	RCMS-606	RCMS-604	RCMS-602 R	RCMS-600CRCMS-657	RCMS-598	RCMS-596	RCMS-594	RCMS-592	RCMS-590	RCMS-588	R 1 2 2 2 2 2 2 2 2 2 2 2 2 2 2 2 2 2 2	RCMS-584	RoWS-582	PGW5G80	DIN	4
RCMS-629	RCMS-627	RCMS-625	RCMS-623	RCMS-621	RCMS-619	RCMS-617	RCMS-615	RCMS-613	RCMS-611	RCMS-609	RCMS-607	RCMS-605	RCMS-603	RCMS-601	RCMS-599	RCMS-597	RCMS-595	RCMS-593	RCMS-591	RCMS-589	F-NINov	RCMS-585	Renks-see RcMS-582	RCMS 581	170TAT	DEVEN
RCMS-576	RCMS-574	RCMS-572	RCMS-570	RCMS-568	RCMS-566	RCMS-564	RCMS-562	RCMS-560	TRCMS-558	BARCMS-556	RCMS-554	RCMS-552	RCMS-550	RCMS-548	RCMS-546	RCMS-544	RCMS-542	RCMS-540	RCMS-538	RCMS-536	ENIXOARIZOA	RCMS-532	Richus-Gal	TOULIO - RCMS		3
RCMS-577	RCMS-575	RCMS-573	RCMS-571	RCMS-569	RCMS-567	+ +	RCMS-583	RCMS-56	RCMS-559	RCMS-557	RCMS-556	RCMS-553	RCMS-551	RCMS-549	RCMS-547	RCMS-545	RCMS-543	RCMS-541	RCMS-539	RCMS-537	RCMS-53	RCMS-533	σ-	1 6	1.1	
RCMS-528	RCMS-526	RCMS-524	RCMS-522	RCMS-520	RCMS-518 MRCMS-567	RCMS-516 RbRCMS-565	RCMS-514	RCMS-512	RCMS-510	RCMS-508	RCMS-506	RCMS-504	RCMS-502	RCMS-500	RCMS-498	RCMS-496	RCMS-494	RCMS-492	RCMS-490	RCMS-488	States of the local division of the local di	TYPI	CAL LM		M DE	TAIL
S-527	S-525	S-523	S-521	S-519	S-517	S-515	S-513	S-511	S-509	E	EXISTING	G PATEN	п	S-499	S-497	S-495	S-493	S-491	S-489	S-487	S-485		EA	ST	1	
																					4		HTRON 050 ME 32	<u>ST</u> 30'		

MILL SITE MAP

.....

# SCALE 1" = 1320 ft.

- 1. The above map depicts the <u>RCMS-688</u> mill site claim, which is located in Section(s) <u>28</u>, Township <u>18 SOUTH</u>, Range <u>16 EAST</u>, Gila & Salt River Meridian, Pima County, Arizona.
- 2. The type of corner and location monuments used are as follows: <u>2"X2"X5' WOOD POSTS</u>.
- 3. <u>The NORTHWEST CORNER of the claim is located 677 feet South and 344 feet East from the Southwest</u> <u>Corner of Section 21, T18S, R16E, Gila & Salt River Meridian, Pima County, Arizona</u>. The bearings of side lines are <u>NORTH</u> and <u>SOUTH</u> and the bearings of the end lines are <u>EAST</u> and <u>WEST</u>. Distances in feet between claim corners are 330 feet for end lines and 660 for side lines.

## LOCATION NOTICE FOR MILL SITE CLAIM

NOTICE IS HEREBY GIVEN that the RCMS-689 mill site claim

has been located by:

Rosemont Copper Company 5255 East Williams Circle Suite 1065 Tucson, Arizona 85711

	못	2819	MIQ
BLM	OE	00	RB
Date			522
Stamp	A	_	NE
	R	υ	GE
	0		-13
	A		R
		J	<b>B</b>

D THE

0 -1-

S

\_\_\_\_\_ 00

00

The general course of this claim is NORTH TO SOUTH and it is situated in the Rosemont Mining District in Pima County, Arizona. This claim is 660 feet in length and 330 feet in width, comprising approximately 5 acres. This claim is marked by five monuments, one at each corner and one at the location monument of each claim.

The location monument on which this notice is posted is situated within:

Section 28, Township 18 SOUTH, Range 16 EAST, Gila & Salt River Meridian, Pima County, Arizona and this claim encompasses portions of the following quarter section(s): THE NW 1/4 OF SECTION 28 & THE NE 1/4 OF SECTION 29, T18S, R16E, Gila & Salt River Meridian, Pima County, Arizona.

The location monument is set inside the NORTHEAST corner of the claim, approximately 1 foot WEST of the EAST line of the claim and 1 foot SOUTH of the NORTH line of the claim.

The locality of this claim with reference to some natural object or permanent monument and additional information (if any) concerning its locality are as follows:

The NORTHEAST CORNER of the claim is located 677 feet South and 344 feet East from the Southwest Corner of Section 21, T18S, R16E, Gila & Salt River Meridian, Pima County, Arizona.

The undersigned, as agent for and on behalf of the locator, claims the ground as described above and as set forth on the attached claim map. This mill site claim is not intended to encroach on any private fee property or federal land that is not open for location. This mill site claim has been located for the purpose of appropriating nonmineral land (if any) that may lie within the boundaries of the underlying lode claim(s). This mill site claim is not intended as an abandonment of the underlying lode claim(s).

DATED AND POSTED on the ground this 26 day of <u>September</u>, 2019. By: <u>Darling Geometrics</u>

INT: Daring Georgatics

												0111							I	Mill	Site	(x)	Pla	cer	()
	RCMS-699	RCMS-698 F	RCMS-857 F	- <u>S. 11</u> S. 3	\$ 20 \$ 29-				R	EFE	REN	ICE	MOI					. /	/	5.22	S.21 S.28				
RCMS-693 RCMS-692	RCMS-691	RCMS-690	RCMS-856						sw	COF	RSE	C 21	  , T1 		N, OE R16E						RCMS-689	RCMS-688	RCMS-687	RCMS-686	RCMS-685
RCMS-676 RCMS-674	RCMS-672	RCMS-670	RCMS-668		1	EXISTING PATEN DUNDAR	Т						l I		RCMS-654	RCMS-652	RCMS-650	RCMS-648	RCMS-646	RCMS-644	RCMS-642	RCMS-640	RCMS-638	RCMS-636	RCMS-635
RCMS-675 RCMS-673	RCMS-671	RCMS-669	RCMS-667	RCMS-666	RCMS-665	RCMS-664	RCMS-663	RCMS-662	RCMS-661	RCMS-660	RCMS-659	RCMS-658	CRCMS-657	RCMS-656	RCMS-655	RCMS-653	RCMS-651	RCMS-649	RCMS-647	RCMS-645	RCMS-643	RCMS-641	RCMS-639	RCMS-637	
RCMS-628 RCMS-626	RCMS-624	RCMS-622	RCMS-620	RCMS-618	RCMS-616	RCMS-614	RCMS-612	RCMS-610	RCMS-608	RCMS-606	RCMS-604	RCMS-602	RCMS-6000	RCMS-598	RCMS-596	RCMS-594	RCMS-592	RCMS-590	RCMS-588	PCNS-586	TANIS OF	BCMS-582	RCMS-580	BLWA	
RCMS-629 RCMS-627	RCMS-625	RCMS-623	RCMS-621	RCMS-619	RCMS-617	RCMS-615	RCMS-613	RCMS-611	RCMS-609	RCMS-607	RCMS-605	RCMS-603	RCMS-601	RCMS-599	RCMS-597	RCMS-595	RCMS-593	RCMS-591	RCMS-589	RCMS-587	HCM6A88	RGMS-583 BCMS-582	RCMS-581	ZSTATE	RECEIVE
RCMS-576 RCMS-574	RCMS-572	RCMS-570	RCMS-568	RCMS-566	RCMS-564	RCMS-562	RCMS-56p	TRCMS-558	BRCMS-556	RCMS-564	RCMS-552	RCMS-550	RCMS-548	RCMS-546	RCMS-544	RCMS-542	RCMS-540	RCMS-538	RCMS-536	RCMS-534	VHON ALLED	RCMS-531		<b>IE OFFICE</b>	9
RCMS-577 RCMS-575	RCMS-573	RCMS-571	RCMS-569	RCMS-567	RCMS-565	RCMS-563	RCMS-561	RCMS-559	RCMS-557	RCMS-556	RCMS-553	RCMS-551	RCMS-549	RCMS-547	RCMS-545	RCMS-543	RCMS-541	RCMS-539	RCMS-537	RCMS-535	RCMS-533	0			
RCMS-528 RCMS-526	RCMS-524	RCMS-522	RCMS-520	RCMS-518 MRCMS-567	RCMS-516 82 RCMS-565	RCMS-514	RCMS-512	RCMS-510	RCMS-508	RCMS-506	RCMS-504	RCMS-502	RCMS-500	RCMS-498	RCMS-496	RCMS-494	RCMS-492	RCMS-490	RCMS-488	O Parts	TYPI			M DE	TAIL
S-527 S-525	S-523	S-521	S-519	S-517	S-515	S-513	S-511	S-509	E	EXISTING	G PATEN	п	S-499	S-497	S-495	S-493	S-491	S-489	S-487	S-485		EAS	ST		
<u>.</u>	- S	- S	- S	<u></u>	<u>.</u>	5.	<u></u>						4 T	N N	S.4	S	S.4	S-4	S-4	ZS		D NORTH 32 L 32 L 32 L 33 L 33 L 34 L 360'-#	0'		

MILL SITE MAP

## SCALE 1" = 1320 ft.

- 1. The above map depicts the <u>RCMS-689</u> mill site claim, which is located in Section(s) <u>28 & 29</u>, Township <u>18 SOUTH</u>, Range <u>16 EAST</u>, Gila & Salt River Meridian, Pima County, Arizona.
- 2. The type of corner and location monuments used are as follows: <u>2"X2"X5' WOOD POSTS</u>.
- 3. <u>The NORTHEAST CORNER of the claim is located 677 feet South and 344 feet East from the Southwest</u> <u>Corner of Section 21, T18S, R16E, Gila & Salt River Meridian, Pima County, Arizona</u>. The bearings of side lines are <u>NORTH</u> and <u>SOUTH</u> and the bearings of the end lines are <u>EAST</u> and <u>WEST</u>. Distances in feet between claim corners are 330 feet for end lines and 660 for side lines.

115788

-



## LOCATION NOTICE FOR MILL SITE CLAIM

NOTICE IS HEREBY GIVEN that the RCMS-690 mill site claim

has been located by:

Rosemont Copper Company 5255 East Williams Circle Suite 1065 Tucson, Arizona 85711

BLM	R	9 9	
Date	四	CT	び現
Stamp	X,	_	TAI
	ARI	υ	<b>BB</b>
	10		픷
	5		<b>F</b> T

The general course of this claim is <u>NORTH TO SOUTH</u> and it is situated in the Rosemont Mining District in <u>Pima</u> County, Arizona. This claim is <u>660</u> feet in length and <u>330</u> feet in width, comprising approximately 5 acres. This claim is marked by five monuments, one at each corner and one at the location monument of each claim.

The location monument on which this notice is posted is situated within:

Section <u>30</u>, Township <u>18 SOUTH</u>, Range <u>16 EAST</u>, Gila & Salt River Meridian, Pima County, Arizona and this claim encompasses portions of the following quarter section(s): <u>THE NE 1/4 OF SECTION 30, T18S, R16E</u>, Gila & Salt River Meridian, Pima County, Arizona.

The location monument is set inside the <u>NORTHWEST</u> corner of the claim, approximately 1 foot <u>EAST</u> of the <u>WEST</u> line of the claim and 1 foot <u>SOUTH</u> of the <u>NORTH</u> line of the claim.

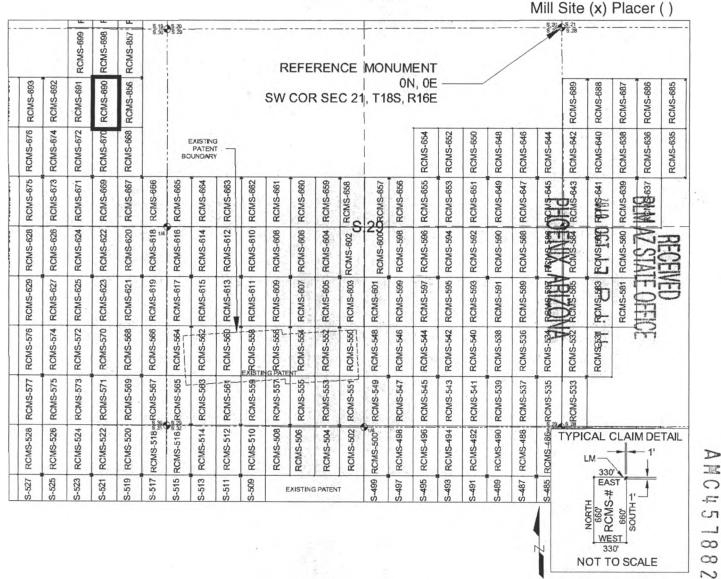
The locality of this claim with reference to some natural object or permanent monument and additional information (if any) concerning its locality are as follows:

The NORTHWEST CORNER of the claim is located 677 feet South and 6256 feet West from the Southwest Corner of Section 21, T18S, R16E, Gila & Salt River Meridian, Pima County, Arizona.

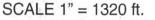
The undersigned, as agent for and on behalf of the locator, claims the ground as described above and as set forth on  $\sum_{i=1}^{\infty}$  the attached claim map. This mill site claim is not intended to encroach on any private fee property or federal land that  $\sum_{i=1}^{\infty}$  is not open for location. This mill site claim has been located for the purpose of appropriating nonmineral land (if any) that may lie within the boundaries of the underlying lode claim(s). This mill site claim is not intended as an abandonment of the underlying lode claim(s).

DATED AND POSTED on the ground this  $23^{RD}$  day of 5EPT, 2019.

BV: JOEL KARTCHNER AGENT: Darling Geomatics



MILL SITE MAP



- 1. The above map depicts the <u>RCMS-690</u> mill site claim, which is located in Section(s) <u>30</u>, Township <u>18 SOUTH</u>, Range <u>16 EAST</u>, Gila & Salt River Meridian, Pima County, Arizona.
- 2. The type of corner and location monuments used are as follows: <u>2"X2"X5' WOOD POSTS</u>.
- <u>The NORTHWEST CORNER of the claim is located 677 feet South and 6256 feet West from the Southwest</u> <u>Corner of Section 21, T18S, R16E, Gila & Salt River Meridian, Pima County, Arizona</u>. The bearings of side lines are <u>NORTH</u> and <u>SOUTH</u> and the bearings of the end lines are <u>EAST</u> and <u>WEST</u>. Distances in feet between claim corners are 330 feet for end lines and 660 for side lines.

## LOCATION NOTICE FOR MILL SITE CLAIM

NOTICE IS HEREBY GIVEN that the RCMS-691 mill site claim

has been located by:

Rosemont Copper Company 5255 East Williams Circle Suite 1065 Tucson, Arizona 85711

0		SE
~	-	国際
A.	υ	SE
10		H
A		2
A	J	ş. a. z
	X, ARIZONA	X, ARIZONA

The general course of this claim is <u>NORTH TO SOUTH</u> and it is situated in the Rosemont Mining District in <u>Pima</u> County, Arizona. This claim is <u>660</u> feet in length and <u>330</u> feet in width, comprising approximately 5 acres. This claim is marked by five monuments, one at each corner and one at the location monument of each claim.

The location monument on which this notice is posted is situated within:

Section <u>30</u>, Township <u>18 SOUTH</u>, Range <u>16 EAST</u>, Gila & Salt River Meridian, Pima County, Arizona and this claim encompasses portions of the following quarter section(s): <u>THE NE 1/4 OF SECTION 30, T18S, R16E</u>, Gila & Salt River Meridian, Pima County, Arizona.

The location monument is set inside the <u>NORTHEAST</u> corner of the claim, approximately 1 foot <u>WEST</u> of the <u>EAST</u> line of the claim and 1 foot <u>SOUTH</u> of the <u>NORTH</u> line of the claim.

The locality of this claim with reference to some natural object or permanent monument and additional information (if any) concerning its locality are as follows:

The NORTHEAST CORNER of the claim is located 677 feet South and 6256 feet West from the Southwest Corner of Section 21, T18S, R16E, Gila & Salt River Meridian, Pima County, Arizona.

The undersigned, as agent for and on behalf of the locator, claims the ground as described above and as set forth on the attached claim map. This mill site claim is not intended to encroach on any private fee property or federal land that is not open for location. This mill site claim has been located for the purpose of appropriating nonmineral land (if any) that may lie within the boundaries of the underlying lode claim(s). This mill site claim is not intended as an abandonment of the underlying lode claim(s).

DATED AND POSTED on the ground this 23th day of SEPT, 2019.

BY: JOEL KARTCHWER AGENT: Darling Geomatics

	+		-	ш	S.19	\$ 20 \$ 29	-								-				_		S.20	S.21	(x)			
		RCMS-699	RCMS-698	RCMS-857	- <u>s</u> .30	♥5 29 <sup></sup>				R	EFE	REN	ICE						/	/	5.2	S.28				
RCMS-693	RCMS-692	RCMS-691	RCMS-690	RCMS-856						sw	COF	RSE	C 2'	  , T1  		N, OE R16E						RCMS-689	RCMS-688	RCMS-687	RCMS-686	RCMS-685
0/0-CMDH	RCMS-674	RCMS-672	RCMS-670	RCMS-668		!	EXISTIN PATEN DUNDAR	T -								RCMS-654	RCMS-652	RCMS-650	RCMS-648	RCMS-646	RCMS-644	RCMS-642	RCMS-640	RCMS-638	RCMS-636	RCMS-635
HCIMS-6/5	RCMS-673	RCMS-671	RCMS-669	RCMS-667	RCMS-666	RCMS-665	RCMS-664	RCMS-663	RCMS-662	RCMS-661	RCMS-660	RCMS-659	RCMS-658	DRCMS-657	RCMS-656	RCMS-655	RCMS-653	RCMS-651	RCMS-649	RCMS-647	ACM SIG45	RCMS-643	R&WB(641	RCMS-639	RCM8C837	
070-0401	RCMS-626	RCMS-624	RCMS-622	RCMS-620	RCMS-618	RCMS-616	RCMS-614	RCMS-612	RCMS-610	RCMS-608	RCMS-606	RCMS-604	RCMS-602 RC	RCMS-600CRCMS-657	RCMS-598	RCMS-596	RCMS-594	RCMS-592	RCMS-590	RCMS-588	Reverence	RCMS-584	Acrys-1630R6W87641	RCMS-580	VIS V	RECEN
670-0101	RCMS-627	RCMS-625	RCMS-623	RCMS-621	RCMS-619	RCMS-617	RCMS-615	RCMS-613	RCMS-611	RCMS-609	RCMS-607	RCMS-605	RCMS-603	RCMS-601	RCMS-599	RCMS-597	RCMS-595	RCMS-593	RCMS-591	RCMS-589	APAYARA N	RCMS-586	RdMS-Edb	RCMS-581	FOFFIC	5
0.0-0000	RCMS-574	RCMS-572	RCMS-570	RCMS-568	RCMS-566	RCMS-564	RCMS-562	RCMS-560	TERCMS-558	BARCMS-556	RCMS-564	RCMS-552	RCMS-550	RCMS-548	RCMS-546	RCMS-544	RCMS-542	RCMS-540	RCMS-538	RCMS-536	RCMS-534	RCMS-532	RCMS-891			
	RCMS-575	RCMS-573	RCMS-571	RCMS-569	MRCMS-567	&RCMS-565	RCMS-563	RCMS-56	RCMS-559	RCMS-557	RCMS-556	RCMS-553	RCMS-551	RCMS-549	RCMS-547	RCMS-545	RCMS-543	RCMS-541	RCMS-539	RCMS-537	"RCMS-535	RCMS-533				
DAUCIVICA	RCMS-526	RCMS-524	RCMS-522	RCMS-520	RCMS-518 MRCMS-567	RCMS-516 KBRCMS-565	RCMS-514	RCMS-512	RCMS-510	RCMS-508	RCMS-506	RCMS-504	RCMS-502	RCMS-500	RCMS-498	RCMS-496	RCMS-494	RCMS-492	RCMS-490	RCMS-488	RCMS-4		CAL		M DE	TAIL
170-0	S-525	S-523	S-521	S-519	S-517	S-515	S-513	S-511	S-509	E	XISTIN	G PATEN	т	S-499	S-497	S-495	S-493	S-491	S-489	S-487	- S-485		EA Ŧ	ST	1	
																					4		DT NORTH 33 L 33 L 34 L 360'	ST 30'		

MILL SITE MAP

SCALE 1" = 1320 ft.

- 1. The above map depicts the <u>RCMS-691</u> mill site claim, which is located in Section(s) <u>30</u>, Township <u>18 SOUTH</u>, Range <u>16 EAST</u>, Gila & Salt River Meridian, Pima County, Arizona.
- 2. The type of corner and location monuments used are as follows: <u>2"X2"X5' WOOD POSTS</u>.
- 3. <u>The NORTHEAST CORNER of the claim is located 677 feet South and 6256 feet West from the Southwest</u> <u>Corner of Section 21, T18S, R16E, Gila & Salt River Meridian, Pima County, Arizona</u>. The bearings of side lines are <u>NORTH</u> and <u>SOUTH</u> and the bearings of the end lines are <u>EAST</u> and <u>WEST</u>. Distances in feet between claim corners are 330 feet for end lines and 660 for side lines.

## LOCATION NOTICE FOR MILL SITE CLAIM

NOTICE IS HEREBY GIVEN that the RCMS-692 mill site claim

has been located by:

Rosemont Copper Company 5255 East Williams Circle Suite 1065 Tucson, Arizona 85711

	문	610	NTC
BLM	0EP	DIS OCT	NR
Date	WX,	-	SAR
Stamp	AP	-	<b>一</b> 王 王
		U	H H
	K		Å
	The second	0	• • /

The general course of this claim is NORTH TO SOUTH and it is situated in the Rosemont Mining District in Pima County, Arizona. This claim is 660 feet in length and 330 feet in width, comprising approximately 5 acres. This claim is marked by five monuments, one at each corner and one at the location monument of each claim.

The location monument on which this notice is posted is situated within:

Section 30, Township 18 SOUTH, Range 16 EAST, Gila & Salt River Meridian, Pima County, Arizona and this claim encompasses portions of the following quarter section(s): THE NE 1/4 OF SECTION 30, T18S, R16E, Gila & Salt River Meridian, Pima County, Arizona.

The location monument is set inside the NORTHWEST corner of the claim, approximately 1 foot EAST of the WEST line of the claim and 1 foot SOUTH of the NORTH line of the claim.

The locality of this claim with reference to some natural object or permanent monument and additional information (if any) concerning its locality are as follows:

The NORTHWEST CORNER of the claim is located 677 feet South and 6916 feet West from the Southwest Corner of Section 21, T18S, R16E, Gila & Salt River Meridian, Pima County, Arizona.

The undersigned, as agent for and on behalf of the locator, claims the ground as described above and as set forth on the attached claim map. This mill site claim is not intended to encroach on any private fee property or federal land that >17 is not open for location. This mill site claim has been located for the purpose of appropriating nonmineral land (if any) 0 that may lie within the boundaries of the underlying lode claim(s). This mill site claim is not intended as an S abandonment of the underlying lode claim(s).

DATED AND POSTED on the ground this 26 day of September, 2019.

ENT: Darling Geomatics

. 00

		6	8	H	- 5.19	S.20-																S.21 S.28				
		RCMS-699	RCMS-698	RCMS-857	-					R	EFE	REN	ICE		NUM	ENT			/	/						
RCMS-693	RCMS-692	RCMS-691	RCMS-690	RCMS-856						SW	COF	RSE	C 21	  , T1		N, OE R16E						RCMS-689	RCMS-688	RCMS-687	RCMS-686	RCMS-685
RCMS-676	RCMS-674	RCMS-672	RCMS-670	RCMS-668		1	EXISTING PATEN DUNDAR	T							- 	RCMS-654	RCMS-652	RCMS-650	RCMS-648	RCMS-646	RCMS-644	RCMS-642	RCMS-640	RCMS-638	RCMS-636	RCMS-635
RCMS-675	RCMS-673	RCMS-671	RCMS-669	RCMS-667	RCMS-666	RCMS-665	RCMS-664	RCMS-663	RCMS-662	RCMS-661	RCMS-660	RCMS-659	RCMS-658	CMS-657	RCMS-656	RCMS-655	RCMS-653	RCMS-651	RCMS-649	RCMS-647	RCMS-645	HCMS-643	RCMS-641	RCMS-639	V BUNS-637	
RCMS-628	RCMS-626	RCMS-624	RCMS-622	RCMS-620	RCMS-618	RCMS-616	RCMS-614	RCMS-612	RCMS-610	RCMS-608	RCMS-606	RCMS-604	RCMS-602	RCMS-600CRCMS-657	RCMS-598	RCMS-596	RCMS-594	RCMS-592	RCMS-590	RCMS-588	RCMS-586	House the	RCMS-582	RCMS-580	MAZS	田田
RCMS-629	RCMS-627	RCMS-625	RCMS-623	RCMS-621	RCMS-619	RCMS-617	RCMS-615	RCMS-613	RCMS-611	RCMS-609	RCMS-607	RCMS-605	RCMS-603	RCMS-601	RCMS-599	RCMS-597	RCMS-595	RCMS-593	RCMS-591	RCMS-589	RCMS-587	Edds/ses/	RCMS-583	RCMS-581	INE OFFIC	EVEL .
RCMS-576	RCMS-574	RCMS-572	RCMS-570	RCMS-568	RCMS-566	RCMS-564	RCMS-562	RCMS-560	TRCMS-558	PARCMS-556	RCMS-564	RCMS-552	RCMS-550	RCMS-548	RCMS-546	RCMS-544	RCMS-542	RCMS-540	RCMS-538	RCMS-536	RCMS-534	RCMBIAN	RCMS-531			10 THOMAS
RCMS-577	RCMS-575	RCMS-573	RCMS-571	RCMS-569	RCMS-567	RCMS-565	RCMS-563	RCMS-56	RCMS-559	RCMS-557	RCMS-556	RCMS-553	RCMS-551	RCMS-549	RCMS-547	RCMS-545	RCMS-543	RCMS-541	RCMS-539	RCMS-537	"RCMS-535	RCMS-533				
RCMS-528	RCMS-526	RCMS-524	RCMS-522	RCMS-520	RCMS-518 00 RCMS-567	RCMS-516 82 RCMS-565	RCMS-514	RCMS-512	RCMS-510	RCMS-508	RCMS-506	RCMS-504	RCMS-502	RCMS-500	RCMS-498	RCMS-496	RCMS-494	RCMS-492	RCMS-490	RCMS-488					IM DE	TAIL
S-527	S-525	S-523	S-521	S-519	S-517	S-515	S-513	S-511	S-509	E	XISTING	G PATEN	π	S-499	S-497	S-495	S-493	S-491	S-489	S-487	S-485		EA	ST 1		
																					7		0 NORTH 33 L 33 L 33 L 34 CMS-#	ST 0		
										S	CA	LE	1" =	: 13	20	ft.					•					

MILL SITE MAP

The above map depicts the <u>RCMS-692</u> mill site claim, which is located in Section(s) <u>30</u>, Township <u>18 SOUTH, J</u> Range <u>16 EAST</u>, Gila & Salt River Meridian, Pima County, Arizona.

-5-

- 2. The type of corner and location monuments used are as follows: 2"X2"X5' WOOD POSTS.
- 3. <u>The NORTHWEST CORNER of the claim is located 677 feet South and 6916 feet West from the Southwest</u> <u>Corner of Section 21, T18S, R16E, Gila & Salt River Meridian, Pima County, Arizona</u>. The bearings of side lines are <u>NORTH</u> and <u>SOUTH</u> and the bearings of the end lines are <u>EAST</u> and <u>WEST</u>. Distances in feet between claim corners are 330 feet for end lines and 660 for side lines.

## LOCATION NOTICE FOR MILL SITE CLAIM

NOTICE IS HEREBY GIVEN that the RCMS-693 mill site claim

has been located by:

**Rosemont Copper Company** 5255 East Williams Circle Suite 1065 Tucson, Arizona 85711

			-
	-9	10	$\cong$
	õ	0	
BLM		2	NB
Date			SB
Stamp	5	_	之日
	A		mm.
-		U	90
	9		
	5	-	S S

The general course of this claim is NORTH TO SOUTH and it is situated in the Rosemont Mining District in Pima County, Arizona. This claim is 660 feet in length and 330 feet in width, comprising approximately 5 acres. This claim is marked by five monuments, one at each corner and one at the location monument of each claim.

The location monument on which this notice is posted is situated within:

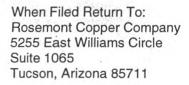
Section 30, Township 18 SOUTH, Range 16 EAST, Gila & Salt River Meridian, Pima County, Arizona and this claim encompasses portions of the following quarter section(s): THE NE 1/4 OF SECTION 30, T18S, R16E, Gila & Salt River Meridian, Pima County, Arizona,

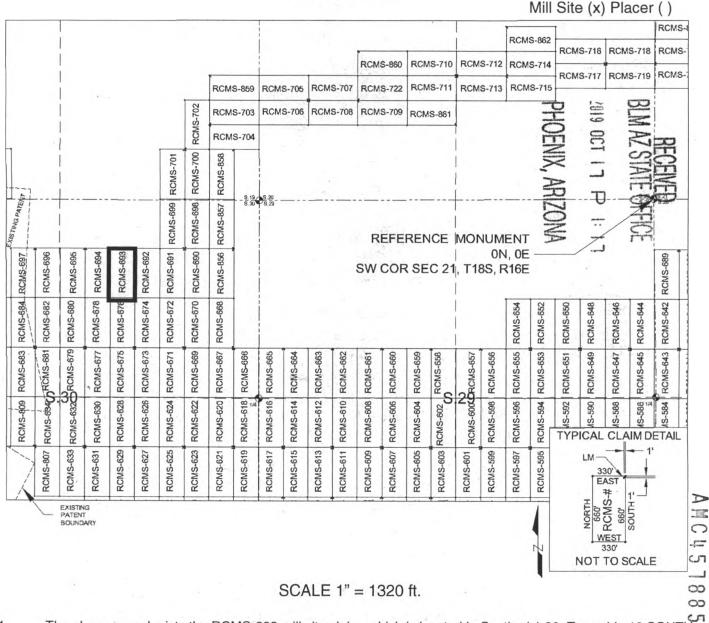
The location monument is set inside the NORTHEAST corner of the claim, approximately 1 foot WEST of the EAST line of the claim and 1 foot SOUTH of the NORTH line of the claim.

The locality of this claim with reference to some natural object or permanent monument and additional information (if any) concerning its locality are as follows:

The NORTHEAST CORNER of the claim is located 677 feet South and 6916 feet West from the Southwest Corner of 100 Section 21, T18S, R16E, Gila & Salt River Meridian, Pima County, Arizona. 0

The undersigned, as agent for and on behalf of the locator, claims the ground as described above and as set forth on the attached claim map. This mill site claim is not intended to encroach on any private fee property or federal land that is not open for location. This mill site claim has been located for the purpose of appropriating nonmineral land (if any) that may lie within the boundaries of the underlying lode claim(s). This mill site claim is not intended as an CI abandonment of the underlying lode claim(s).





## MILL SITE MAP

The above map depicts the <u>RCMS-693</u> mill site claim, which is located in Section(s) <u>30</u>, Township <u>18 SOUTH</u>, 1. Range 16 EAST, Gila & Salt River Meridian, Pima County, Arizona.

- 2. The type of corner and location monuments used are as follows: 2"X2"X5' WOOD POSTS.
- 3. The NORTHEAST CORNER of the claim is located 677 feet South and 6916 feet West from the Southwest Corner of Section 21, T18S, R16E, Gila & Salt River Meridian, Pima County, Arizona. The bearings of side lines are NORTH and SOUTH and the bearings of the end lines are EAST and WEST. Distances in feet between claim corners are 330 feet for end lines and 660 for side lines.

## LOCATION NOTICE FOR MILL SITE CLAIM

NOTICE IS HEREBY GIVEN that the RCMS-694 mill site claim

has been located by:

Rosemont Copper Company 5255 East Williams Circle Suite 1065 Tucson, Arizona 85711

		1-	1-1-1
BLM	국		E
Date	B	8	N=
Stamp			SEC
	A		
	RZ	υ	00
	9		Ż
			r.

305

5

The general course of this claim is NORTH TO SOUTH and it is situated in the Rosemont Mining District in Pima County, Arizona. This claim is 660 feet in length and 330 feet in width, comprising approximately 5 acres. This claim is marked by five monuments, one at each corner and one at the location monument of each claim.

The location monument on which this notice is posted is situated within:

Section 30, Township 18 SOUTH, Range 16 EAST, Gila & Salt River Meridian, Pima County, Arizona and this claim encompasses portions of the following quarter section(s): THE NE 1/4 OF SECTION 30, T18S, R16E, Gila & Salt River Meridian, Pima County, Arizona.

The location monument is set inside the NORTHWEST corner of the claim, approximately 1 foot EAST of the WEST line of the claim and 1 foot SOUTH of the NORTH line of the claim.

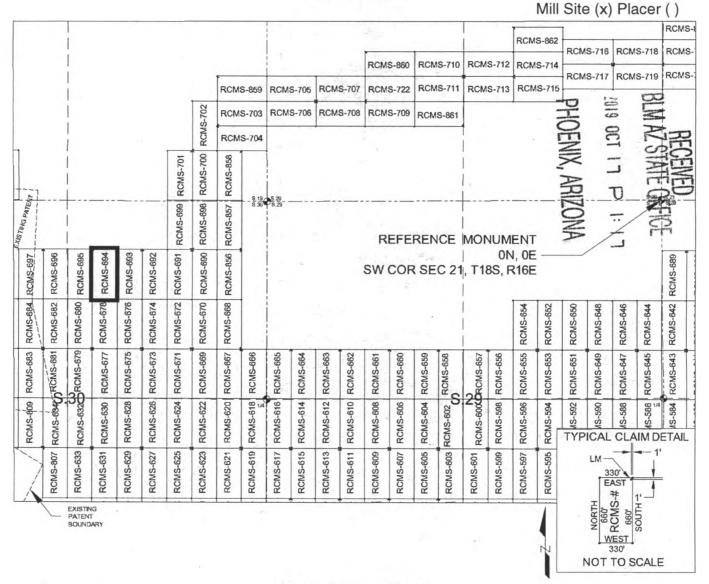
The locality of this claim with reference to some natural object or permanent monument and additional information (if any) concerning its locality are as follows:

0 The NORTHWEST CORNER of the claim is located 677 feet South and 7576 feet West from the Southwest Corner of S Section 21, T18S, R16E, Gila & Salt River Meridian, Pima County, Arizona.

00 The undersigned, as agent for and on behalf of the locator, claims the ground as described above and as set forth on 00 the attached claim map. This mill site claim is not intended to encroach on any private fee property or federal land that is not open for location. This mill site claim has been located for the purpose of appropriating nonmineral land (if any) that may lie within the boundaries of the underlying lode claim(s). This mill site claim is not intended as an abandonment of the underlying lode claim(s).

DATED AND POSTED on the ground this 26 day of <u>September</u>, 2019.

T: Darling Geomatics



## MILL SITE MAP

SCALE 1" = 1320 ft.

- 1. The above map depicts the <u>RCMS-694</u> mill site claim, which is located in Section(s) <u>30</u>, Township <u>18 SOUTH</u>, Range <u>16 EAST</u>, Gila & Salt River Meridian, Pima County, Arizona.
- 2. The type of corner and location monuments used are as follows: <u>2"X2"X5' WOOD POSTS</u>.
- 3. <u>The NORTHWEST CORNER of the claim is located 677 feet South and 7576 feet West from the Southwest</u> <u>Corner of Section 21, T18S, R16E, Gila & Salt River Meridian, Pima County, Arizona</u>. The bearings of side lines are <u>NORTH</u> and <u>SOUTH</u> and the bearings of the end lines are <u>EAST</u> and <u>WEST</u>. Distances in feet between claim corners are 330 feet for end lines and 660 for side lines.

MC45788

#### LOCATION NOTICE FOR MILL SITE CLAIM

NOTICE IS HEREBY GIVEN that the RCMS-695 mill site claim

has been located by:

Rosemont Copper Company 5255 East Williams Circle Suite 1065 Tucson, Arizona 85711

	무	2010	B
BLM	R	8	2-
Date	S		SE
Stamp	1		SB
	B	σ	GE
	10		
	5		R
		]	

The general course of this claim is NORTH TO SOUTH and it is situated in the Rosemont Mining District in Pima County, Arizona. This claim is 660 feet in length and 330 feet in width, comprising approximately 5 acres. This claim is marked by five monuments, one at each corner and one at the location monument of each claim.

The location monument on which this notice is posted is situated within:

Section 30, Township 18 SOUTH, Range 16 EAST, Gila & Salt River Meridian, Pima County, Arizona and this claim encompasses portions of the following quarter section(s): THE NE 1/4 OF SECTION 30, T18S, R16E, Gila & Salt River Meridian, Pima County, Arizona.

The location monument is set inside the NORTHEAST corner of the claim, approximately 1 foot WEST of the EAST line of the claim and 1 foot SOUTH of the NORTH line of the claim.


The locality of this claim with reference to some natural object or permanent monument and additional information (if any) concerning its locality are as follows:

The NORTHEAST CORNER of the claim is located 677 feet South and 7576 feet West from the Southwest Corner of Section 21, T18S, R16E, Gila & Salt River Meridian, Pima County, Arizona.

The undersigned, as agent for and on behalf of the locator, claims the ground as described above and as set forth on the attached claim map. This mill site claim is not intended to encroach on any private fee property or federal land that is not open for location. This mill site claim has been located for the purpose of appropriating nonmineral land (if any) that may lie within the boundaries of the underlying lode claim(s). This mill site claim is not intended as an abandonment of the underlying lode claim(s).

DATED AND POSTED on the ground this 26 day of September, 2019. By: Juille AGENT: Darling Geometrics

700 0 5-S 00 00



# MILL SITE MAP

1. The above map depicts the <u>RCMS-695</u> mill site claim, which is located in Section(s) <u>30</u>, Township <u>18 SOUTH</u>, Range <u>16 EAST</u>, Gila & Salt River Meridian, Pima County, Arizona.

- 2. The type of corner and location monuments used are as follows: <u>2"X2"X5' WOOD POSTS</u>.
- 3. <u>The NORTHEAST CORNER of the claim is located 677 feet South and 7576 feet West from the Southwest</u> <u>Corner of Section 21, T18S, R16E, Gila & Salt River Meridian, Pima County, Arizona</u>. The bearings of side lines are <u>NORTH</u> and <u>SOUTH</u> and the bearings of the end lines are <u>EAST</u> and <u>WEST</u>. Distances in feet between claim corners are 330 feet for end lines and 660 for side lines.

MC45788

-----

TH

#### LOCATION NOTICE FOR MILL SITE CLAIM

NOTICE IS HEREBY GIVEN that the RCMS-696 mill site claim

has been located by:

Rosemont Copper Company 5255 East Williams Circle Suite 1065 Tucson, Arizona 85711

BLM	공	1819	
Date	国	30	NR
Stamp	X		SIG
	A	_	AX.
	317	υ	90
	9		書
	P	_	FT

AN

0 -

S

00

00 00

The general course of this claim is NORTH TO SOUTH and it is situated in the Rosemont Mining District in Pima County, Arizona. This claim is 660 feet in length and 330 feet in width, comprising approximately 5 acres. This claim is marked by five monuments, one at each corner and one at the location monument of each claim.

The location monument on which this notice is posted is situated within:

Section 30, Township 18 SOUTH, Range 16 EAST, Gila & Salt River Meridian, Pima County, Arizona and this claim encompasses portions of the following quarter section(s): THE NE 1/4 OF SECTION 30 & THE NW 1/4 OF SECTION 30, T18S, R16E, Gila & Salt River Meridian, Pima County, Arizona.

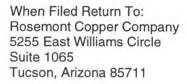
The location monument is set inside the NORTHWEST corner of the claim, approximately 1 foot EAST of the WEST line of the claim and 1 foot SOUTH of the NORTH line of the claim.

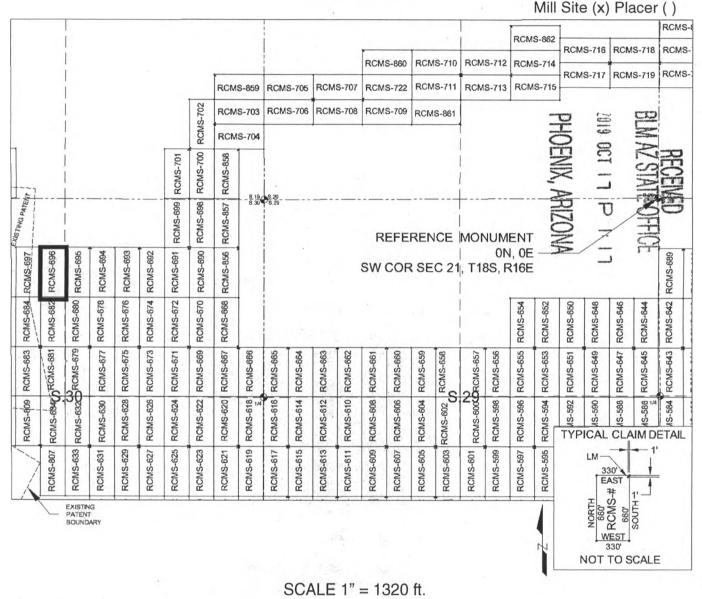
The locality of this claim with reference to some natural object or permanent monument and additional information (if any) concerning its locality are as follows:

The NORTHWEST CORNER of the claim is located 677 feet South and 8236 feet West from the Southwest Corner of Section 21, T18S, R16E, Gila & Salt River Meridian, Pima County, Arizona.

The undersigned, as agent for and on behalf of the locator, claims the ground as described above and as set forth on the attached claim map. This mill site claim is not intended to encroach on any private fee property or federal land that is not open for location. This mill site claim has been located for the purpose of appropriating nonmineral land (if any) that may lie within the boundaries of the underlying lode claim(s). This mill site claim is not intended as an abandonment of the underlying lode claim(s).

DATED AND POSTED on the ground this 26 day of <u>September</u>, 2019. By: <u>Juint Tright</u> AgENT: Darling Geomatics





# MILL SITE MAP

- 1. The above map depicts the <u>RCMS-696</u> mill site claim, which is located in Section(s) <u>30</u>, Township <u>18 SOUTH</u>, <u>Range 16 EAST</u>, Gila & Salt River Meridian, Pima County, Arizona.
- 2. The type of corner and location monuments used are as follows: <u>2"X2"X5' WOOD POSTS</u>.
- 3. <u>The NORTHWEST CORNER of the claim is located 677 feet South and 8236 feet West from the Southwest</u> <u>Corner of Section 21, T18S, R16E, Gila & Salt River Meridian, Pima County, Arizona</u>. The bearings of side lines are <u>NORTH</u> and <u>SOUTH</u> and the bearings of the end lines are <u>EAST</u> and <u>WEST</u>. Distances in feet between claim corners are 330 feet for end lines and 660 for side lines.

100 0 -5-S \_\_\_\_\_ 00

ÓD

## LOCATION NOTICE FOR MILL SITE CLAIM

NOTICE IS HEREBY GIVEN that the RCMS-697 mill site claim

has been located by:

Rosemont Copper Company 5255 East Williams Circle Suite 1065 Tucson, Arizona 85711

BLM	꾸	1019	B
Date	R	00	AB
Stamp	2		SB
	1	_	业组
	R	U	OB
	070		
	\$		FA

0

The general course of this claim is <u>NORTH TO SOUTH</u> and it is situated in the Rosemont Mining District in <u>Pima</u> County, Arizona. This claim is <u>660</u> feet in length and <u>330</u> feet in width, comprising approximately 5 acres. This claim is marked by five monuments, one at each corner and one at the location monument of each claim.

The location monument on which this notice is posted is situated within:

Section <u>30</u>, Township <u>18 SOUTH</u>, Range <u>16 EAST</u>, Gila & Salt River Meridian, Pima County, Arizona and this claim encompasses portions of the following quarter section(s): <u>THE NW 1/4 OF SECTION 30, T18S, R16E</u>, Gila & Salt River Meridian, Pima County, Arizona.

The location monument is set inside the <u>NORTHEAST</u> corner of the claim, approximately 1 foot <u>WEST</u> of the <u>EAST</u> line of the claim and 1 foot <u>SOUTH</u> of the <u>NORTH</u> line of the claim.

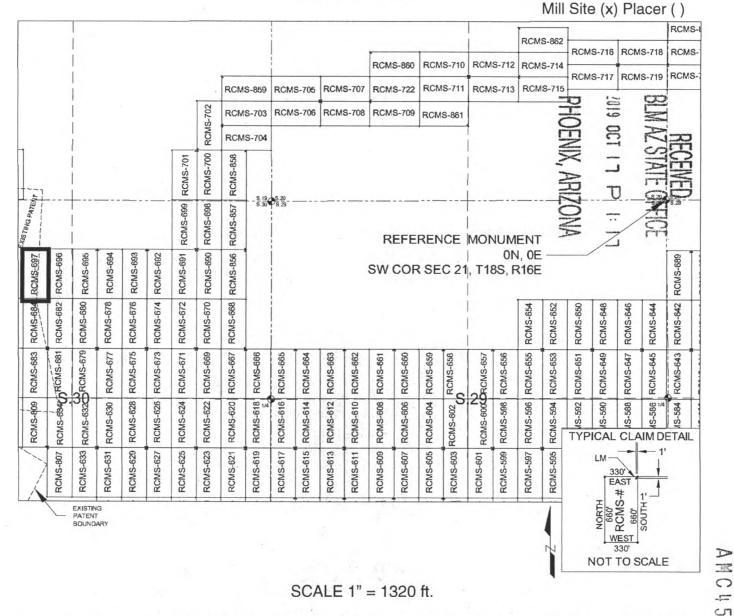
The locality of this claim with reference to some natural object or permanent monument and additional information (if any) concerning its locality are as follows:

The NORTHEAST CORNER of the claim is located 677 feet South and 8236 feet West from the Southwest Corner of Section 21, T18S, R16E, Gila & Salt River Meridian, Pima County, Arizona.

The undersigned, as agent for and on behalf of the locator, claims the ground as described above and as set forth on the attached claim map. This mill site claim is not intended to encroach on any private fee property or federal land that is not open for location. This mill site claim has been located for the purpose of appropriating nonmineral land (if any) attached may lie within the boundaries of the underlying lode claim(s). This mill site claim is not intended as an abandonment of the underlying lode claim(s).

DATED AND POSTED on the ground this 26 day of September, 2019.

ENT: Darling Geomatics



MILL SITE MAP

 The above map depicts the <u>RCMS-697</u> mill site claim, which is located in Section(s) <u>30</u>, Township <u>18 SOUTH</u>, Range <u>16 EAST</u>, Gila & Salt River Meridian, Pima County, Arizona.

-----

800

\_0

- 2. The type of corner and location monuments used are as follows: <u>2"X2"X5' WOOD POSTS</u>.
- 3. <u>The NORTHEAST CORNER of the claim is located 677 feet South and 8236 feet West from the Southwest</u> <u>Corner of Section 21, T18S, R16E, Gila & Salt River Meridian, Pima County, Arizona</u>. The bearings of side lines are <u>NORTH</u> and <u>SOUTH</u> and the bearings of the end lines are <u>EAST</u> and <u>WEST</u>. Distances in feet between claim corners are 330 feet for end lines and 660 for side lines.

## LOCATION NOTICE FOR MILL SITE CLAIM

NOTICE IS HEREBY GIVEN that the RCMS-698 mill site claim

has been located by:

Rosemont Copper Company 5255 East Williams Circle Suite 1065 Tucson, Arizona 85711

The general course of this claim is <u>SOUTH TO NORTH</u> and it is situated in the Rosemont Mining District in <u>Pima</u> County, Arizona. This claim is <u>660</u> feet in length and <u>330</u> feet in width, comprising approximately 5 acres. This claim is marked by five monuments, one at each corner and one at the location monument of each claim.

The location monument on which this notice is posted is situated within:

Section <u>30</u>, Township <u>18 SOUTH</u>, Range <u>16 EAST</u>, Gila & Salt River Meridian, Pima County, Arizona and this claim encompasses portions of the following quarter section(s): <u>THE NE 1/4 OF SECTION 30 & THE SE 1/4 OF SECTION</u> <u>19, T18S, R16E</u>, Gila & Salt River Meridian, Pima County, Arizona.

The location monument is set inside the <u>SOUTHWEST</u> corner of the claim, approximately 1 foot <u>EAST</u> of the <u>WEST</u> line of the claim and 1 foot <u>NORTH</u> of the <u>SOUTH</u> line of the claim.

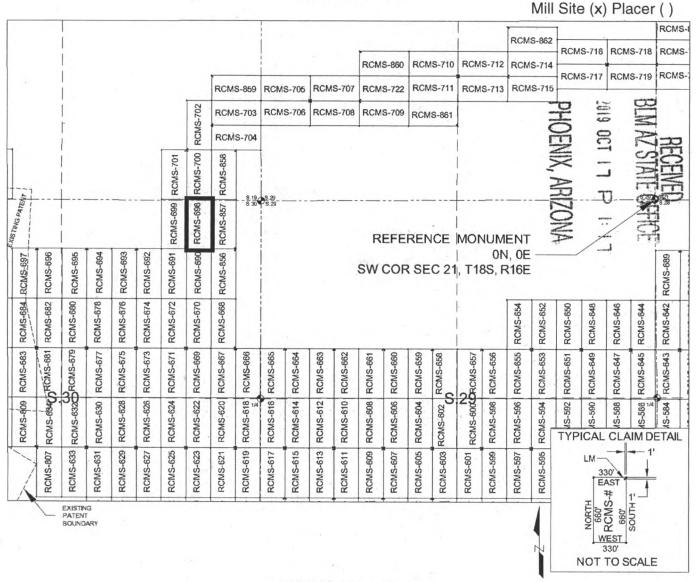
The locality of this claim with reference to some natural object or permanent monument and additional information (if any) concerning its locality are as follows:

The SOUTHWEST CORNER of the claim is located 677 feet South and 6256 feet West from the Southwest Corner of Section 21, T18S, R16E, Gila & Salt River Meridian, Pima County, Arizona.

The undersigned, as agent for and on behalf of the locator, claims the ground as described above and as set forth on the attached claim map. This mill site claim is not intended to encroach on any private fee property or federal land that is not open for location. This mill site claim has been located for the purpose of appropriating nonmineral land (if any) that may lie within the boundaries of the underlying lode claim(s). This mill site claim is not intended as an abandonment of the underlying lode claim(s).

DATED AND POSTED on the ground this 232 day of SEPT \_\_\_\_\_, 2019.

BY: JOEL KAPTCHNER AGENT: Darling Geomatics



## MILL SITE MAP

## SCALE 1" = 1320 ft.

- 1. The above map depicts the <u>RCMS-698</u> mill site claim, which is located in Section(s) <u>30 & 19</u>, Township <u>18 SOUTH</u>, Range <u>16 EAST</u>, Gila & Salt River Meridian, Pima County, Arizona.
- 2. The type of corner and location monuments used are as follows: <u>2"X2"X5' WOOD POSTS</u>.
- 3. <u>The SOUTHWEST CORNER of the claim is located 677 feet South and 6256 feet West from the Southwest</u> <u>Corner of Section 21, T18S, R16E, Gila & Salt River Meridian, Pima County, Arizona</u>. The bearings of side lines are <u>NORTH</u> and <u>SOUTH</u> and the bearings of the end lines are <u>EAST</u> and <u>WEST</u>. Distances in feet between claim corners are 330 feet for end lines and 660 for side lines.

## LOCATION NOTICE FOR MILL SITE CLAIM

NOTICE IS HEREBY GIVEN that the RCMS-699 mill site claim

has been located by:

Rosemont Copper Company 5255 East Williams Circle Suite 1065 Tucson, Arizona 85711

BLM Date	PHOENI	2019 OCT	BLM AZ S	**
Stamp	X, ARIZO	D D	DENED	
	NA	_	R	

The general course of this claim is <u>SOUTH TO NORTH</u> and it is situated in the Rosemont Mining District in <u>Pima</u> County, Arizona. This claim is <u>660</u> feet in length and <u>330</u> feet in width, comprising approximately 5 acres. This claim is marked by five monuments, one at each corner and one at the location monument of each claim.

The location monument on which this notice is posted is situated within:

Section <u>30</u>, Township <u>18 SOUTH</u>, Range <u>16 EAST</u>, Gila & Salt River Meridian, Pima County, Arizona and this claim encompasses portions of the following quarter section(s): <u>THE NE 1/4 OF SECTION 30 & THE SE 1/4 OF SECTION</u> <u>19, T18S, R16E</u>, Gila & Salt River Meridian, Pima County, Arizona.

The location monument is set inside the <u>SOUTHEAST</u> corner of the claim, approximately 1 foot <u>WEST</u> of the <u>EAST</u> line of the claim and 1 foot <u>NORTH</u> of the <u>SOUTH</u> line of the claim.

The locality of this claim with reference to some natural object or permanent monument and additional information (if any) concerning its locality are as follows:

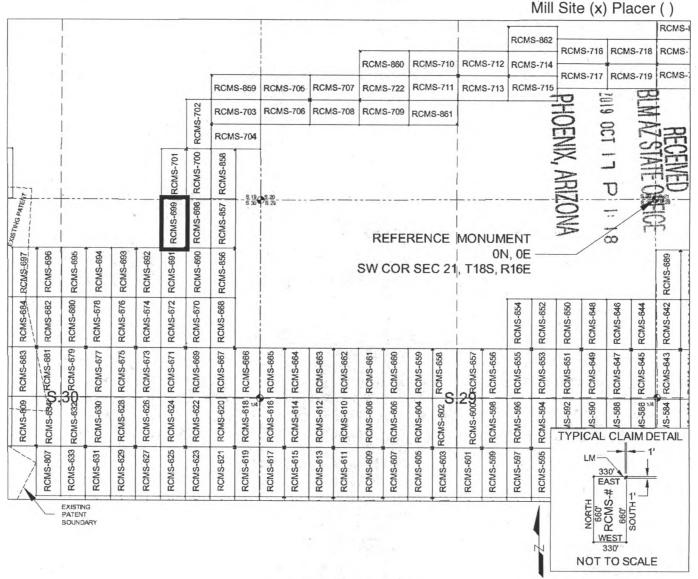
The SOUTHEAST CORNER of the claim is located 677 feet South and 6256 feet West from the Southwest Corner of Section 21, T18S, R16E, Gila & Salt River Meridian, Pima County, Arizona.

The undersigned, as agent for and on behalf of the locator, claims the ground as described above and as set forth on the attached claim map. This mill site claim is not intended to encroach on any private fee property or federal land that is not open for location. This mill site claim has been located for the purpose of appropriating nonmineral land (if any) that may lie within the boundaries of the underlying lode claim(s). This mill site claim is not intended as an abandonment of the underlying lode claim(s).

DATED AND POSTED on the ground this  $23^{e^{D}}$  day of 5EPT, 2019.

BY: JOEL KARTCHNER AGENT: Darling Geomatics

0



## MILL SITE MAP

# SCALE 1" = 1320 ft.

- 1. The above map depicts the <u>RCMS-699</u> mill site claim, which is located in Section(s) <u>30 & 19</u>, Township <u>18 SOUTH</u>, Range <u>16 EAST</u>, Gila & Salt River Meridian, Pima County, Arizona.
- 2. The type of corner and location monuments used are as follows: <u>2"X2"X5' WOOD POSTS</u>.
- 3. <u>The SOUTHEAST CORNER of the claim is located 677 feet South and 6256 feet West from the Southwest Corner of Section 21, T18S, R16E, Gila & Salt River Meridian, Pima County, Arizona</u>. The bearings of side lines are <u>NORTH</u> and <u>SOUTH</u> and the bearings of the end lines are <u>EAST</u> and <u>WEST</u>. Distances in feet between claim corners are 330 feet for end lines and 660 for side lines.

MC45789

## LOCATION NOTICE FOR MILL SITE CLAIM

NOTICE IS HEREBY GIVEN that the RCMS-700 mill site claim

has been located by:

Rosemont Copper Company 5255 East Williams Circle Suite 1065 Tucson, Arizona 85711

	무	-	2
BLM	ō	6	and the second s
Date	Ē	30	NB
Stamp	Ś		SB
	1		NU
	RIZ	υ	EB
	0		H
	5		THE

100

0

-----

-----

2

The general course of this claim is NORTH TO SOUTH and it is situated in the Rosemont Mining District in Pima County, Arizona. This claim is 660 feet in length and 330 feet in width, comprising approximately 5 acres. This claim is marked by five monuments, one at each corner and one at the location monument of each claim.

The location monument on which this notice is posted is situated within:

Section 19, Township 18 SOUTH, Range 16 EAST, Gila & Salt River Meridian, Pima County, Arizona and this claim encompasses portions of the following quarter section(s): THE SE 1/4 OF SECTION 19, T18S, R16E, Gila & Salt River Meridian, Pima County, Arizona.

The location monument is set inside the NORTHWEST corner of the claim, approximately 1 foot EAST of the WEST line of the claim and 1 foot SOUTH of the NORTH line of the claim.


The locality of this claim with reference to some natural object or permanent monument and additional information (if any) concerning its locality are as follows:

The NORTHWEST CORNER of the claim is located 643 feet North and 6256 feet West from the Southwest Corner of Section 21, T18S, R16E, Gila & Salt River Meridian, Pima County, Arizona.

The undersigned, as agent for and on behalf of the locator, claims the ground as described above and as set forth on the attached claim map. This mill site claim is not intended to encroach on any private fee property or federal land that 5 is not open for location. This mill site claim has been located for the purpose of appropriating nonmineral land (if any) that may lie within the boundaries of the underlying lode claim(s). This mill site claim is not intended as an 00 -0 abandonment of the underlying lode claim(s).

DATED AND POSTED on the ground this 23th day of SEPT 2019.

BY: JOEL ILARTCHNER AGENT: Darling Geomatics



MILL SITE MAP

#### 1. The above map depicts the <u>RCMS-700</u> mill site claim, which is located in Section(s) <u>19</u>, Township <u>18 SOUTH</u>, Range <u>16 EAST</u>, Gila & Salt River Meridian, Pima County, Arizona.

- 2. The type of corner and location monuments used are as follows: 2"X2"X5' WOOD POSTS.
- 3. <u>The NORTHWEST CORNER of the claim is located 643 feet North and 6256 feet West from the Southwest Corner of Section 21, T18S, R16E, Gila & Salt River Meridian, Pima County, Arizona.</u> The bearings of side lines are <u>NORTH</u> and <u>SOUTH</u> and the bearings of the end lines are <u>EAST</u> and <u>WEST</u>. Distances in feet between claim corners are 330 feet for end lines and 660 for side lines.

MC457892

## LOCATION NOTICE FOR MILL SITE CLAIM

NOTICE IS HEREBY GIVEN that the RCMS-701 mill site claim

has been located by:

Rosemont Copper Company 5255 East Williams Circle Suite 1065 Tucson, Arizona 85711

Date A J AR	
Stamp A R	
E U 00	
201 月	
A - CF	

The general course of this claim is <u>NORTH TO SOUTH</u> and it is situated in the Rosemont Mining District in <u>Pima</u> County, Arizona. This claim is <u>660</u> feet in length and <u>330</u> feet in width, comprising approximately 5 acres. This claim is marked by five monuments, one at each corner and one at the location monument of each claim.

The location monument on which this notice is posted is situated within:

Section <u>19</u>, Township <u>18 SOUTH</u>, Range <u>16 EAST</u>, Gila & Salt River Meridian, Pima County, Arizona and this claim encompasses portions of the following quarter section(s): <u>THE SE 1/4 OF SECTION 19, T18S, R16E</u>, Gila & Salt River Meridian, Pima County, Arizona.

The location monument is set inside the <u>NORTHEAST</u> corner of the claim, approximately 1 foot <u>WEST</u> of the <u>EAST</u> line of the claim and 1 foot <u>SOUTH</u> of the <u>NORTH</u> line of the claim.

The locality of this claim with reference to some natural object or permanent monument and additional information (if any) concerning its locality are as follows:

<u>The NORTHEAST CORNER of the claim is located 643 feet North and 6256 feet West from the Southwest Corner of</u> <u>Section 21, T18S, R16E</u>, Gila & Salt River Meridian, Pima County, Arizona.

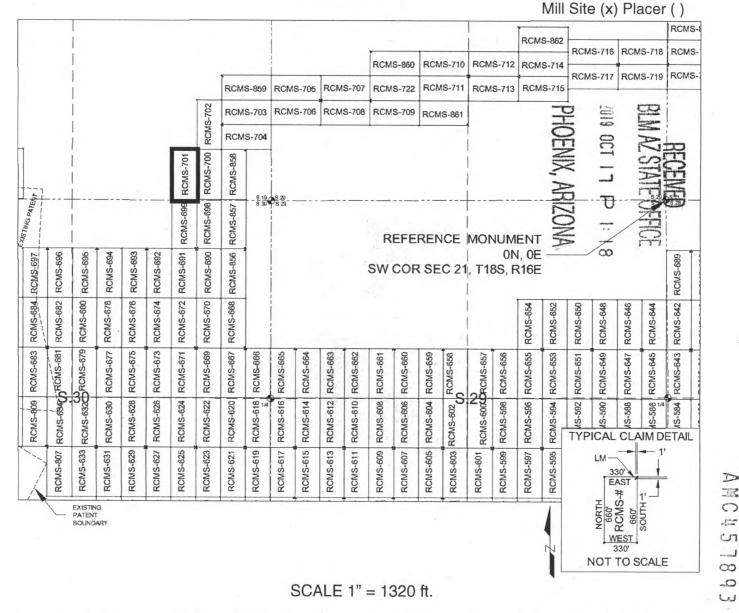
The undersigned, as agent for and on behalf of the locator, claims the ground as described above and as set forth on the attached claim map. This mill site claim is not intended to encroach on any private fee property or federal land that is not open for location. This mill site claim has been located for the purpose of appropriating nonmineral land (if any) that may lie within the boundaries of the underlying lode claim(s). This mill site claim is not intended as an abandonment of the underlying lode claim(s).

DATED AND POSTED on the ground this 23 day of SEPT , 2019.

BY: JOEL KARTCHNER AGENT: Darling Geomatics

0

6.1



MILL SITE MAP

The above map depicts the RCMS-701 mill site claim, which is located in Section(s) 19, Township 18 SOUTH, 1. Range 16 EAST, Gila & Salt River Meridian, Pima County, Arizona.

D

R

0

.Frank

\_\_\_\_\_

- 2. The type of corner and location monuments used are as follows: 2"X2"X5' WOOD POSTS.
- 3. The NORTHEAST CORNER of the claim is located 643 feet North and 6256 feet West from the Southwest Corner of Section 21, T18S, R16E, Gila & Salt River Meridian, Pima County, Arizona. The bearings of side lines are NORTH and SOUTH and the bearings of the end lines are EAST and WEST. Distances in feet between claim corners are 330 feet for end lines and 660 for side lines.

## LOCATION NOTICE FOR MILL SITE CLAIM

NOTICE IS HEREBY GIVEN that the RCMS-702 mill site claim

has been located by:

Rosemont Copper Company 5255 East Williams Circle Suite 1065 Tucson, Arizona 85711

BLM	꾿	6107	B
Date	B	3	AB
Stamp			30
	A	_	AE
	RIZ	υ	00
	9		
	<b>P</b>		<b>H</b>

D

1

0

The general course of this claim is SOUTH TO NORTH and it is situated in the Rosemont Mining District in Pima County, Arizona. This claim is 660 feet in length and 330 feet in width, comprising approximately 5 acres. This claim is marked by five monuments, one at each corner and one at the location monument of each claim.

The location monument on which this notice is posted is situated within:

Section 19, Township 18 SOUTH, Range 16 EAST, Gila & Salt River Meridian, Pima County, Arizona and this claim encompasses portions of the following quarter section(s): THE SE 1/4 OF SECTION 19, T18S, R16E, Gila & Salt River Meridian, Pima County, Arizona.

The location monument is set inside the SOUTHWEST corner of the claim, approximately 1 foot EAST of the WEST line of the claim and 1 foot NORTH of the SOUTH line of the claim.


The locality of this claim with reference to some natural object or permanent monument and additional information (if any) concerning its locality are as follows:

The SOUTHWEST CORNER of the claim is located 643 feet North and 6256 feet West from the Southwest Corner of Section 21, T18S, R16E, Gila & Salt River Meridian, Pima County, Arizona.

THE The undersigned, as agent for and on behalf of the locator, claims the ground as described above and as set forth on 0 the attached claim map. This mill site claim is not intended to encroach on any private fee property or federal land that -= S is not open for location. This mill site claim has been located for the purpose of appropriating nonmineral land (if any) that may lie within the boundaries of the underlying lode claim(s). This mill site claim is not intended as an 00 abandonment of the underlying lode claim(s).

DATED AND POSTED on the ground this 23th day of SEPT 2019.

> BY: JOEL KARTCHNER AGENT: Darling Geomatics



MILL SITE MAP

# 1. The above map depicts the <u>RCMS-702</u> mill site claim, which is located in Section(s) <u>19</u>, Township <u>18 SOUTH</u>, Range <u>16 EAST</u>, Gila & Salt River Meridian, Pima County, Arizona.

- 2. The type of corner and location monuments used are as follows: <u>2"X2"X5' WOOD POSTS</u>.
- 3. <u>The SOUTHWEST CORNER of the claim is located 643 feet North and 6256 feet West from the Southwest Corner of Section 21, T18S, R16E, Gila & Salt River Meridian, Pima County, Arizona.</u> The bearings of side lines are <u>NORTH</u> and <u>SOUTH</u> and the bearings of the end lines are <u>EAST</u> and <u>WEST</u>. Distances in feet between claim corners are 330 feet for end lines and 660 for side lines.

MC45789

-----

#### LOCATION NOTICE FOR MILL SITE CLAIM

NOTICE IS HEREBY GIVEN that the RCMS-703 mill site claim

has been located by:

Rosemont Copper Company 5255 East Williams Circle Suite 1065 Tucson, Arizona 85711

BLM Date Stamp	PHOENIX, ARIZONA	2019 OCT 17 P 1: 18	RECEIVED BLM AZ STATE OFFICE

The general course of this claim is <u>WEST TO EAST</u> and it is situated in the Rosemont Mining District in <u>Pima</u> County, Arizona. This claim is <u>660</u> feet in length and <u>330</u> feet in width, comprising approximately 5 acres. This claim is marked by five monuments, one at each corner and one at the location monument of each claim.

The location monument on which this notice is posted is situated within:

Section <u>19</u>, Township <u>18 SOUTH</u>, Range <u>16 EAST</u>, Gila & Salt River Meridian, Pima County, Arizona and this claim encompasses portions of the following quarter section(s): <u>THE SE 1/4 OF SECTION 19 & THE SW 1/4 OF SECTION</u> <u>20, T18S, R16E</u>, Gila & Salt River Meridian, Pima County, Arizona.

The location monument is set inside the <u>SOUTHWEST</u> corner of the claim, approximately 1 foot <u>EAST</u> of the <u>WEST</u> line of the claim and 1 foot <u>NORTH</u> of the <u>SOUTH</u> line of the claim.

The locality of this claim with reference to some natural object or permanent monument and additional information (if any) concerning its locality are as follows:

The SOUTHWEST CORNER of the claim is located 973 feet North and 5926 feet West from the Southwest Corner of Section 21, T18S, R16E, Gila & Salt River Meridian, Pima County, Arizona.

The undersigned, as agent for and on behalf of the locator, claims the ground as described above and as set forth on the attached claim map. This mill site claim is not intended to encroach on any private fee property or federal land that is not open for location. This mill site claim has been located for the purpose of appropriating nonmineral land (if any) that may lie within the boundaries of the underlying lode claim(s). This mill site claim is not intended as an abandonment of the underlying lode claim(s).

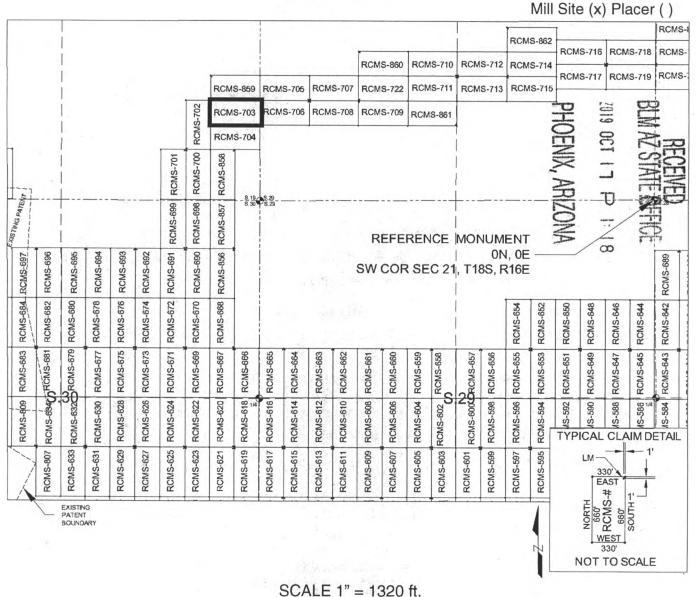
DATED AND POSTED on the ground this 23th day of SEPT , 2019.

BV: JOEL KARKHNER AGENT: Darling Geomatics

CIT







# MILL SITE MAP

1. The above map depicts the <u>RCMS-703</u> mill site claim, which is located in Section(s) <u>19 & 20</u>, Township <u>18 SOUTH</u>, Range <u>16 EAST</u>, Gila & Salt River Meridian, Pima County, Arizona.

- 2. The type of corner and location monuments used are as follows: <u>2"X2"X5' WOOD POSTS</u>.
- 3. <u>The SOUTHWEST CORNER of the claim is located 973 feet North and 5926 feet West from the Southwest</u> <u>Corner of Section 21, T18S, R16E, Gila & Salt River Meridian, Pima County, Arizona</u>. The bearings of side lines are <u>EAST</u> and <u>WEST</u> and the bearings of the end lines are <u>NORTH</u> and <u>SOUTH</u>. Distances in feet between claim corners are 330 feet for end lines and 660 for side lines.

THE 0 5 S \_\_\_\_\_ 8 \_0 S

## LOCATION NOTICE FOR MILL SITE CLAIM

NOTICE IS HEREBY GIVEN that the RCMS-704 mill site claim

has been located by:

Rosemont Copper Company 5255 East Williams Circle Suite 1065 Tucson, Arizona 85711

BLM Date Stamp	PHOENIX,	2019 OCT 1	RECI BLM AZ ST
	, ARIZONA	1 P I: 18	EIVED ATE OFFICE

315

04

5

00

96

The general course of this claim is <u>WEST TO EAST</u> and it is situated in the Rosemont Mining District in <u>Pima</u> County, Arizona. This claim is <u>660</u> feet in length and <u>330</u> feet in width, comprising approximately 5 acres. This claim is marked by five monuments, one at each corner and one at the location monument of each claim.

The location monument on which this notice is posted is situated within:

Section <u>19</u>, Township <u>18 SOUTH</u>, Range <u>16 EAST</u>, Gila & Salt River Meridian, Pima County, Arizona and this claim encompasses portions of the following quarter section(s): <u>THE SE 1/4 OF SECTION 19, T18S, R16E</u>, Gila & Salt River Meridian, Pima County, Arizona.

The location monument is set inside the <u>NORTHWEST</u> corner of the claim, approximately 1 foot <u>EAST</u> of the <u>WEST</u> line of the claim and 1 foot <u>SOUTH</u> of the <u>NORTH</u> line of the claim.

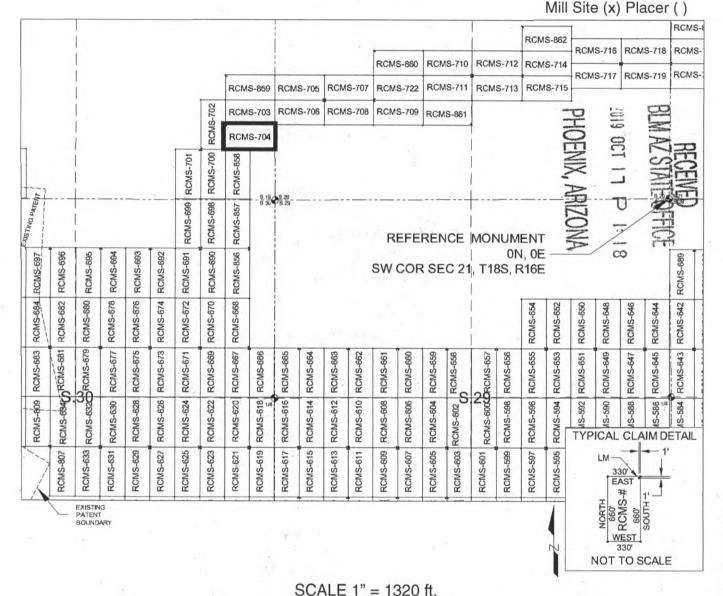
The locality of this claim with reference to some natural object or permanent monument and additional information (if any) concerning its locality are as follows:

The NORTHWEST CORNER of the claim is located 973 feet North and 5926 feet West from the Southwest Corner of Section 21, T18S, R16E, Gila & Salt River Meridian, Pima County, Arizona.

The undersigned, as agent for and on behalf of the locator, claims the ground as described above and as set forth on the attached claim map. This mill site claim is not intended to encroach on any private fee property or federal land that is not open for location. This mill site claim has been located for the purpose of appropriating nonmineral land (if any) that may lie within the boundaries of the underlying lode claim(s). This mill site claim is not intended as an abandonment of the underlying lode claim(s).

DATED AND POSTED on the ground this  $23^{\text{RP}}$  day of 5EPT, 2019.

BY: JOEL ILARTCHANER AGENT: Darling Geomatics



MILL SITE MAP

## 1. The above map depicts the <u>RCMS-704</u> mill site claim, which is located in Section(s) <u>19</u>, Township <u>18 SOUTH</u>, Range <u>16 EAST</u>, Gila & Salt River Meridian, Pima County, Arizona.

- 2. The type of corner and location monuments used are as follows: 2"X2"X5' WOOD POSTS.
- 3. <u>The NORTHWEST CORNER of the claim is located 973 feet North and 5926 feet West from the Southwest Corner of Section 21, T18S, R16E, Gila & Salt River Meridian, Pima County, Arizona.</u> The bearings of side lines are <u>EAST</u> and <u>WEST</u> and the bearings of the end lines are <u>NORTH</u> and <u>SOUTH</u>. Distances in feet between claim corners are 330 feet for end lines and 660 for side lines.

MC457896

## LOCATION NOTICE FOR MILL SITE CLAIM

NOTICE IS HEREBY GIVEN that the RCMS-705 mill site claim

has been located by:

Rosemont Copper Company 5255 East Williams Circle Suite 1065 Tucson, Arizona 85711

BLM Date Stamp	RECEIVED BLM AZ STATE OFFICE 2019 OCT 1 7 P 1: 18 PHOENIX, ARIZONA

The general course of this claim is <u>EAST TO WEST</u> and it is situated in the Rosemont Mining District in <u>Pima</u> County, Arizona. This claim is <u>660</u> feet in length and <u>330</u> feet in width, comprising approximately 5 acres. This claim is marked by five monuments, one at each corner and one at the location monument of each claim.

The location monument on which this notice is posted is situated within:

Section <u>20</u>, Township <u>18 SOUTH</u>, Range <u>16 EAST</u>, Gila & Salt River Meridian, Pima County, Arizona and this claim encompasses portions of the following quarter section(s): <u>THE SW 1/4 OF SECTION 20, T18S, R16E</u>, Gila & Salt River Meridian, Pima County, Arizona.

The location monument is set inside the <u>SOUTHEAST</u> corner of the claim, approximately 1 foot <u>WEST</u> of the <u>EAST</u> line of the claim and 1 foot <u>NORTH</u> of the <u>SOUTH</u> line of the claim.

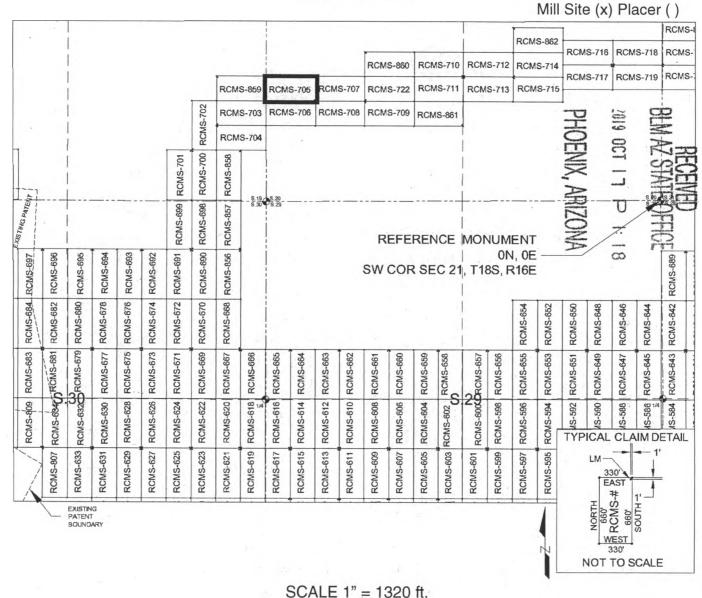
The locality of this claim with reference to some natural object or permanent monument and additional information (if any) concerning its locality are as follows:

The SOUTHEAST CORNER of the claim is located 1303 feet North and 4606 feet West from the Southwest Corner of Section 21, T18S, R16E, Gila & Salt River Meridian, Pima County, Arizona.

The undersigned, as agent for and on behalf of the locator, claims the ground as described above and as set forth on the attached claim map. This mill site claim is not intended to encroach on any private fee property or federal land that is not open for location. This mill site claim has been located for the purpose of appropriating nonmineral land (if any) chat may lie within the boundaries of the underlying lode claim(s). This mill site claim is not intended as an abandonment of the underlying lode claim(s).

DATED AND POSTED on the ground this <u>23.12</u> day of <u>September</u>, 2019.

AGENT: Darling Geomatics



MILL SITE MAP

#### The above map depicts the <u>RCMS-705</u> mill site claim, which is located in Section(s) <u>20</u>, Township <u>18 SOUTH</u>, Range <u>16 EAST</u>, Gila & Salt River Meridian, Pima County, Arizona.

- 2. The type of corner and location monuments used are as follows: <u>2"X2"X5' WOOD POSTS</u>.
- 3. <u>The SOUTHEAST CORNER of the claim is located 1303 feet North and 4606 feet West from the Southwest Corner of Section 21, T18S, R16E, Gila & Salt River Meridian, Pima County, Arizona.</u> The bearings of side lines are <u>EAST</u> and <u>WEST</u> and the bearings of the end lines are <u>NORTH</u> and <u>SOUTH</u>. Distances in feet between claim corners are 330 feet for end lines and 660 for side lines.

MC421891

T

#### LOCATION NOTICE FOR MILL SITE CLAIM

NOTICE IS HEREBY GIVEN that the RCMS-706 mill site claim

has been located by:

Rosemont Copper Company 5255 East Williams Circle Suite 1065 Tucson, Arizona 85711

BLM	K	1919	
Date	B	OCT	NB
Stamp	W,	-	STA
	ARIZ	υ	BB
	NO		H
	A	ŝ	Frf ,

-

The general course of this claim is <u>EAST TO WEST</u> and it is situated in the Rosemont Mining District in <u>Pima</u> County, Arizona. This claim is <u>660</u> feet in length and <u>330</u> feet in width, comprising approximately 5 acres. This claim is marked by five monuments, one at each corner and one at the location monument of each claim.

The location monument on which this notice is posted is situated within:

Section <u>20</u>, Township <u>18 SOUTH</u>, Range <u>16 EAST</u>, Gila & Salt River Meridian, Pima County, Arizona and this claim encompasses portions of the following quarter section(s): <u>THE SW 1/4 OF SECTION 20 & THE SE 1/4 OF SECTION</u> <u>19, T18S, R16E</u>, Gila & Salt River Meridian, Pima County, Arizona.

The location monument is set inside the <u>NORTHEAST</u> corner of the claim, approximately 1 foot <u>WEST</u> of the <u>EAST</u> line of the claim and 1 foot <u>SOUTH</u> of the <u>NORTH</u> line of the claim.

The locality of this claim with reference to some natural object or permanent monument and additional information (if any) concerning its locality are as follows:

The NORTHEAST CORNER of the claim is located 1303 feet North and 4606 feet West from the Southwest Corner of Section 21, T18S, R16E, Gila & Salt River Meridian, Pima County, Arizona.

23 day of September DATED AND POSTED on the ground this

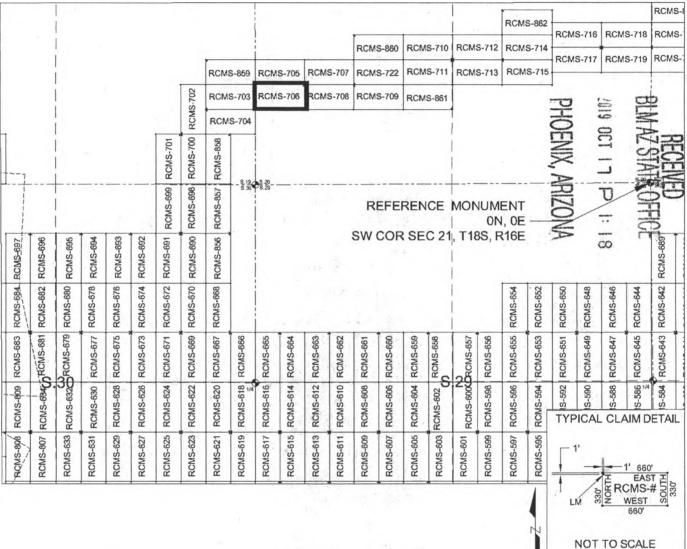
AGENT: Darling Geomatics





MILL SITE MAP

Mill Site (x) Placer ()



## SCALE 1" = 1320 ft.

- 1. The above map depicts the <u>RCMS-706</u> mill site claim, which is located in Section(s) <u>20 & 19</u>, Township <u>18 SOUTH</u>, Range <u>16 EAST</u>, Gila & Salt River Meridian, Pima County, Arizona.
- 2. The type of corner and location monuments used are as follows: <u>2"X2"X5' WOOD POSTS</u>.
- 3. <u>The NORTHEAST CORNER of the claim is located 1303 feet North and 4606 feet West from the Southwest</u> <u>Corner of Section 21, T18S, R16E, Gila & Salt River Meridian, Pima County, Arizona</u>. The bearings of side lines are <u>EAST</u> and <u>WEST</u> and the bearings of the end lines are <u>NORTH</u> and <u>SOUTH</u>. Distances in feet between claim corners are 330 feet for end lines and 660 for side lines.

MC457898

#### LOCATION NOTICE FOR MILL SITE CLAIM

NOTICE IS HEREBY GIVEN that the RCMS-707 mill site claim

has been located by:

Rosemont Copper Company 5255 East Williams Circle Suite 1065 Tucson, Arizona 85711

	6.003	Contraction of the
0	0	- Color
2	9	NA
$\times$		SO
A		BY
RZ	υ	B
0		
	-	22
	DENIX, ARIZON/	DENIX, ARIZON

5

The general course of this claim is <u>WEST TO EAST</u> and it is situated in the Rosemont Mining District in <u>Pima</u> County, Arizona. This claim is <u>660</u> feet in length and <u>330</u> feet in width, comprising approximately 5 acres. This claim is marked by five monuments, one at each corner and one at the location monument of each claim.

The location monument on which this notice is posted is situated within:

Section <u>20</u>, Township <u>18 SOUTH</u>, Range <u>16 EAST</u>, Gila & Salt River Meridian, Pima County, Arizona and this claim encompasses portions of the following quarter section(s): <u>THE SW 1/4 OF SECTION 20, T18S, R16E</u>, Gila & Salt River Meridian, Pima County, Arizona.

The location monument is set inside the <u>SOUTHWEST</u> corner of the claim, approximately 1 foot <u>EAST</u> of the <u>WEST</u> line of the claim and 1 foot <u>NORTH</u> of the <u>SOUTH</u> line of the claim.

The locality of this claim with reference to some natural object or permanent monument and additional information (if any) concerning its locality are as follows:

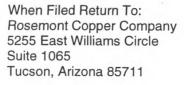
The SOUTHWEST CORNER of the claim is located 1303 feet North and 4606 feet West from the Southwest Corner of Section 21, T18S, R16E, Gila & Salt River Meridian, Pima County, Arizona.

The undersigned, as agent for and on behalf of the locator, claims the ground as described above and as set forth on the attached claim map. This mill site claim is not intended to encroach on any private fee property or federal land that that the purpose of appropriating nonmineral land (if any) that may lie within the boundaries of the underlying lode claim(s). This mill site claim is not intended as an abandonment of the underlying lode claim(s).

ENT: Darling Geomatics

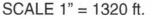
23 day of September DATED AND POSTED on the ground this





Mill Site (x) Placer () RCMS-8 RCMS-862 **RCMS-716 RCMS-718** RCMS-RCMS-860 **RCMS-710** RCMS-712 RCMS-714 **RCMS-717 RCMS-719** RCMS-RCMS-859 RCMS-705 **RCMS-707** RCMS-722 **RCMS-711** RCMS-713 RCMS-715 99 RCMS-702 RCMS-706 RCMS-708 **RCMS-703** RCMS-709 RCMS-861 RCMS-704 RCMS-700 **RCMS-858** RCMS-701 (, ARIZO XISTING PATENT U S.19 S.20 S.30 S.29 RCMS-698 RCMS-699 RCMS-857 REFERENCE MONUMENT 0N, 0E RCMS-690 RCMS-695 RCMS-693 RCMS-692 RCMS-691 **RCMS-856** RCMS-696 RCMS-694 **RCMS-689 RCMS-697** SW COR SEC 21, T18S, R16E RCMS-684 **RCMS-680 RCMS-676** RCMS-674 RCMS-672 RCMS-670 RCMS-682 **RCMS-678 RCMS-668** RCMS-642 RCMS-654 RCMS-652 RCMS-650 **RCMS-648 RCMS-646** RCMS-644 RCMS-694-7 RCMS-681 **RCMS-679 RCMS-683 RCMS-675 RCMS-669** RCMS-673 **RCMS-645** RCMS-677 RCMS-671 RCMS-667 **RCMS-666** RCMS-663 RCMS-6000RCMS-657 RCMS-655 RCMS-653 RCMS-651 **RCMS-649** RCMS-647 **RCMS-643** RCMS-662 **RCMS-659** RCMS-66t RCMS-664 RCMS-660 RCMS-658 RCMS-656 RCMS-66 S RCMS-809 **RCMS-628** RCMS-622 RCMS-618 RCMS-616 RCMS-614 RCMS-610 S-592 S-588 S-586 **RCMS-630 RCMS-626** RCMS-624 RCMS-620 **RCMS-612 RCMS-608** RCMS-606 RCMS-604 1S-590 IS-584 RCMS-598 RCMS-596 RCMS-594 RCMS-602 RCMS-632 TYPICAL CLAIM DETAIL **RCMS-629** RCMS-619 RCMS-615 **RCMS-633 RCMS-625 RCMS-623** RCMS-617 **RCMS-613** RCMS-611 RCMS-631 RCMS-621 **RCMS-609 RCMS-605** RCMS-807 RCMS-627 RCMS-607 **RCMS-603** RCMS-599 RCMS-597 RCMS-595 IM **RCMS-601** 330 EAS # RCMS-EXISTING SOUTH PATENT WEST 330 NOT TO SCALE

## MILL SITE MAP



- 1. The above map depicts the <u>RCMS-707</u> mill site claim, which is located in Section(s) <u>20</u>, Township <u>18 SOUTH</u>, Range <u>16 EAST</u>, Gila & Salt River Meridian, Pima County, Arizona.
- 2. The type of corner and location monuments used are as follows: <u>2"X2"X5' WOOD POSTS</u>.
- 3. <u>The SOUTHWEST CORNER of the claim is located 1303 feet North and 4606 feet West from the Southwest</u> <u>Corner of Section 21, T18S, R16E, Gila & Salt River Meridian, Pima County, Arizona</u>. The bearings of side lines are <u>EAST</u> and <u>WEST</u> and the bearings of the end lines are <u>NORTH</u> and <u>SOUTH</u>. Distances in feet between claim corners are 330 feet for end lines and 660 for side lines.

MC457899

#### LOCATION NOTICE FOR MILL SITE CLAIM

NOTICE IS HEREBY GIVEN that the RCMS-708 mill site claim

has been located by:

Rosemont Copper Company 5255 East Williams Circle Suite 1065 Tucson, Arizona 85711

			5	<b>CT</b> 3
BLM		王	99	E.
Date		E	3	2-
Stamp			i	SE
		T	_	圣函
	•	RIZ	σ	E9
		9		Trends of the second
		N	-	R

The general course of this claim is <u>WEST TO EAST</u> and it is situated in the Rosemont Mining District in <u>Pima</u> County, Arizona. This claim is <u>660</u> feet in length and <u>330</u> feet in width, comprising approximately 5 acres. This claim is marked by five monuments, one at each corner and one at the location monument of each claim.

The location monument on which this notice is posted is situated within:

Section <u>20</u>, Township <u>18 SOUTH</u>, Range <u>16 EAST</u>, Gila & Salt River Meridian, Pima County, Arizona and this claim encompasses portions of the following quarter section(s): <u>THE SW 1/4 OF SECTION 20, T18S, R16E</u>, Gila & Salt River Meridian, Pima County, Arizona.

The location monument is set inside the <u>NORTHWEST</u> corner of the claim, approximately 1 foot <u>EAST</u> of the <u>WEST</u> line of the claim and 1 foot <u>SOUTH</u> of the <u>NORTH</u> line of the claim.

The locality of this claim with reference to some natural object or permanent monument and additional information (if any) concerning its locality are as follows:

The NORTHWEST CORNER of the claim is located 1303 feet North and 4606 feet West from the Southwest Corner of Section 21, T18S, R16E, Gila & Salt River Meridian, Pima County, Arizona.

23dd day of September, 2019. DATED AND POSTED on the ground this

ENT: Darling Geomatics






D THE

0

----

When Filed Return To: **Rosemont Copper Company** 5255 East Williams Circle Suite 1065 Tucson, Arizona 85711



MILL SITE MAP

- The above map depicts the RCMS-708 mill site claim, which is located in Section(s) 20, Township 18 SOUTH Range 16 EAST, Gila & Salt River Meridian, Pima County, Arizona.
- The type of corner and location monuments used are as follows: 2"X2"X5' WOOD POSTS. 2.
- 3. The NORTHWEST CORNER of the claim is located 1303 feet North and 4606 feet West from the Southwest Corner of Section 21, T18S, R16E, Gila & Salt River Meridian, Pima County, Arizona. The bearings of side lines are EAST and WEST and the bearings of the end lines are NORTH and SOUTH. Distances in feet between claim corners are 330 feet for end lines and 660 for side lines.

#### LOCATION NOTICE FOR MILL SITE CLAIM

NOTICE IS HEREBY GIVEN that the RCMS-709 mill site claim

has been located by:

Rosemont Copper Company 5255 East Williams Circle Suite 1065 Tucson, Arizona 85711

				Same Same
BLM		꾿		
		0	0	
Date			2	N R
Stamp		$\geq$		Sig:
	*.	APIZ	υ	
		0		ż
			-	िन्न

The general course of this claim is <u>WEST TO EAST</u> and it is situated in the Rosemont Mining District in <u>Pima</u> County, Arizona. This claim is <u>660</u> feet in length and <u>330</u> feet in width, comprising approximately 5 acres. This claim is marked by five monuments, one at each corner and one at the location monument of each claim.

The location monument on which this notice is posted is situated within:

Section <u>20</u>, Township <u>18 SOUTH</u>, Range <u>16 EAST</u>, Gila & Salt River Meridian, Pima County, Arizona and this claim encompasses portions of the following quarter section(s): <u>THE SW 1/4 OF SECTION 20, T18S, R16E</u>, Gila & Salt River Meridian, Pima County, Arizona.


The location monument is set inside the <u>NORTHWEST</u> corner of the claim, approximately 1 foot <u>EAST</u> of the <u>WEST</u> line of the claim and 1 foot <u>SOUTH</u> of the <u>NORTH</u> line of the claim.

The locality of this claim with reference to some natural object or permanent monument and additional information (if any) concerning its locality are as follows:

 Section 21, T18S, R16E, Gila & Salt River Meridian, Pima County, Arizona.

23rd day of September DATED AND POSTED on the ground this

ENT: Darling Geomatics



MILL SITE MAP

## SCALE 1" = 1320 ft.

- 1. The above map depicts the <u>RCMS-709</u> mill site claim, which is located in Section(s) <u>20</u>, Township <u>18 SOUTH</u>, Range <u>16 EAST</u>, Gila & Salt River Meridian, Pima County, Arizona.
- 2. The type of corner and location monuments used are as follows: <u>2"X2"X5' WOOD POSTS</u>.
- 3. <u>The NORTHWEST CORNER of the claim is located 1303 feet North and 3946 feet West from the Southwest Corner of Section 21, T18S, R16E, Gila & Salt River Meridian, Pima County, Arizona</u>. The bearings of side lines are <u>EAST</u> and <u>WEST</u> and the bearings of the end lines are <u>NORTH</u> and <u>SOUTH</u>. Distances in feet between claim corners are 330 feet for end lines and 660 for side lines.

MC457901

#### LOCATION NOTICE FOR MILL SITE CLAIM

NOTICE IS HEREBY GIVEN that the RCMS-710 mill site claim

has been located by:

Rosemont Copper Company 5255 East Williams Circle Suite 1065 Tucson, Arizona 85711

	-0	12	8
BLM	王	-	
Date	m	OCT	2
Stamp		-1	SE
	$\sim$		SH
	P		TA
		υ	00
	0		
			8
		-0	

The general course of this claim is <u>EAST TO WEST</u> and it is situated in the Rosemont Mining District in <u>Pima</u> County, Arizona. This claim is <u>660</u> feet in length and <u>330</u> feet in width, comprising approximately 5 acres. This claim is marked by five monuments, one at each corner and one at the location monument of each claim.

The location monument on which this notice is posted is situated within:

Section <u>20</u>, Township <u>18 SOUTH</u>, Range <u>16 EAST</u>, Gila & Salt River Meridian, Pima County, Arizona and this claim encompasses portions of the following quarter section(s): <u>THE SW 1/4 OF SECTION 20 & THE SE 1/4 OF SECTION</u> <u>20, T18S, R16E</u>, Gila & Salt River Meridian, Pima County, Arizona.

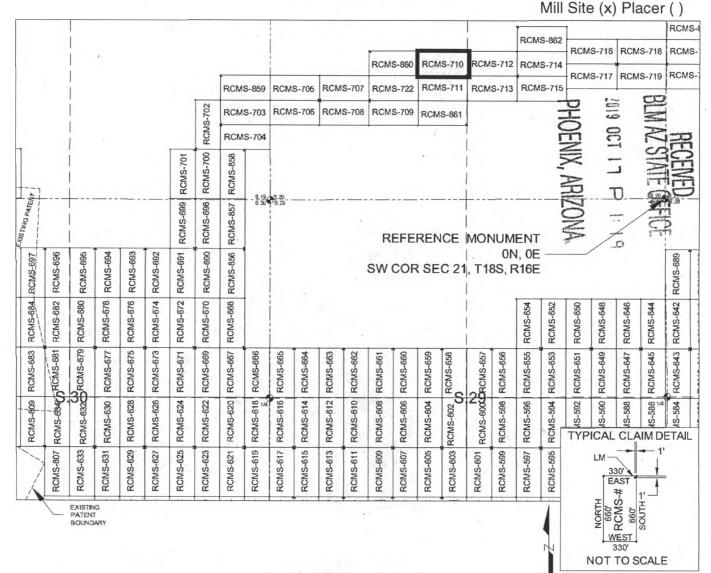
The location monument is set inside the <u>SOUTHEAST</u> corner of the claim, approximately 1 foot <u>WEST</u> of the <u>EAST</u> line of the claim and 1 foot <u>NORTH</u> of the <u>SOUTH</u> line of the claim.

The locality of this claim with reference to some natural object or permanent monument and additional information (if any) concerning its locality are as follows:

The SOUTHEAST CORNER of the claim is located 1633 feet North and 2626 feet West from the Southwest Corner of Section 21, T18S, R16E, Gila & Salt River Meridian, Pima County, Arizona.

23th day of September DATED AND POSTED on the ground this

**Darling Geomatics** 



MILL SITE MAP

# SCALE 1" = 1320 ft.

- 1. The above map depicts the <u>RCMS-710</u> mill site claim, which is located in Section(s) <u>20</u>, Township <u>18 SOUTH</u>, Range <u>16 EAST</u>, Gila & Salt River Meridian, Pima County, Arizona.
- 2. The type of corner and location monuments used are as follows: <u>2"X2"X5' WOOD POSTS</u>.
- 3. <u>The SOUTHEAST CORNER of the claim is located 1633 feet North and 2626 feet West from the Southwest</u> <u>Corner of Section 21, T18S, R16E, Gila & Salt River Meridian, Pima County, Arizona</u>. The bearings of side lines are <u>EAST</u> and <u>WEST</u> and the bearings of the end lines are <u>NORTH</u> and <u>SOUTH</u>. Distances in feet between claim corners are 330 feet for end lines and 660 for side lines.

MC457902

#### LOCATION NOTICE FOR MILL SITE CLAIM

NOTICE IS HEREBY GIVEN that the RCMS-711 mill site claim

has been located by:

Rosemont Copper Company 5255 East Williams Circle Suite 1065 Tucson, Arizona 85711

BLM Date Stamp	PHOENIX, ARIZONA	Jais OCLIJ DI: 14	RECEIVED BLM AZ STATE OFFICE
----------------------	------------------	-------------------	---------------------------------

The general course of this claim is <u>EAST TO WEST</u> and it is situated in the Rosemont Mining District in <u>Pima</u> County, Arizona. This claim is <u>660</u> feet in length and <u>330</u> feet in width, comprising approximately 5 acres. This claim is marked by five monuments, one at each corner and one at the location monument of each claim.

The location monument on which this notice is posted is situated within:

Section <u>20</u>, Township <u>18 SOUTH</u>, Range <u>16 EAST</u>, Gila & Salt River Meridian, Pima County, Arizona and this claim encompasses portions of the following quarter section(s): <u>THE SW 1/4 OF SECTION 20 & THE SE 1/4 OF SECTION</u> <u>20, T18S, R16E</u>, Gila & Salt River Meridian, Pima County, Arizona.

The location monument is set inside the <u>NORTHEAST</u> corner of the claim, approximately 1 foot <u>WEST</u> of the <u>EAST</u> line of the claim and 1 foot <u>SOUTH</u> of the <u>NORTH</u> line of the claim.

The locality of this claim with reference to some natural object or permanent monument and additional information (if any) concerning its locality are as follows:

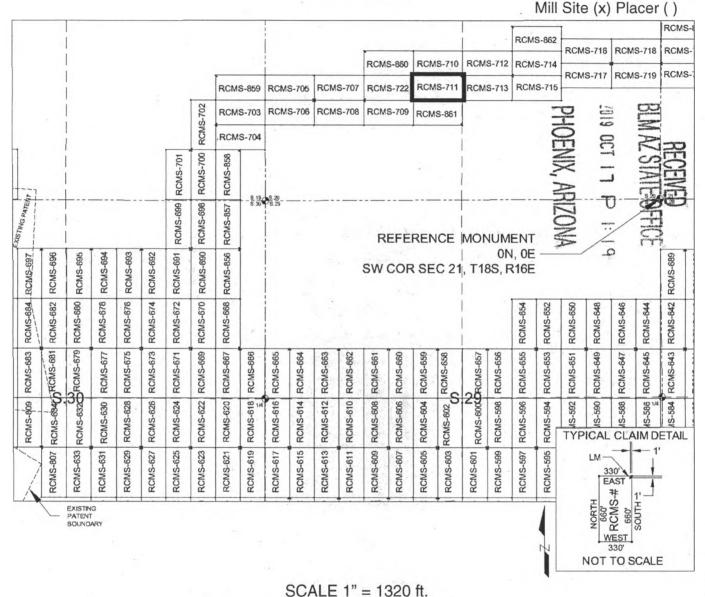
<u>The NORTHEAST CORNER of the claim is located 1633 feet North and 2626 feet West from the Southwest Corner of</u> <u>Section 21, T18S, R16E, Gila & Salt River Meridian, Pima County, Arizona.</u>

The undersigned, as agent for and on behalf of the locator, claims the ground as described above and as set forth on the attached claim map. This mill site claim is not intended to encroach on any private fee property or federal land that is not open for location. This mill site claim has been located for the purpose of appropriating nonmineral land (if any) that may lie within the boundaries of the underlying lode claim(s). This mill site claim is not intended as an abandonment of the underlying lode claim(s).

DATED AND POSTED on the ground this \_2312 day of September

**Darling Geomatics** 

w



# MILL SITE MAP

1. The above map depicts the <u>RCMS-711</u> mill site claim, which is located in Section(s) <u>20</u>, Township <u>18 SOUTH</u>, Range <u>16 EAST</u>, Gila & Salt River Meridian, Pima County, Arizona.

- 2. The type of corner and location monuments used are as follows: <u>2"X2"X5' WOOD POSTS</u>.
- 3. <u>The NORTHEAST CORNER of the claim is located 1633 feet North and 2626 feet West from the Southwest</u> <u>Corner of Section 21, T18S, R16E, Gila & Salt River Meridian, Pima County, Arizona</u>. The bearings of side lines are <u>EAST</u> and <u>WEST</u> and the bearings of the end lines are <u>NORTH</u> and <u>SOUTH</u>. Distances in feet between claim corners are 330 feet for end lines and 660 for side lines.

MC457903

#### LOCATION NOTICE FOR MILL SITE CLAIM

NOTICE IS HEREBY GIVEN that the RCMS-712 mill site claim

has been located by:

Rosemont Copper Company 5255 East Williams Circle Suite 1065 Tucson, Arizona 85711

BLM	목	1819	BIN
Date	B	30	Ra
Stamp			30
	P	-	NU
	RIZ	υ	EE
	9		H
	A	-	Fri

The general course of this claim is WEST TO EAST and it is situated in the Rosemont Mining District in Pima County, Arizona. This claim is 660 feet in length and 330 feet in width, comprising approximately 5 acres. This claim is marked by five monuments, one at each corner and one at the location monument of each claim.

The location monument on which this notice is posted is situated within:

Section 20, Township 18 SOUTH, Range 16 EAST, Gila & Salt River Meridian, Pima County, Arizona and this claim encompasses portions of the following quarter section(s): THE SE 1/4 OF SECTION 20, T18S, R16E, Gila & Salt River Meridian, Pima County, Arizona.

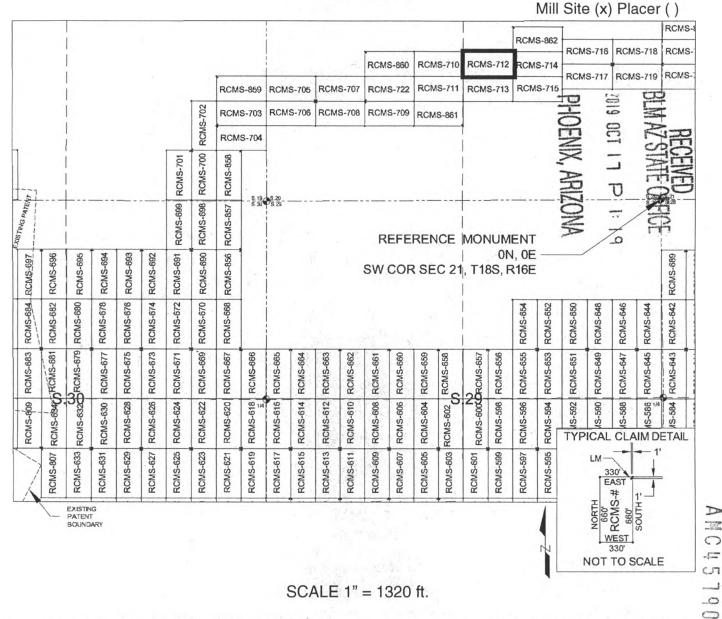
The location monument is set inside the SOUTHWEST corner of the claim, approximately 1 foot EAST of the WEST line of the claim and 1 foot NORTH of the SOUTH line of the claim.

The locality of this claim with reference to some natural object or permanent monument and additional information (if any) concerning its locality are as follows:

The SOUTHWEST CORNER of the claim is located 1633 feet North and 2626 feet West from the Southwest Corner of 0 Section 21, T18S, R16E, Gila & Salt River Meridian, Pima County, Arizona. -5-

DATED AND POSTED on the ground this 23dd day of September

AGENT: Darling Geomatics



MILL SITE MAP

- The above map depicts the <u>RCMS-712</u> mill site claim, which is located in Section(s) <u>20</u>, Township <u>18 SOUTH</u> Range <u>16 EAST</u>, Gila & Salt River Meridian, Pima County, Arizona.
- 2. The type of corner and location monuments used are as follows: 2"X2"X5' WOOD POSTS.
- 3. <u>The SOUTHWEST CORNER of the claim is located 1633 feet North and 2626 feet West from the Southwest</u> <u>Corner of Section 21, T18S, R16E, Gila & Salt River Meridian, Pima County, Arizona</u>. The bearings of side lines are <u>EAST</u> and <u>WEST</u> and the bearings of the end lines are <u>NORTH</u> and <u>SOUTH</u>. Distances in feet between claim corners are 330 feet for end lines and 660 for side lines.

#### LOCATION NOTICE FOR MILL SITE CLAIM

NOTICE IS HEREBY GIVEN that the RCMS-713 mill site claim

has been located by:

Rosemont Copper Company 5255 East Williams Circle Suite 1065 Tucson, Arizona 85711

BLM	공	6107	
Date	Ē	001	NB
Stamp	X		SG
	P	-	<b>A</b>
	R	υ	00
	0		世
	A		1-1-1

0

The general course of this claim is <u>WEST TO EAST</u> and it is situated in the Rosemont Mining District in <u>Pima</u> County, Arizona. This claim is <u>660</u> feet in length and <u>330</u> feet in width, comprising approximately 5 acres. This claim is marked by five monuments, one at each corner and one at the location monument of each claim.

The location monument on which this notice is posted is situated within:

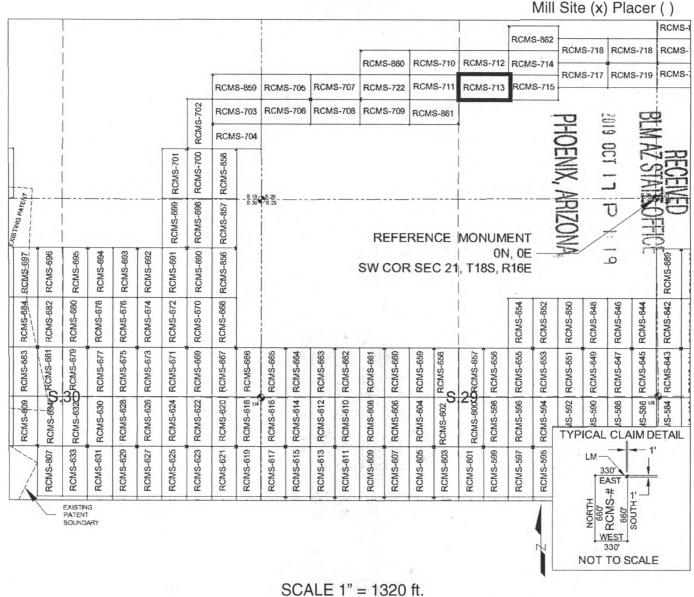
Section <u>20</u>, Township <u>18 SOUTH</u>, Range <u>16 EAST</u>, Gila & Salt River Meridian, Pima County, Arizona and this claim encompasses portions of the following quarter section(s): <u>THE SE 1/4 OF SECTION 20, T18S, R16E</u>, Gila & Salt River Meridian, Pima County, Arizona.

The location monument is set inside the <u>NORTHWEST</u> corner of the claim, approximately 1 foot <u>EAST</u> of the <u>WEST</u> line of the claim and 1 foot <u>SOUTH</u> of the <u>NORTH</u> line of the claim.

The locality of this claim with reference to some natural object or permanent monument and additional information (if any) concerning its locality are as follows:

The NORTHWEST CORNER of the claim is located 1633 feet North and 2626 feet West from the Southwest Corner of Section 21, T18S, R16E, Gila & Salt River Meridian, Pima County, Arizona.

DATED AND POSTED on the ground this 23rd day of September, 2019.



MILL SITE MAP

TD

IS

0 500

CJT

0 CM

1 0...

- 1. The above map depicts the <u>RCMS-713</u> mill site claim, which is located in Section(s) 20, Township 18 SOUTH, Range 16 EAST, Gila & Salt River Meridian, Pima County, Arizona.
- 2. The type of corner and location monuments used are as follows: 2"X2"X5' WOOD POSTS.
- 3. The NORTHWEST CORNER of the claim is located 1633 feet North and 2626 feet West from the Southwest Corner of Section 21, T18S, R16E, Gila & Salt River Meridian, Pima County, Arizona. The bearings of side lines are EAST and WEST and the bearings of the end lines are NORTH and SOUTH. Distances in feet between claim corners are 330 feet for end lines and 660 for side lines.

#### LOCATION NOTICE FOR MILL SITE CLAIM

NOTICE IS HEREBY GIVEN that the RCMS-714 mill site claim

has been located by:

Rosemont Copper Company 5255 East Williams Circle Suite 1065 Tucson, Arizona 85711

BLM	PHOE	2019 0	AWIR
Date	2	OCT	い現
Stamp	X, F	_	NAME OF COLUMN
	HIZ	υ	
	0		主
	5	-	rtí.

7 DEC

0

S

0 0

The general course of this claim is WEST TO EAST and it is situated in the Rosemont Mining District in Pima County, Arizona. This claim is 660 feet in length and 330 feet in width, comprising approximately 5 acres. This claim is marked by five monuments, one at each corner and one at the location monument of each claim.

The location monument on which this notice is posted is situated within:

Section 20, Township 18 SOUTH, Range 16 EAST, Gila & Salt River Meridian, Pima County, Arizona and this claim encompasses portions of the following guarter section(s): THE SE 1/4 OF SECTION 20, T18S, R16E, Gila & Salt River Meridian, Pima County, Arizona.

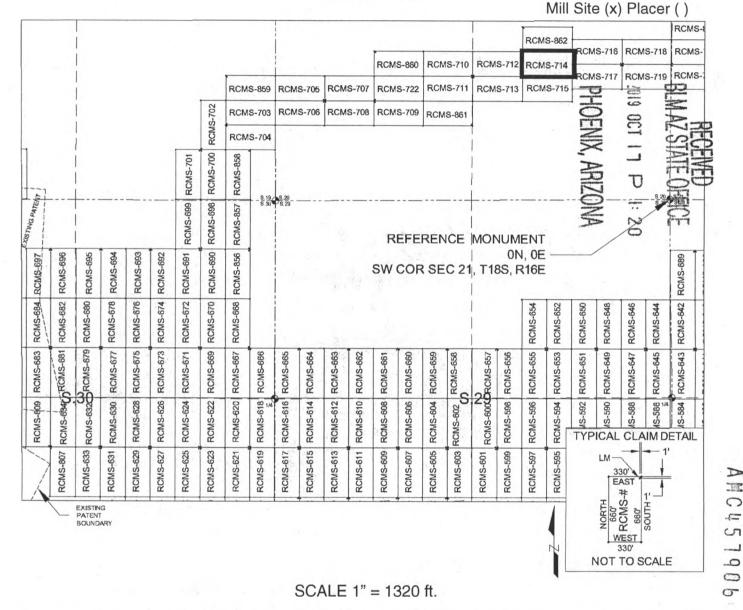
The location monument is set inside the SOUTHWEST corner of the claim, approximately 1 foot EAST of the WEST line of the claim and 1 foot NORTH of the SOUTH line of the claim.

The locality of this claim with reference to some natural object or permanent monument and additional information (if any) concerning its locality are as follows:

The SOUTHWEST CORNER of the claim is located 1633 feet North and 1966 feet West from the Southwest Corner of Section 21, T18S, R16E, Gila & Salt River Meridian, Pima County, Arizona.

DATED AND POSTED on the ground this 23th day of September

AGENT: Darling Geomatics



MILL SITE MAP

- 1. The above map depicts the <u>RCMS-714</u> mill site claim, which is located in Section(s) <u>20</u>, Township <u>18 SOUTH</u>, Range <u>16 EAST</u>, Gila & Salt River Meridian, Pima County, Arizona.
- 2. The type of corner and location monuments used are as follows: <u>2"X2"X5' WOOD POSTS</u>.
- 3. <u>The SOUTHWEST CORNER of the claim is located 1633 feet North and 1966 feet West from the Southwest Corner of Section 21, T18S, R16E, Gila & Salt River Meridian, Pima County, Arizona</u>. The bearings of side lines are <u>EAST</u> and <u>WEST</u> and the bearings of the end lines are <u>NORTH</u> and <u>SOUTH</u>. Distances in feet between claim corners are 330 feet for end lines and 660 for side lines.

#### LOCATION NOTICE FOR MILL SITE CLAIM

NOTICE IS HEREBY GIVEN that the RCMS-715 mill site claim

has been located by:

Rosemont Copper Company 5255 East Williams Circle Suite 1065 Tucson, Arizona 85711

BLM Date Stamp	PHOENIX,	2019 OCT 17	RECEN BLM AZ STAT
Stamp	ARIZONA	P 1:20	NED TE OFFICE

A

04

S

0

The general course of this claim is <u>WEST TO EAST</u> and it is situated in the Rosemont Mining District in <u>Pima</u> County, Arizona. This claim is <u>660</u> feet in length and <u>330</u> feet in width, comprising approximately 5 acres. This claim is marked by five monuments, one at each corner and one at the location monument of each claim.

The location monument on which this notice is posted is situated within:

Section <u>20</u>, Township <u>18 SOUTH</u>, Range <u>16 EAST</u>, Gila & Salt River Meridian, Pima County, Arizona and this claim encompasses portions of the following quarter section(s): <u>THE SE 1/4 OF SECTION 20, T18S, R16E</u>, Gila & Salt River Meridian, Pima County, Arizona.

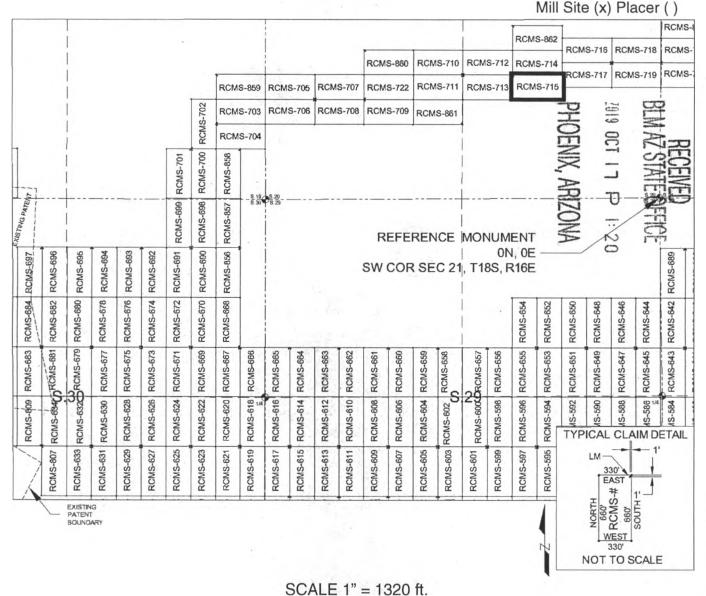
The location monument is set inside the <u>NORTHWEST</u> corner of the claim, approximately 1 foot <u>EAST</u> of the <u>WEST</u> line of the claim and 1 foot <u>SOUTH</u> of the <u>NORTH</u> line of the claim.

The locality of this claim with reference to some natural object or permanent monument and additional information (if any) concerning its locality are as follows:

The NORTHWEST CORNER of the claim is located 1633 feet North and 1966 feet West from the Southwest Corner of Section 21, T18S, R16E, Gila & Salt River Meridian, Pima County, Arizona.

23 day of September DATED AND POSTED on the ground this

IT: Darling Geomatics



MILL SITE MAP

- 1. The above map depicts the <u>RCMS-715</u> mill site claim, which is located in Section(s) <u>20</u>, Township <u>18 SOUTH</u>, Range <u>16 EAST</u>, Gila & Salt River Meridian, Pima County, Arizona.
- 2. The type of corner and location monuments used are as follows: <u>2"X2"X5' WOOD POSTS</u>.
- 3. <u>The NORTHWEST CORNER of the claim is located 1633 feet North and 1966 feet West from the Southwest</u> <u>Corner of Section 21, T18S, R16E, Gila & Salt River Meridian, Pima County, Arizona</u>. The bearings of side lines are <u>EAST</u> and <u>WEST</u> and the bearings of the end lines are <u>NORTH</u> and <u>SOUTH</u>. Distances in feet between claim corners are 330 feet for end lines and 660 for side lines.

MC457907

#### LOCATION NOTICE FOR MILL SITE CLAIM

NOTICE IS HEREBY GIVEN that the RCMS-716 mill site claim

has been located by:

Rosemont Copper Company 5255 East Williams Circle Suite 1065 Tucson, Arizona 85711

BLM Date Stamp
----------------------

630

The general course of this claim is <u>EAST TO WEST</u> and it is situated in the Rosemont Mining District in <u>Pima</u> County, Arizona. This claim is <u>660</u> feet in length and <u>330</u> feet in width, comprising approximately 5 acres. This claim is marked by five monuments, one at each corner and one at the location monument of each claim.

The location monument on which this notice is posted is situated within:

Section <u>20</u>, Township <u>18 SOUTH</u>, Range <u>16 EAST</u>, Gila & Salt River Meridian, Pima County, Arizona and this claim encompasses portions of the following quarter section(s): <u>THE SE 1/4 OF SECTION 20, T18S, R16E</u>, Gila & Salt River Meridian, Pima County, Arizona.

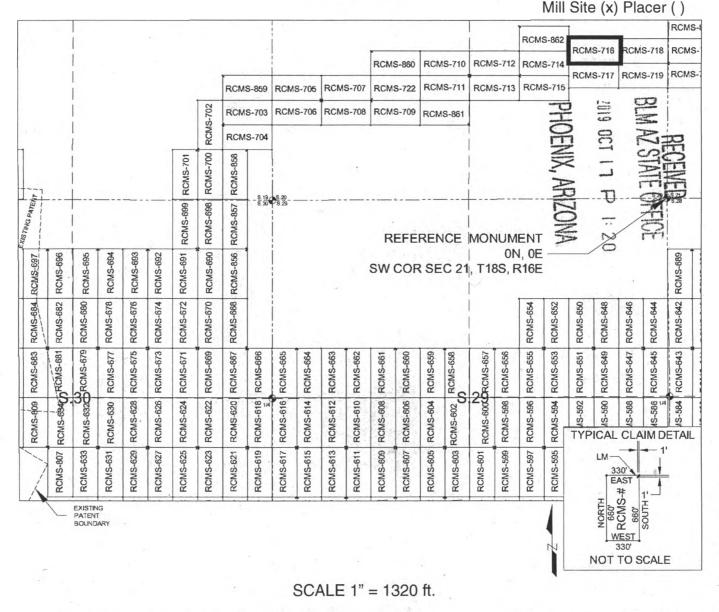
The location monument is set inside the <u>SOUTHEAST</u> corner of the claim, approximately 1 foot <u>WEST</u> of the <u>EAST</u> line of the claim and 1 foot <u>NORTH</u> of the <u>SOUTH</u> line of the claim.

The locality of this claim with reference to some natural object or permanent monument and additional information (if any) concerning its locality are as follows:

The SOUTHEAST CORNER of the claim is located 1798 feet North and 646 feet West from the Southwest Corner of Section 21, T18S, R16E, Gila & Salt River Meridian, Pima County, Arizona.

DATED AND POSTED on the ground this 231d day of September

Juli Darling Geomatics



MILL SITE MAP

 The above map depicts the <u>RCMS-716</u> mill site claim, which is located in Section(s) <u>20</u>, Township <u>18 SOUTH</u>, Range <u>16 EAST</u>, Gila & Salt River Meridian, Pima County, Arizona.

D

JES

0

-----

S

-0

80

- 2. The type of corner and location monuments used are as follows: 2"X2"X5' WOOD POSTS.
- The SOUTHEAST CORNER of the claim is located 1798 feet North and 646 feet West from the Southwest Corner of Section 21, T18S, R16E, Gila & Salt River Meridian, Pima County, Arizona. The bearings of side lines are EAST and WEST and the bearings of the end lines are NORTH and SOUTH. Distances in feet between claim corners are 330 feet for end lines and 660 for side lines.

#### LOCATION NOTICE FOR MILL SITE CLAIM

NOTICE IS HEREBY GIVEN that the RCMS-717 mill site claim

has been located by:

Rosemont Copper Company 5255 East Williams Circle Suite 1065 Tucson, Arizona 85711

BLM Date Stamp	PHOENIX, ARI	IN CT IT P	RECEIVED BLM AZ STATE C
	ZONA	1:20	FICE

D

CL

сл Ц

0

0 9

The general course of this claim is <u>EAST TO WEST</u> and it is situated in the Rosemont Mining District in <u>Pima</u> County, Arizona. This claim is <u>660</u> feet in length and <u>330</u> feet in width, comprising approximately 5 acres. This claim is marked by five monuments, one at each corner and one at the location monument of each claim.

The location monument on which this notice is posted is situated within:

Section <u>20</u>, Township <u>18 SOUTH</u>, Range <u>16 EAST</u>, Gila & Salt River Meridian, Pima County, Arizona and this claim encompasses portions of the following quarter section(s): <u>THE SE 1/4 OF SECTION 20, T18S, R16E</u>, Gila & Salt River Meridian, Pima County, Arizona.

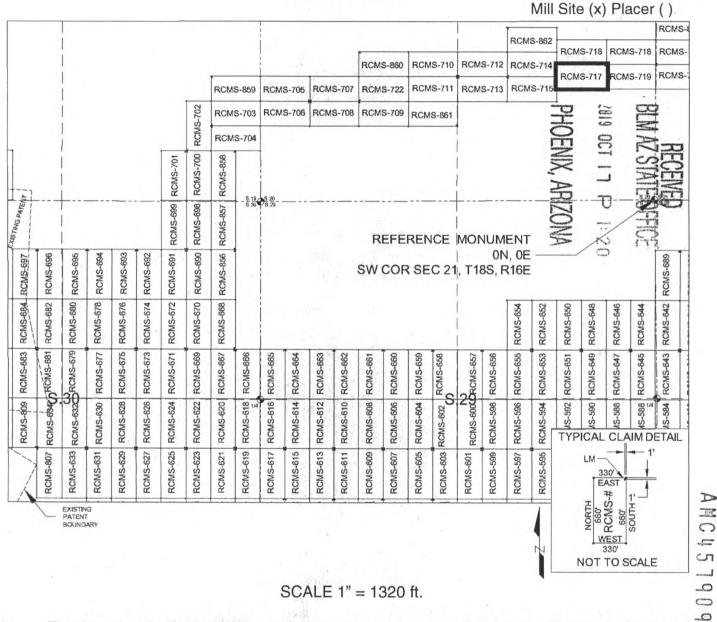
The location monument is set inside the <u>NORTHEAST</u> corner of the claim, approximately 1 foot <u>WEST</u> of the <u>EAST</u> line of the claim and 1 foot <u>SOUTH</u> of the <u>NORTH</u> line of the claim.

The locality of this claim with reference to some natural object or permanent monument and additional information (if any) concerning its locality are as follows:

The NORTHEAST CORNER of the claim is located 1798 feet North and 646 feet West from the Southwest Corner of Section 21, T18S, R16E, Gila & Salt River Meridian, Pima County, Arizona.

DATED AND POSTED on the ground this 23rd day of September

AGENT: Darling Geomatics



MILL SITE MAP

The above map depicts the RCMS-717 mill site claim, which is located in Section(s) 20, Township 18 SOUTH, 1. Range 16 EAST, Gila & Salt River Meridian, Pima County, Arizona.

D

Ter

1

- 2. The type of corner and location monuments used are as follows: 2"X2"X5' WOOD POSTS.
- 3. The NORTHEAST CORNER of the claim is located 1798 feet North and 646 feet West from the Southwest Corner of Section 21, T18S, R16E, Gila & Salt River Meridian, Pima County, Arizona. The bearings of side lines are EAST and WEST and the bearings of the end lines are NORTH and SOUTH. Distances in feet between claim corners are 330 feet for end lines and 660 for side lines.

#### LOCATION NOTICE FOR MILL SITE CLAIM

NOTICE IS HEREBY GIVEN that the <u>RCMS-718</u> mill site claim

has been located by:

Rosemont Copper Company 5255 East Williams Circle Suite 1065 Tucson, Arizona 85711

BLM Date Stamp
----------------------

102

The general course of this claim is <u>WEST TO EAST</u> and it is situated in the Rosemont Mining District in <u>Pima</u> County, Arizona. This claim is <u>660</u> feet in length and <u>330</u> feet in width, comprising approximately 5 acres. This claim is marked by five monuments, one at each corner and one at the location monument of each claim.

The location monument on which this notice is posted is situated within:

Section <u>20</u>, Township <u>18 SOUTH</u>, Range <u>16 EAST</u>, Gila & Salt River Meridian, Pima County, Arizona and this claim encompasses portions of the following quarter section(s): <u>THE SE 1/4 OF SECTION 20, T18S, R16E</u>, Gila & Salt River Meridian, Pima County, Arizona.

The location monument is set inside the <u>SOUTHWEST</u> corner of the claim, approximately 1 foot <u>EAST</u> of the <u>WEST</u> line of the claim and 1 foot <u>NORTH</u> of the <u>SOUTH</u> line of the claim.

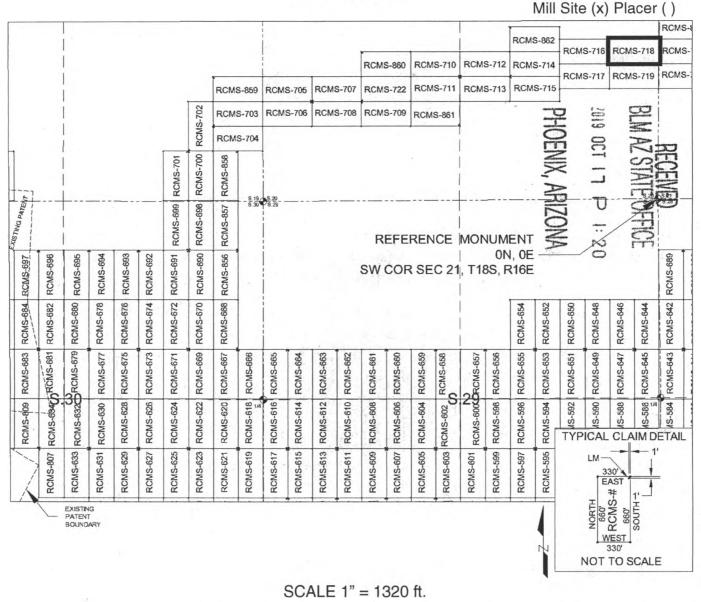
The locality of this claim with reference to some natural object or permanent monument and additional information (if any) concerning its locality are as follows:

The SOUTHWEST CORNER of the claim is located 1798 feet North and 646 feet West from the Southwest Corner of Section 21, T18S, R16E, Gila & Salt River Meridian, Pima County, Arizona.

The undersigned, as agent for and on behalf of the locator, claims the ground as described above and as set forth on on the attached claim map. This mill site claim is not intended to encroach on any private fee property or federal land that is not open for location. This mill site claim has been located for the purpose of appropriating nonmineral land (if any) that may lie within the boundaries of the underlying lode claim(s). This mill site claim is not intended as an abandonment of the underlying lode claim(s).

23/1 day of September DATED AND POSTED on the ground this

AGENT: Darling Geomatics



MILL SITE MAP

- 1. The above map depicts the <u>RCMS-718</u> mill site claim, which is located in Section(s) <u>20</u>, Township <u>18 SOUTH</u>, Range <u>16 EAST</u>, Gila & Salt River Meridian, Pima County, Arizona.
- 2. The type of corner and location monuments used are as follows: <u>2"X2"X5' WOOD POSTS</u>.
- 3. <u>The SOUTHWEST CORNER of the claim is located 1798 feet North and 646 feet West from the Southwest</u> <u>Corner of Section 21, T18S, R16E, Gila & Salt River Meridian, Pima County, Arizona</u>. The bearings of side lines are <u>EAST</u> and <u>WEST</u> and the bearings of the end lines are <u>NORTH</u> and <u>SOUTH</u>. Distances in feet between claim corners are 330 feet for end lines and 660 for side lines.

0

AM

#### LOCATION NOTICE FOR MILL SITE CLAIM

NOTICE IS HEREBY GIVEN that the RCMS-719 mill site claim

has been located by:

Rosemont Copper Company 5255 East Williams Circle Suite 1065 Tucson, Arizona 85711

BLM	문	6107	BLM
Date	Ē	130	NB
Stamp	IX,		SR
	AA		<b>H</b> R
	Z	U	20
	S		3
		20	6.4.3

5----

The general course of this claim is <u>WEST TO EAST</u> and it is situated in the Rosemont Mining District in <u>Pima</u> County, Arizona. This claim is <u>660</u> feet in length and <u>330</u> feet in width, comprising approximately 5 acres. This claim is marked by five monuments, one at each corner and one at the location monument of each claim.

The location monument on which this notice is posted is situated within:

Section <u>20</u>, Township <u>18 SOUTH</u>, Range <u>16 EAST</u>, Gila & Salt River Meridian, Pima County, Arizona and this claim encompasses portions of the following quarter section(s): <u>THE SE 1/4 OF SECTION 20 & THE SW 1/4 OF SECTION</u> <u>21, T18S, R16E</u>, Gila & Salt River Meridian, Pima County, Arizona.

The location monument is set inside the <u>NORTHWEST</u> corner of the claim, approximately 1 foot <u>EAST</u> of the <u>WEST</u> line of the claim and 1 foot <u>SOUTH</u> of the <u>NORTH</u> line of the claim.

The locality of this claim with reference to some natural object or permanent monument and additional information (if any) concerning its locality are as follows:

The NORTHWEST CORNER of the claim is located 1798 feet North and 646 feet West from the Southwest Corner of Section 21, T18S, R16E, Gila & Salt River Meridian, Pima County, Arizona.

The undersigned, as agent for and on behalf of the locator, claims the ground as described above and as set forth on the attached claim map. This mill site claim is not intended to encroach on any private fee property or federal land that is not open for location. This mill site claim has been located for the purpose of appropriating nonmineral land (if any) that may lie within the boundaries of the underlying lode claim(s). This mill site claim is not intended as an abandonment of the underlying lode claim(s).


231d day of September, 2019. DATED AND POSTED on the ground this

by On

AGENT: Darling Geomatics







MILL SITE MAP

1. The above map depicts the <u>RCMS-719</u> mill site claim, which is located in Section(s) <u>20 & 21</u>, Township <u>18 SOUTH</u>, Range <u>16 EAST</u>, Gila & Salt River Meridian, Pima County, Arizona.

- 2. The type of corner and location monuments used are as follows: 2"X2"X5' WOOD POSTS.
- 3. <u>The NORTHWEST CORNER of the claim is located 1798 feet North and 646 feet West from the Southwest</u> <u>Corner of Section 21, T18S, R16E, Gila & Salt River Meridian, Pima County, Arizona</u>. The bearings of side lines are <u>EAST</u> and <u>WEST</u> and the bearings of the end lines are <u>NORTH</u> and <u>SOUTH</u>. Distances in feet between claim corners are 330 feet for end lines and 660 for side lines.

MC457911

#### LOCATION NOTICE FOR MILL SITE CLAIM

NOTICE IS HEREBY GIVEN that the RCMS-720 mill site claim

has been located by:

Rosemont Copper Company 5255 East Williams Circle Suite 1065 Tucson, Arizona 85711

PHOENIX, ARIZONA	2019 OCT 17 P 1: 21	RECEIVED BLM AZ STATE OFFICE
	PHOENIX, ARIZONA	HOENIX, ARIZON

D

THE

0 ------

5

The general course of this claim is WEST TO EAST and it is situated in the Rosemont Mining District in Pima County, Arizona. This claim is 660 feet in length and 330 feet in width, comprising approximately 5 acres. This claim is marked by five monuments, one at each corner and one at the location monument of each claim.

The location monument on which this notice is posted is situated within:

Section 21, Township 18 SOUTH, Range 16 EAST, Gila & Salt River Meridian, Pima County, Arizona and this claim encompasses portions of the following guarter section(s): THE SE 1/4 OF SECTION 20 & THE SW 1/4 OF SECTION 21, T18S, R16E, Gila & Salt River Meridian, Pima County, Arizona.

The location monument is set inside the SOUTHWEST corner of the claim, approximately 1 foot EAST of the WEST line of the claim and 1 foot NORTH of the SOUTH line of the claim.

The locality of this claim with reference to some natural object or permanent monument and additional information (if any) concerning its locality are as follows:

The SOUTHWEST CORNER of the claim is located 1798 feet North and 14 feet East from the Southwest Corner of Section 21, T18S, R16E, Gila & Salt River Meridian, Pima County, Arizona.

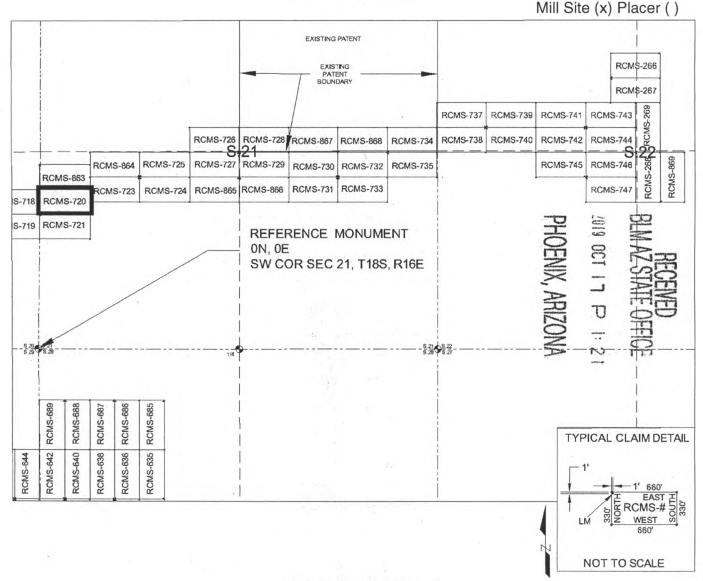
\_ The undersigned, as agent for and on behalf of the locator, claims the ground as described above and as set forth on 0 the attached claim map. This mill site claim is not intended to encroach on any private fee property or federal land that is not open for location. This mill site claim has been located for the purpose of appropriating nonmineral land (if any) that may lie within the boundaries of the underlying lode claim(s). This mill site claim is not intended as an abandonment of the underlying lode claim(s).

DATED AND POSTED on the ground this \_2312 day of September

**ENT: Darling Geomatics** 







MILL SITE MAP

# 1. The above map depicts the <u>RCMS-720</u> mill site claim, which is located in Section(s) <u>20 & 21</u>, Township <u>18 SOUTH</u>, Range <u>16 EAST</u>, Gila & Salt River Meridian, Pima County, Arizona.

SCALE 1" = 1320 ft.

- 2. The type of corner and location monuments used are as follows: <u>2"X2"X5' WOOD POSTS</u>.
- <u>The SOUTHWEST CORNER of the claim is located 1798 feet North and 14 feet East from the Southwest</u> <u>Corner of Section 21, T18S, R16E, Gila & Salt River Meridian, Pima County, Arizona</u>. The bearings of side lines are <u>EAST</u> and <u>WEST</u> and the bearings of the end lines are <u>NORTH</u> and <u>SOUTH</u>. Distances in feet between claim corners are 330 feet for end lines and 660 for side lines.

7>

#### LOCATION NOTICE FOR MILL SITE CLAIM

NOTICE IS HEREBY GIVEN that the <u>RCMS-721</u> mill site claim

has been located by:

Rosemont Copper Company 5255 East Williams Circle Suite 1065 Tucson, Arizona 85711

BLM Date Stamp	PHOENIX	1019 OCT 1	BLM AZ ST
Stamp	, ARIZONA	7 P I: 2	ATE OFFICE

CL

The general course of this claim is <u>WEST TO EAST</u> and it is situated in the Rosemont Mining District in <u>Pima</u> County, Arizona. This claim is <u>660</u> feet in length and <u>330</u> feet in width, comprising approximately 5 acres. This claim is marked by five monuments, one at each corner and one at the location monument of each claim.

The location monument on which this notice is posted is situated within:

Section <u>21</u>, Township <u>18 SOUTH</u>, Range <u>16 EAST</u>, Gila & Salt River Meridian, Pima County, Arizona and this claim encompasses portions of the following quarter section(s): <u>THE SE 1/4 OF SECTION 20 & THE SW 1/4 OF SECTION</u> <u>21, T18S, R16E</u>, Gila & Salt River Meridian, Pima County, Arizona.

The location monument is set inside the <u>NORTHWEST</u> corner of the claim, approximately 1 foot <u>EAST</u> of the <u>WEST</u> line of the claim and 1 foot <u>SOUTH</u> of the <u>NORTH</u> line of the claim.

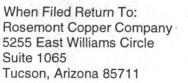
The locality of this claim with reference to some natural object or permanent monument and additional information (if any) concerning its locality are as follows:

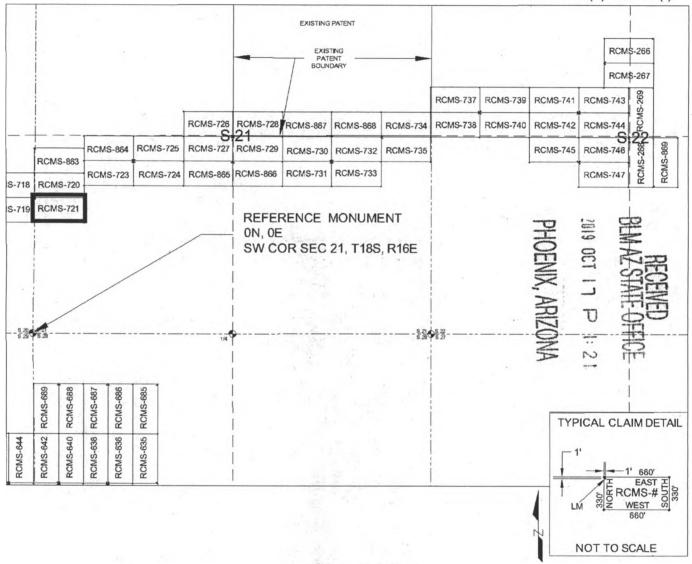
The NORTHWEST CORNER of the claim is located 1798 feet North and 14 feet East from the Southwest Corner of Section 21, T18S, R16E, Gila & Salt River Meridian, Pima County, Arizona.

231d day of September DATED AND POSTED on the ground this 2019.

**GENT: Darling Geomatics** 

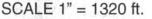






## MILL SITE MAP

Mill Site (x) Placer ()



- 1. The above map depicts the <u>RCMS-721</u> mill site claim, which is located in Section(s) <u>20 & 21</u>, Township <u>18 SOUTH</u>, Range <u>16 EAST</u>, Gila & Salt River Meridian, Pima County, Arizona.
- 2. The type of corner and location monuments used are as follows: <u>2"X2"X5' WOOD POSTS</u>.
- 3. <u>The NORTHWEST CORNER of the claim is located 1798 feet North and 14 feet East from the Southwest</u> <u>Corner of Section 21, T18S, R16E, Gila & Salt River Meridian, Pima County, Arizona</u>. The bearings of side lines are <u>EAST</u> and <u>WEST</u> and the bearings of the end lines are <u>NORTH</u> and <u>SOUTH</u>. Distances in feet between claim corners are 330 feet for end lines and 660 for side lines.

#### LOCATION NOTICE FOR MILL SITE CLAIM

NOTICE IS HEREBY GIVEN that the RCMS-722 mill site claim

has been located by:

Rosemont Copper Company 5255 East Williams Circle Suite 1065 Tucson, Arizona 85711

as we have been as the second	1	Ludar
0	-	22
	-	and the second s
0	0	
	3	ND
-	mont	SI
$\geq$	-	
57		mm
	U	00
0		
and the second second		
12	N	1-9-9
and the second		
	PHOENIX, ARIZONA	ENIX, ARIZON

D

100

The general course of this claim is <u>WEST TO EAST</u> and it is situated in the Rosemont Mining District in <u>Pima</u> County, Arizona. This claim is <u>660</u> feet in length and <u>330</u> feet in width, comprising approximately 5 acres. This claim is marked by five monuments, one at each corner and one at the location monument of each claim.

The location monument on which this notice is posted is situated within:

Section <u>20</u>, Township <u>18 SOUTH</u>, Range <u>16 EAST</u>, Gila & Salt River Meridian, Pima County, Arizona and this claim encompasses portions of the following quarter section(s): <u>THE SW 1/4 OF SECTION 20, T18S, R16E</u>, Gila & Salt River Meridian, Pima County, Arizona.

The location monument is set inside the <u>SOUTHWEST</u> corner of the claim, approximately 1 foot <u>EAST</u> of the <u>WEST</u> line of the claim and 1 foot <u>NORTH</u> of the <u>SOUTH</u> line of the claim.

The locality of this claim with reference to some natural object or permanent monument and additional information (if any) concerning its locality are as follows:

The SOUTHWEST CORNER of the claim is located 1303 feet North and 3946 feet West from the Southwest Corner of Section 21, T18S, R16E, Gila & Salt River Meridian, Pima County, Arizona.

The undersigned, as agent for and on behalf of the locator, claims the ground as described above and as set forth on the attached claim map. This mill site claim is not intended to encroach on any private fee property or federal land that is not open for location. This mill site claim has been located for the purpose of appropriating nonmineral land (if any) that may lie within the boundaries of the underlying lode claim(s). This mill site claim is not intended as an abandonment of the underlying lode claim(s).

DATED AND POSTED on the ground this 23th day of Schember, 2019.

AGENT: Darling Geomatics





Mill Site (x) Placer () RCMS-RCMS-862 RCMS-716 **RCMS-718** RCMS-RCMS-860 **RCMS-710** RCMS-712 RCMS-714 RCMS-**RCMS-717 RCMS-719** RCMS-715 **RCMS-859** RCMS-705 RCMS-707 RCMS-722 **RCMS-711 RCMS-713** RCMS-702 RCMS-706 RCMS-708 RCMS-709 610 **RCMS-703 RCMS-861** RCMS-704 RCMS-700 **RCMS-858** RCMS-701 KISTING PATENT S.19 S.20 S.30 S.29 t RCMS-698 RCMS-699 RCMS-857 REFERENCE MONUMENT 0N. 0E RCMS-690 RCMS-693 RCMS-692 **RCMS-691 RCMS-856 RCMS-696 RCMS-695** RCMS-694 **RCMS-689** RCMS-697 SW COR SEC 21, T18S, R16E RCMS-684 RCMS-678 **RCMS-670 RCMS-676** RCMS-674 **RCMS-672** RCMS-682 **RCMS-680 RCMS-668** RCMS-652 RCMS-650 **RCMS-648** RCMS-644 RCMS-642 RCMS-654 **RCMS-646 RCMS-679 RCMS-683** 6947 FRCMS-681 RCMS-675 **RCMS-669 RCMS-673** RCMS-653 **RCMS-649** RCMS-677 **RCMS-671** RCMS-667 **RCMS-666 RCMS-665 RCMS-663 RCMS-662 RCMS-660 RCMS-659 RCMS-658** RCMS-600 DRCMS-657 **RCMS-656** RCMS-655 **RCMS-651 RCMS-647 RCMS-645 RCMS-643** RCMS-664 RCMS-66 RCMS-632 S RCMS-618 AS-588 RCMS-809 **RCMS-630** RCMS-628 RCMS-622 RCMS-620 **RCMS-616 RCMS-614 RCMS-612 RCMS-610 RCMS-608 RCMS-606** RCMS-604 AS-590 586 AS-584 **RCMS-626 RCMS-624 RCMS-598 RCMS-596 RCMS-594** S-592 RCMS-602 RCMS-6 Ś TYPICAL CLAIM DETAIL **RCMS-629 RCMS-625 RCMS-623 RCMS-619** RCMS-617 **RCMS-615** RCMS-613 **RCMS-611** RCMS-609 **RCMS-633** RCMS-631 RCMS-627 RCMS-607 RCMS-605 RCMS-603 **RCMS-599** RCMS-595 RCMS-807 RCMS-621 **RCMS-601** RCMS-597 LM EAST EXISTING RCM PATENT BOUNDARY NEST 330 BR NOT TO SCALE 5 5 SCALE 1" = 1320 ft. S

MILL SITE MAP

The above map depicts the RCMS-722 mill site claim, which is located in Section(s) 20, Township 18 SOUTH? 1. Range 16 EAST, Gila & Salt River Meridian, Pima County, Arizona. -5-

\_\_\_\_

- 2. The type of corner and location monuments used are as follows: 2"X2"X5' WOOD POSTS.
- 3. The SOUTHWEST CORNER of the claim is located 1303 feet North and 3946 feet West from the Southwest Corner of Section 21, T18S, R16E, Gila & Salt River Meridian, Pima County, Arizona. The bearings of side lines are EAST and WEST and the bearings of the end lines are NORTH and SOUTH. Distances in feet between claim corners are 330 feet for end lines and 660 for side lines.

#### LOCATION NOTICE FOR MILL SITE CLAIM

NOTICE IS HEREBY GIVEN that the RCMS-723 mill site claim

has been located by:

Rosemont Copper Company 5255 East Williams Circle Suite 1065 Tucson, Arizona 85711

BLM	<b>HOE</b>	2019 OCT	MA
Date	$\geq$		い王
Stamp	X, A	_	NH NH
	RIZ	υ	<b>GB</b>
	9		世
	3	N	-

The general course of this claim is <u>EAST TO WEST</u> and it is situated in the Rosemont Mining District in <u>Pima</u> County, Arizona. This claim is <u>660</u> feet in length and <u>330</u> feet in width, comprising approximately 5 acres. This claim is marked by five monuments, one at each corner and one at the location monument of each claim.

The location monument on which this notice is posted is situated within:

Section <u>21</u>, Township <u>18 SOUTH</u>, Range <u>16 EAST</u>, Gila & Salt River Meridian, Pima County, Arizona and this claim encompasses portions of the following quarter section(s): <u>THE SW 1/4 OF SECTION 21, T18S, R16E</u>, Gila & Salt River Meridian, Pima County, Arizona.

The location monument is set inside the <u>NORTHEAST</u> corner of the claim, approximately 1 foot <u>WEST</u> of the <u>EAST</u> line of the claim and 1 foot <u>SOUTH</u> of the <u>NORTH</u> line of the claim.

The locality of this claim with reference to some natural object or permanent monument and additional information (if any) concerning its locality are as follows:

The NORTHEAST CORNER of the claim is located 2293 feet North and 1334 feet East from the Southwest Corner of Section 21, T18S, R16E, Gila & Salt River Meridian, Pima County, Arizona.

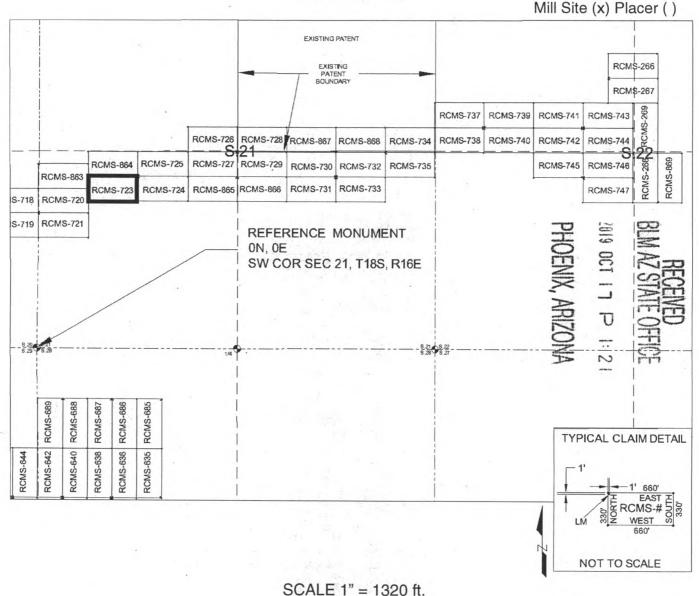
The undersigned, as agent for and on behalf of the locator, claims the ground as described above and as set forth on the attached claim map. This mill site claim is not intended to encroach on any private fee property or federal land that is not open for location. This mill site claim has been located for the purpose of appropriating nonmineral land (if any), that may lie within the boundaries of the underlying lode claim(s). This mill site claim is not intended as an abandonment of the underlying lode claim(s).

DATED AND POSTED on the ground this \_26th day of September, 2019

**ENT: Darling Geomatics** 







MILL SITE MAP

- 1. The above map depicts the <u>RCMS-723</u> mill site claim, which is located in Section(s) <u>21</u>, Township <u>18 SOUTH</u>, <u>P</u>Range <u>16 EAST</u>, Gila & Salt River Meridian, Pima County, Arizona.
- 2. The type of corner and location monuments used are as follows: <u>2"X2"X5' WOOD POSTS</u>.
- 3. <u>The NORTHEAST CORNER of the claim is located 2293 feet North and 1334 feet East from the Southwest</u> <u>Corner of Section 21, T18S, R16E, Gila & Salt River Meridian, Pima County, Arizona</u>. The bearings of side lines are <u>EAST</u> and <u>WEST</u> and the bearings of the end lines are <u>NORTH</u> and <u>SOUTH</u>. Distances in feet between claim corners are 330 feet for end lines and 660 for side lines.

MC45791

D

#### LOCATION NOTICE FOR MILL SITE CLAIM

NOTICE IS HEREBY GIVEN that the RCMS-724 mill site claim

has been located by:

Rosemont Copper Company 5255 East Williams Circle Suite 1065 Tucson, Arizona 85711

BLM	고	1019	22
	ð	60	- ATTACANA
Date	m	3	RID
Stamp	6		SA
	X, F	_	SM
	APIZ	υ	EB
	0		H
	5	N	<b>F</b>

The general course of this claim is <u>WEST TO EAST</u> and it is situated in the Rosemont Mining District in <u>Pima</u> County, Arizona. This claim is <u>660</u> feet in length and <u>330</u> feet in width, comprising approximately 5 acres. This claim is marked by five monuments, one at each corner and one at the location monument of each claim.

The location monument on which this notice is posted is situated within:

Section <u>21</u>, Township <u>18 SOUTH</u>, Range <u>16 EAST</u>, Gila & Salt River Meridian, Pima County, Arizona and this claim encompasses portions of the following quarter section(s): <u>THE SW 1/4 OF SECTION 21, T18S, R16E</u>, Gila & Salt River Meridian, Pima County, Arizona.

The location monument is set inside the <u>NORTHWEST</u> corner of the claim, approximately 1 foot <u>EAST</u> of the <u>WEST</u> line of the claim and 1 foot <u>SOUTH</u> of the <u>NORTH</u> line of the claim.

The locality of this claim with reference to some natural object or permanent monument and additional information (if any) concerning its locality are as follows:

 Section 21, T18S, R16E, Gila & Salt River Meridian, Pima County, Arizona.

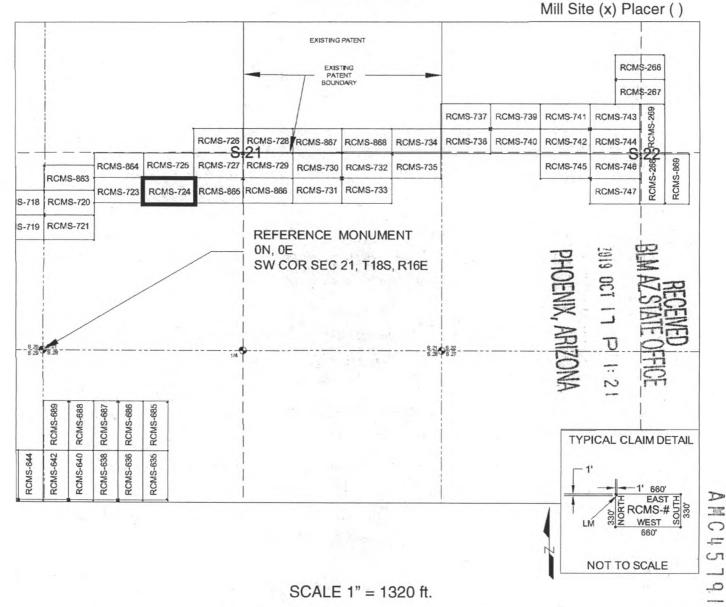
The undersigned, as agent for and on behalf of the locator, claims the ground as described above and as set forth on the attached claim map. This mill site claim is not intended to encroach on any private fee property or federal land that is not open for location. This mill site claim has been located for the purpose of appropriating nonmineral land (if any) that may lie within the boundaries of the underlying lode claim(s). This mill site claim is not intended as an abandonment of the underlying lode claim(s).

DATED AND POSTED on the ground this \_26 day of September , 2019.

**ENT: Darling Geomatics** 







MILL SITE MAP

 The above map depicts the <u>RCMS-724</u> mill site claim, which is located in Section(s) <u>21</u>, Township <u>18 SOUTH</u>, Range <u>16 EAST</u>, Gila & Salt River Meridian, Pima County, Arizona.

0

- 2. The type of corner and location monuments used are as follows: <u>2"X2"X5' WOOD POSTS</u>.
- 3. <u>The NORTHWEST CORNER of the claim is located 2293 feet North and 1334 feet East from the Southwest Corner of Section 21, T18S, R16E, Gila & Salt River Meridian, Pima County, Arizona</u>. The bearings of side lines are <u>EAST</u> and <u>WEST</u> and the bearings of the end lines are <u>NORTH</u> and <u>SOUTH</u>. Distances in feet between claim corners are 330 feet for end lines and 660 for side lines.



### LOCATION NOTICE FOR MILL SITE CLAIM

NOTICE IS HEREBY GIVEN that the RCMS-725 mill site claim

has been located by:

Rosemont Copper Company 5255 East Williams Circle Suite 1065 Tucson, Arizona 85711

BLM Date	PHOEN	2019 OCT	RE BLM AZ
Stamp	WX,	Ξ	STAT
	ARIZ	υ	
	NO	2: 44	B
	4	E	•••

The general course of this claim is <u>WEST TO EAST</u> and it is situated in the Rosemont Mining District in <u>Pima</u> County, Arizona. This claim is <u>660</u> feet in length and <u>330</u> feet in width, comprising approximately 5 acres. This claim is marked by five monuments, one at each corner and one at the location monument of each claim.

The location monument on which this notice is posted is situated within:

Section <u>21</u>, Township <u>18 SOUTH</u>, Range <u>16 EAST</u>, Gila & Salt River Meridian, Pima County, Arizona and this claim encompasses portions of the following quarter section(s): <u>THE SW 1/4 OF SECTION 21, T18S, R16E</u>, Gila & Salt River Meridian, Pima County, Arizona.

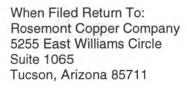
The location monument is set inside the <u>SOUTHWEST</u> corner of the claim, approximately 1 foot <u>EAST</u> of the <u>WEST</u> line of the claim and 1 foot <u>NORTH</u> of the <u>SOUTH</u> line of the claim.

The locality of this claim with reference to some natural object or permanent monument and additional information (if any) concerning its locality are as follows:

The SOUTHWEST CORNER of the claim is located 2293 feet North and 1334 feet East from the Southwest Corner of Section 21, T18S, R16E, Gila & Salt River Meridian, Pima County, Arizona.

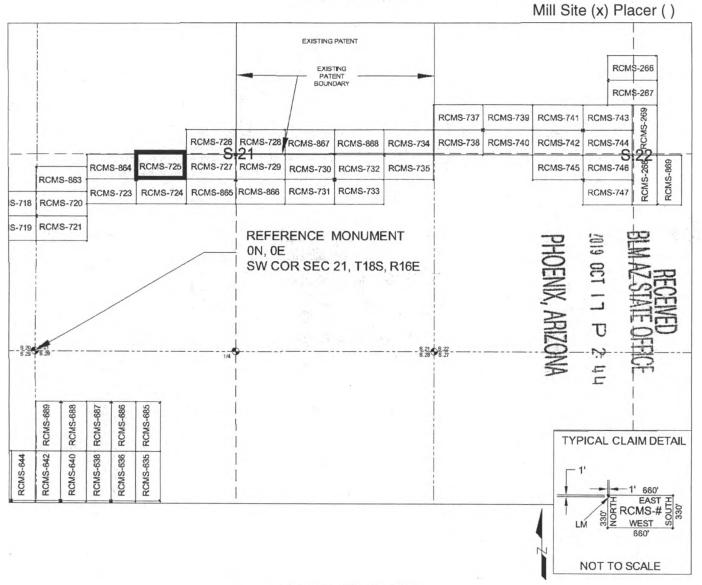
The undersigned, as agent for and on behalf of the locator, claims the ground as described above and as set forth on the attached claim map. This mill site claim is not intended to encroach on any private fee property or federal land that is not open for location. This mill site claim has been located for the purpose of appropriating nonmineral land (if any) that may lie within the boundaries of the underlying lode claim(s). This mill site claim is not intended as an abandonment of the underlying lode claim(s).

DATED AND POSTED on the ground this \_26th day of September Geomatics



-		
-	-	

MILL SITE MAP



### SCALE 1" = 1320 ft.

- 1. The above map depicts the <u>RCMS-725</u> mill site claim, which is located in Section(s) <u>21</u>, Township <u>18 SOUTH</u>, Range <u>16 EAST</u>, Gila & Salt River Meridian, Pima County, Arizona.
- 2. The type of corner and location monuments used are as follows: <u>2"X2"X5' WOOD POSTS</u>.
- 3. <u>The SOUTHWEST CORNER of the claim is located 2293 feet North and 1334 feet East from the Southwest Corner of Section 21, T18S, R16E, Gila & Salt River Meridian, Pima County, Arizona.</u> The bearings of side lines are <u>EAST</u> and <u>WEST</u> and the bearings of the end lines are <u>NORTH</u> and <u>SOUTH</u>. Distances in feet between claim corners are 330 feet for end lines and 660 for side lines.





### LOCATION NOTICE FOR MILL SITE CLAIM

NOTICE IS HEREBY GIVEN that the RCMS-726 mill site claim

has been located by:

Rosemont Copper Company 5255 East Williams Circle Suite 1065 Tucson, Arizona 85711

BLM AZ STATE OFFICE PHOENIX, ARIZONA
-----------------------------------------

The general course of this claim is <u>EAST TO WEST</u> and it is situated in the Rosemont Mining District in <u>Pima</u> County, Arizona. This claim is <u>660</u> feet in length and <u>330</u> feet in width, comprising approximately 5 acres. This claim is marked by five monuments, one at each corner and one at the location monument of each claim.

The location monument on which this notice is posted is situated within:

Section <u>21</u>, Township <u>18 SOUTH</u>, Range <u>16 EAST</u>, Gila & Salt River Meridian, Pima County, Arizona and this claim encompasses portions of the following quarter section(s): <u>THE SW 1/4 OF SECTION 21 & THE NW 1/4 OF SECTION</u> <u>21, T18S, R16E</u>, Gila & Salt River Meridian, Pima County, Arizona.

The location monument is set inside the <u>SOUTHEAST</u> corner of the claim, approximately 1 foot <u>WEST</u> of the <u>EAST</u> line of the claim and 1 foot <u>NORTH</u> of the <u>SOUTH</u> line of the claim.

The locality of this claim with reference to some natural object or permanent monument and additional information (if any) concerning its locality are as follows:

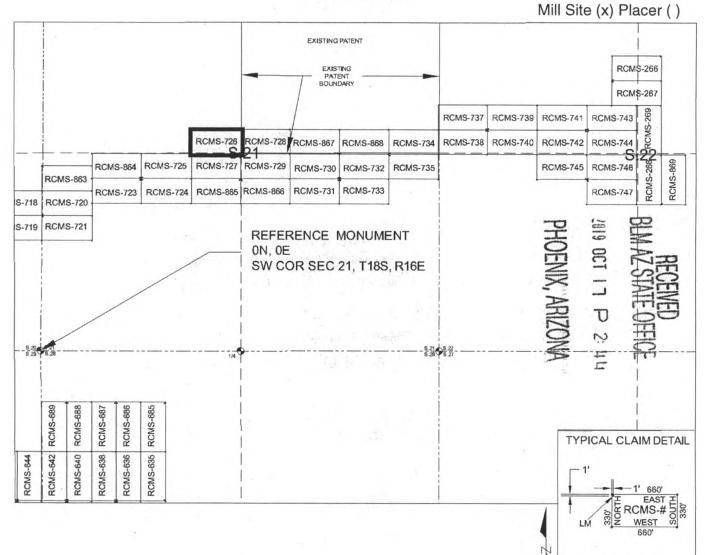
The SOUTHEAST CORNER of the claim is located 2623 feet North and 2654 feet East from the Southwest Corner of Section 21, T18S, R16E, Gila & Salt River Meridian, Pima County, Arizona.

The undersigned, as agent for and on behalf of the locator, claims the ground as described above and as set forth on the attached claim map. This mill site claim is not intended to encroach on any private fee property or federal land that is not open for location. This mill site claim has been located for the purpose of appropriating nonmineral land (if any) that may lie within the boundaries of the underlying lode claim(s). This mill site claim is not intended as an abandonment of the underlying lode claim(s).

By: Kichel AGENT: Darling Geomatics

DATED AND POSTED on the ground this	27 Th day of September, 2019.
	$\Lambda$ $\Lambda$ $\Lambda$ $\Lambda$ $\Lambda$

MILL SITE MAP



#### SCALE 1" = 1320 ft.

- 1. The above map depicts the <u>RCMS-726</u> mill site claim, which is located in Section(s) <u>21</u>, Township <u>18 SOUTH</u>, Range <u>16 EAST</u>, Gila & Salt River Meridian, Pima County, Arizona.
- 2. The type of corner and location monuments used are as follows: <u>2"X2"X5' WOOD POSTS</u>.
- 3. <u>The SOUTHEAST CORNER of the claim is located 2623 feet North and 2654 feet East from the Southwest</u> <u>Corner of Section 21, T18S, R16E, Gila & Salt River Meridian, Pima County, Arizona</u>. The bearings of side lines are <u>EAST</u> and <u>WEST</u> and the bearings of the end lines are <u>NORTH</u> and <u>SOUTH</u>. Distances in feet between claim corners are 330 feet for end lines and 660 for side lines.

AMC457918

NOT TO SCALE





### LOCATION NOTICE FOR MILL SITE CLAIM

NOTICE IS HEREBY GIVEN that the RCMS-727 mill site claim

has been located by:

Rosemont Copper Company 5255 East Williams Circle Suite 1065 Tucson, Arizona 85711

BLM	HOE	2019 OCT	NA-P
Date	Ż		SE
Stamp	X, 1	Ξ	NE
	API	σ	EE
	07	?	
	S	Ŧ	FF

The general course of this claim is <u>EAST TO WEST</u> and it is situated in the Rosemont Mining District in <u>Pima</u> County, Arizona. This claim is <u>660</u> feet in length and <u>330</u> feet in width, comprising approximately 5 acres. This claim is marked by five monuments, one at each corner and one at the location monument of each claim.

The location monument on which this notice is posted is situated within:

Section <u>21</u>, Township <u>18 SOUTH</u>, Range <u>16 EAST</u>, Gila & Salt River Meridian, Pima County, Arizona and this claim encompasses portions of the following quarter section(s): <u>THE SW 1/4 OF SECTION 21, T18S, R16E</u>, Gila & Salt River Meridian, Pima County, Arizona.

The location monument is set inside the <u>NORTHEAST</u> corner of the claim, approximately 1 foot <u>WEST</u> of the <u>EAST</u> line of the claim and 1 foot <u>SOUTH</u> of the <u>NORTH</u> line of the claim.

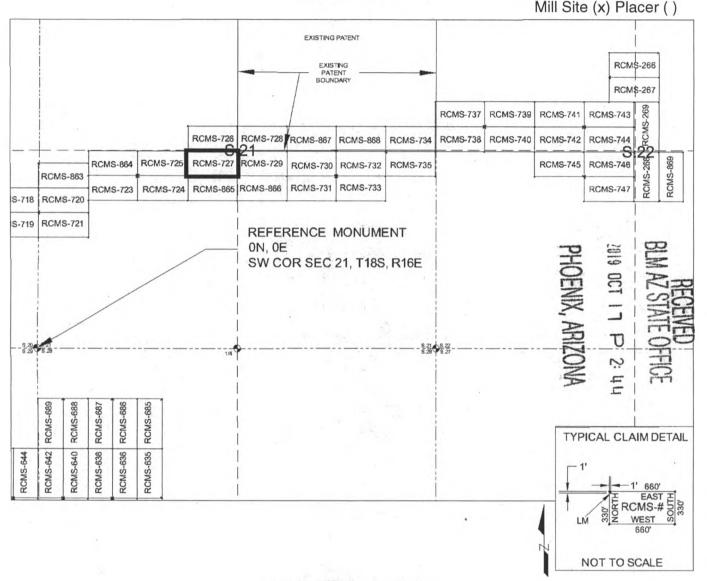
The locality of this claim with reference to some natural object or permanent monument and additional information (if any) concerning its locality are as follows:

The NORTHEAST CORNER of the claim is located 2623 feet North and 2654 feet East from the Southwest Corner of Section 21, T18S, R16E, Gila & Salt River Meridian, Pima County, Arizona.

The undersigned, as agent for and on behalf of the locator, claims the ground as described above and as set forth on the attached claim map. This mill site claim is not intended to encroach on any private fee property or federal land that is not open for location. This mill site claim has been located for the purpose of appropriating nonmineral land (if any) that may lie within the boundaries of the underlying lode claim(s). This mill site claim is not intended as an abandonment of the underlying lode claim(s).

DATED AND POSTED on the ground this _	27th day of September, 2019.
	By: Reciplance
	AGENT: Darling Geomatics

MILL SITE MAP



## SCALE 1" = 1320 ft.

- 1. The above map depicts the <u>RCMS-727</u> mill site claim, which is located in Section(s) <u>21</u>, Township <u>18 SOUTH</u>, Range <u>16 EAST</u>, Gila & Salt River Meridian, Pima County, Arizona.
- 2. The type of corner and location monuments used are as follows: <u>2"X2"X5' WOOD POSTS</u>.
- 3. <u>The NORTHEAST CORNER of the claim is located 2623 feet North and 2654 feet East from the Southwest</u> <u>Corner of Section 21, T18S, R16E, Gila & Salt River Meridian, Pima County, Arizona</u>. The bearings of side lines are <u>EAST</u> and <u>WEST</u> and the bearings of the end lines are <u>NORTH</u> and <u>SOUTH</u>. Distances in feet between claim corners are 330 feet for end lines and 660 for side lines.



LOCATION NOTICE FOR MILL SITE CLAIM				
NOTICE IS HEREBY GIVEN that the <u>RCMS-728</u> mill site claim has been located by:	BLM Date Stamp	PHOENIX,	LI 130 6107	RECEN BLM AZ STAI
Rosemont Copper Company 5255 East Williams Circle Suite 1065 Tucson, Arizona 85711	5	ARIZONA	P 2: 44	FOFFICE

The general course of this claim is WEST TO EAST and it is situated in the Rosemont Mining District in Pima County, Arizona. This claim is 660 feet in length and 330 feet in width, comprising approximately 5 acres. This claim is marked by five monuments, one at each corner and one at the location monument of each claim.

The location monument on which this notice is posted is situated within:

Section 21, Township 18 SOUTH, Range 16 EAST, Gila & Salt River Meridian, Pima County, Arizona and this claim encompasses portions of the following quarter section(s): THE SW 1/4 OF SECTION 21, THE SE 1/4 OF SECTION 21, THE NW 1/4 OF SECTION 21 & THE NE 1/4 OF SECTION 21, T18S, R16E, Gila & Salt River Meridian, Pima County, Arizona.

The location monument is set inside the SOUTHWEST corner of the claim, approximately 1 foot EAST of the WEST line of the claim and 1 foot NORTH of the SOUTH line of the claim.

The locality of this claim with reference to some natural object or permanent monument and additional information (if any) concerning its locality are as follows:

The SOUTHWEST CORNER of the claim is located 2623 feet North and 2654 feet East from the Southwest Corner of Section 21, T18S, R16E, Gila & Salt River Meridian, Pima County, Arizona.

The undersigned, as agent for and on behalf of the locator, claims the ground as described above and as set forth on the attached claim map. This mill site claim is not intended to encroach on any private fee property or federal land that is not open for location. This mill site claim has been located for the purpose of appropriating nonmineral land (if any) that may lie within the boundaries of the underlying lode claim(s). This mill site claim is not intended as an abandonment of the underlying lode claim(s).

DATED AND POSTED on the ground this \_\_\_\_\_ day of \_\_\_\_\_\_

**GENT: Darling Geomatics** 

D

35 0

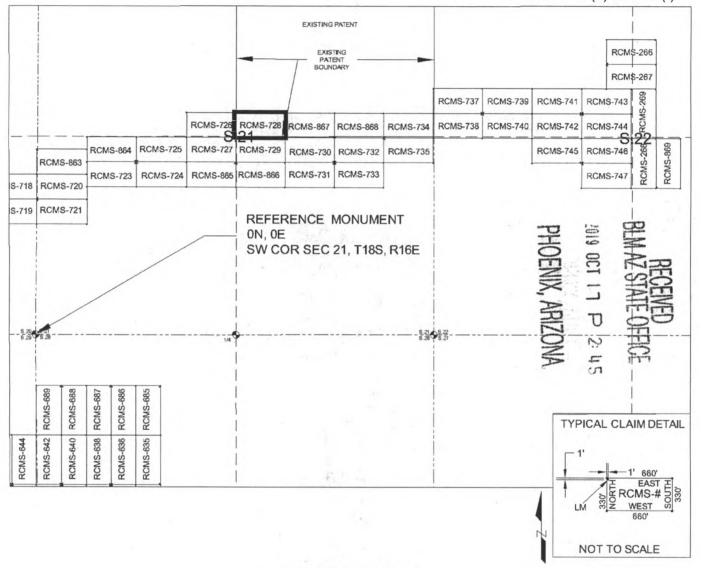
F СЛ

\_

0 2

MILL SITE MAP

Mill Site (x) Placer ()



### SCALE 1" = 1320 ft.

- 1. The above map depicts the <u>RCMS-728</u> mill site claim, which is located in Section(s) <u>21</u>, Township <u>18 SOUTH</u>, Range <u>16 EAST</u>, Gila & Salt River Meridian, Pima County, Arizona.
- 2. The type of corner and location monuments used are as follows: <u>2"X2"X5' WOOD POSTS</u>.
- 3. <u>The SOUTHWEST CORNER of the claim is located 2623 feet North and 2654 feet East from the Southwest Corner of Section 21, T18S, R16E, Gila & Salt River Meridian, Pima County, Arizona</u>. The bearings of side lines are <u>EAST</u> and <u>WEST</u> and the bearings of the end lines are <u>NORTH</u> and <u>SOUTH</u>. Distances in feet between claim corners are 330 feet for end lines and 660 for side lines.

MC457920

D



### LOCATION NOTICE FOR MILL SITE CLAIM

NOTICE IS HEREBY GIVEN that the RCMS-729 mill site claim

has been located by:

Rosemont Copper Company 5255 East Williams Circle Suite 1065 Tucson, Arizona 85711

못	2019	BLW
E	001	AR
WX,	-	STAR
AP	-	王政
	U	30
Z	12	0
	PHOENIX, ARIZON	PHOENIX, ARIZON

The general course of this claim is <u>WEST TO EAST</u> and it is situated in the Rosemont Mining District in <u>Pima</u> County, Arizona. This claim is <u>660</u> feet in length and <u>330</u> feet in width, comprising approximately 5 acres. This claim is marked by five monuments, one at each corner and one at the location monument of each claim.

The location monument on which this notice is posted is situated within:

Section <u>21</u>, Township <u>18 SOUTH</u>, Range <u>16 EAST</u>, Gila & Salt River Meridian, Pima County, Arizona and this claim encompasses portions of the following quarter section(s): <u>THE SW 1/4 OF SECTION 21 & THE SE 1/4 OF SECTION</u> <u>21 , T18S, R16E</u>, Gila & Salt River Meridian, Pima County, Arizona.

The location monument is set inside the <u>NORTHWEST</u> corner of the claim, approximately 1 foot <u>EAST</u> of the <u>WEST</u> line of the claim and 1 foot <u>SOUTH</u> of the <u>NORTH</u> line of the claim.

The locality of this claim with reference to some natural object or permanent monument and additional information (if any) concerning its locality are as follows:

<u>The NORTHWEST CORNER of the claim is located 2623 feet North and 2654 feet East from the Southwest Corner of</u> <u>Section 21, T18S, R16E</u>, Gila & Salt River Meridian, Pima County, Arizona.

The undersigned, as agent for and on behalf of the locator, claims the ground as described above and as set forth on the attached claim map. This mill site claim is not intended to encroach on any private fee property or federal land that is not open for location. This mill site claim has been located for the purpose of appropriating nonmineral land (if any) that may lie within the boundaries of the underlying lode claim(s). This mill site claim is not intended as an abandonment of the underlying lode claim(s).

DATED AND POSTED on the ground this 27th day of September, 2019.	
By: Richard Geometics	

AMC457921

MILL SITE MAP

Mill Site (x) Placer ()

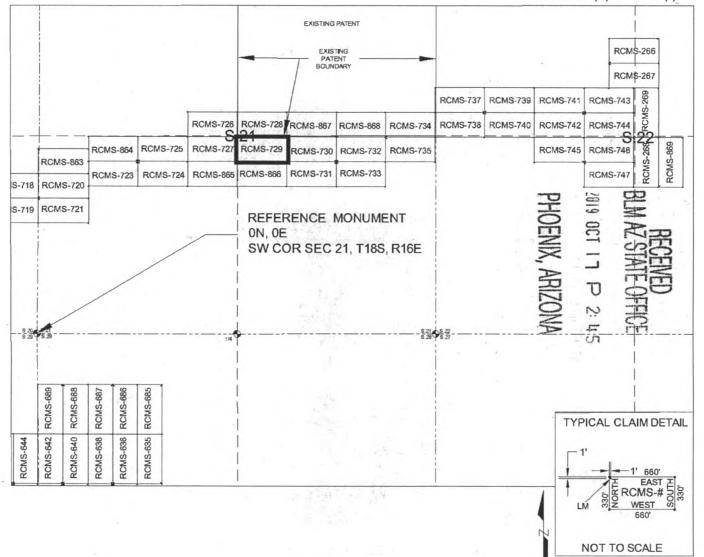
T

10

-

S

792



SCALE 1" = 1320 ft.

- 1. The above map depicts the <u>RCMS-729</u> mill site claim, which is located in Section(s) <u>21</u>, Township <u>18 SOUTH</u>, Range <u>16 EAST</u>, Gila & Salt River Meridian, Pima County, Arizona.
- 2. The type of corner and location monuments used are as follows: <u>2"X2"X5' WOOD POSTS</u>.
- 3. <u>The NORTHWEST CORNER of the claim is located 2623 feet North and 2654 feet East from the Southwest</u> <u>Corner of Section 21, T18S, R16E, Gila & Salt River Meridian, Pima County, Arizona</u>. The bearings of side lines are <u>EAST</u> and <u>WEST</u> and the bearings of the end lines are <u>NORTH</u> and <u>SOUTH</u>. Distances in feet between claim corners are 330 feet for end lines and 660 for side lines.

### LOCATION NOTICE FOR MILL SITE CLAIM

NOTICE IS HEREBY GIVEN that the RCMS-730 mill site claim

has been located by:

**Rosemont Copper Company** 5255 East Williams Circle Suite 1065 Tucson, Arizona 85711

	D	6	00
BLM	5	9	
Date	Ē	OCT	AB
Stamp	5		SB
		_	AB
	RIZ	σ	EB
	0	Ņ	
	Å	17	2
		S	

D

100

0

The general course of this claim is EAST TO WEST and it is situated in the Rosemont Mining District in Pima County, Arizona. This claim is 660 feet in length and 330 feet in width, comprising approximately 5 acres. This claim is marked by five monuments, one at each corner and one at the location monument of each claim.

The location monument on which this notice is posted is situated within:

Section 21, Township 18 SOUTH, Range 16 EAST, Gila & Salt River Meridian, Pima County, Arizona and this claim encompasses portions of the following quarter section(s): THE SE 1/4 OF SECTION 21, T18S, R16E, Gila & Salt River Meridian, Pima County, Arizona.

The location monument is set inside the SOUTHEAST corner of the claim, approximately 1 foot WEST of the EAST line of the claim and 1 foot NORTH of the SOUTH line of the claim.

The locality of this claim with reference to some natural object or permanent monument and additional information (if any) concerning its locality are as follows:

5 The SOUTHEAST CORNER of the claim is located 2293 feet North and 3974 feet East from the Southwest Corner of C I Section 21, T18S, R16E, Gila & Salt River Meridian, Pima County, Arizona. \_ 0

N The undersigned, as agent for and on behalf of the locator, claims the ground as described above and as set forth on N the attached claim map. This mill site claim is not intended to encroach on any private fee property or federal land that is not open for location. This mill site claim has been located for the purpose of appropriating nonmineral land (if any) that may lie within the boundaries of the underlying lode claim(s). This mill site claim is not intended as an abandonment of the underlying lode claim(s).

DATED AND POSTED on the ground this	28th day of September, 2019.	
	1	

AGENT: Darling Geomatics



Mill Site (x) Placer ()

D


32

Cu

S

\_

922



# SCALE 1" = 1320 ft.

- 1. The above map depicts the <u>RCMS-730</u> mill site claim, which is located in Section(s) <u>21</u>, Township <u>18 SOUTH</u>, Range <u>16 EAST</u>, Gila & Salt River Meridian, Pima County, Arizona.
- 2. The type of corner and location monuments used are as follows: <u>2"X2"X5' WOOD POSTS</u>.
- 3. <u>The SOUTHEAST CORNER of the claim is located 2293 feet North and 3974 feet East from the Southwest</u> <u>Corner of Section 21, T18S, R16E, Gila & Salt River Meridian, Pima County, Arizona</u>. The bearings of side lines are <u>EAST</u> and <u>WEST</u> and the bearings of the end lines are <u>NORTH</u> and <u>SOUTH</u>. Distances in feet between claim corners are 330 feet for end lines and 660 for side lines.





#### LOCATION NOTICE FOR MILL SITE CLAIM

NOTICE IS HEREBY GIVEN that the RCMS-731 mill site claim

has been located by:

Rosemont Copper Company 5255 East Williams Circle Suite 1065 Tucson, Arizona 85711

BLM Date Stamp	PHOENIX, ARIZONA	1119 OCT 17 P 2 4	RECEIVED BLM AZ STATE OFFICE
		in	

The general course of this claim is <u>EAST TO WEST</u> and it is situated in the Rosemont Mining District in <u>Pima</u> County, Arizona. This claim is <u>660</u> feet in length and <u>330</u> feet in width, comprising approximately 5 acres. This claim is marked by five monuments, one at each corner and one at the location monument of each claim.

The location monument on which this notice is posted is situated within:

Section <u>21</u>, Township <u>18 SOUTH</u>, Range <u>16 EAST</u>, Gila & Salt River Meridian, Pima County, Arizona and this claim encompasses portions of the following quarter section(s): <u>THE SE 1/4 OF SECTION 21, T18S</u>, <u>R16E</u>, Gila & Salt River Meridian, Pima County, Arizona.

The location monument is set inside the <u>NORTHEAST</u> corner of the claim, approximately 1 foot <u>WEST</u> of the <u>EAST</u> line of the claim and 1 foot <u>SOUTH</u> of the <u>NORTH</u> line of the claim.

The locality of this claim with reference to some natural object or permanent monument and additional information (if any) concerning its locality are as follows:

The NORTHEAST CORNER of the claim is located 2293 feet North and 3974 feet East from the Southwest Corner of Section 21, T18S, R16E, Gila & Salt River Meridian, Pima County, Arizona.

The undersigned, as agent for and on behalf of the locator, claims the ground as described above and as set forth on the attached claim map. This mill site claim is not intended to encroach on any private fee property or federal land that is not open for location. This mill site claim has been located for the purpose of appropriating nonmineral land (if any) that may lie within the boundaries of the underlying lode claim(s). This mill site claim is not intended as an abandonment of the underlying lode claim(s).

DATED AND POSTED on the ground this _	28th day of September, 2019.
	By: Lundalalin
	AGENT: Darling Geomatics

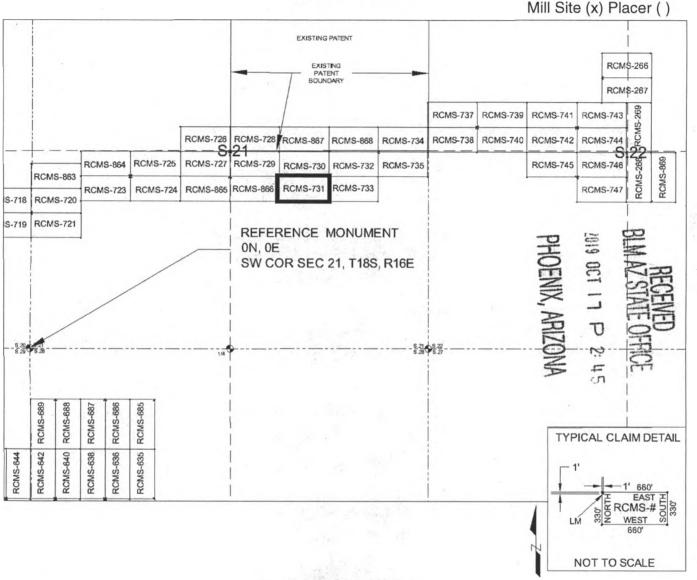
457923

D

100

0

MILL SITE MAP



SCALE 1" = 1320 ft.

AM

CH

J J

92

- 1. The above map depicts the <u>RCMS-731</u> mill site claim, which is located in Section(s) <u>21</u>, Township <u>18 SOUTH</u>, <sup>LU</sup> Range <u>16 EAST</u>, Gila & Salt River Meridian, Pima County, Arizona.
- 2. The type of corner and location monuments used are as follows: <u>2"X2"X5' WOOD POSTS</u>.
- 3. <u>The NORTHEAST CORNER of the claim is located 2293 feet North and 3974 feet East from the Southwest</u> <u>Corner of Section 21, T18S, R16E, Gila & Salt River Meridian, Pima County, Arizona</u>. The bearings of side lines are <u>EAST</u> and <u>WEST</u> and the bearings of the end lines are <u>NORTH</u> and <u>SOUTH</u>. Distances in feet between claim corners are 330 feet for end lines and 660 for side lines.



#### LOCATION NOTICE FOR MILL SITE CLAIM

NOTICE IS HEREBY GIVEN that the RCMS-732 mill site claim

has been located by:

Rosemont Copper Company 5255 East Williams Circle Suite 1065 Tucson, Arizona 85711

BLM	무	2019	BLN
Date	R	8	RB
Stamp	×		SB
orunip	$\geq$	_	NE
	AA	T	BB
	20	N	H
	Z	5	2
	The second secon	in	

The general course of this claim is <u>WEST TO EAST</u> and it is situated in the Rosemont Mining District in <u>Pima</u> County, Arizona. This claim is <u>660</u> feet in length and <u>330</u> feet in width, comprising approximately 5 acres. This claim is marked by five monuments, one at each corner and one at the location monument of each claim.

The location monument on which this notice is posted is situated within:

Section <u>21</u>, Township <u>18 SOUTH</u>, Range <u>16 EAST</u>, Gila & Salt River Meridian, Pima County, Arizona and this claim encompasses portions of the following quarter section(s): <u>THE SE 1/4 OF SECTION 21, T18S, R16E</u>, Gila & Salt River Meridian, Pima County, Arizona.

The location monument is set inside the <u>SOUTHWEST</u> corner of the claim, approximately 1 foot <u>EAST</u> of the <u>WEST</u> line of the claim and 1 foot <u>NORTH</u> of the <u>SOUTH</u> line of the claim.

The locality of this claim with reference to some natural object or permanent monument and additional information (if any) concerning its locality are as follows:

The SOUTHWEST CORNER of the claim is located 2293 feet North and 3974 feet East from the Southwest Corner of Section 21, T18S, R16E, Gila & Salt River Meridian, Pima County, Arizona.

The undersigned, as agent for and on behalf of the locator, claims the ground as described above and as set forth on the attached claim map. This mill site claim is not intended to encroach on any private fee property or federal land that is not open for location. This mill site claim has been located for the purpose of appropriating nonmineral land (if any) that may lie within the boundaries of the underlying lode claim(s). This mill site claim is not intended as an abandonment of the underlying lode claim(s).

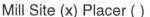
DATED AND POSTED on the ground this \_28th day of September , 2019.

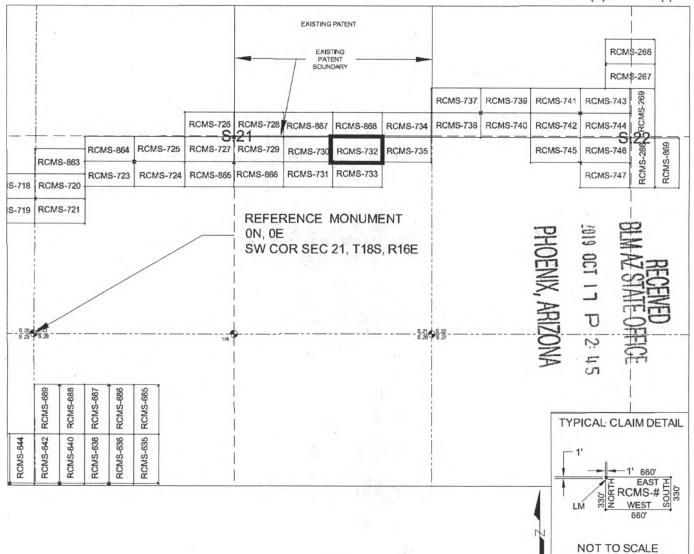
**GENT: Darling Geomatics** 

4		
1	 7	
-	 <u> </u>	

•

MILL SITE MAP





### SCALE 1" = 1320 ft.

- 1. The above map depicts the <u>RCMS-732</u> mill site claim, which is located in Section(s) <u>21</u>, Township <u>18 SOUTH</u>, Range <u>16 EAST</u>, Gila & Salt River Meridian, Pima County, Arizona.
- 2. The type of corner and location monuments used are as follows: <u>2"X2"X5' WOOD POSTS</u>.
- 3. <u>The SOUTHWEST CORNER of the claim is located 2293 feet North and 3974 feet East from the Southwest</u> <u>Corner of Section 21, T18S, R16E, Gila & Salt River Meridian, Pima County, Arizona</u>. The bearings of side lines are <u>EAST</u> and <u>WEST</u> and the bearings of the end lines are <u>NORTH</u> and <u>SOUTH</u>. Distances in feet between claim corners are 330 feet for end lines and 660 for side lines.



## LOCATION NOTICE FOR MILL SITE CLAIM

NOTICE IS HEREBY GIVEN that the RCMS-733 mill site claim

has been located by:

Rosemont Copper Company 5255 East Williams Circle Suite 1065 Tucson, Arizona 85711

BLM Date	PHOENI	2019 OCT	BLM AZ S
Stamp	X, Arizoi	17 P 2:	TATE OFFI
	NA	5	2

A

0

5

0

N

S

The general course of this claim is <u>WEST TO EAST</u> and it is situated in the Rosemont Mining District in <u>Pima</u> County, Arizona. This claim is <u>660</u> feet in length and <u>330</u> feet in width, comprising approximately 5 acres. This claim is marked by five monuments, one at each corner and one at the location monument of each claim.

The location monument on which this notice is posted is situated within:

Section <u>21</u>, Township <u>18 SOUTH</u>, Range <u>16 EAST</u>, Gila & Salt River Meridian, Pima County, Arizona and this claim encompasses portions of the following quarter section(s): <u>THE SE 1/4 OF SECTION 21, T18S, R16E</u>, Gila & Salt River Meridian, Pima County, Arizona.

The location monument is set inside the <u>NORTHWEST</u> corner of the claim, approximately 1 foot <u>EAST</u> of the <u>WEST</u> line of the claim and 1 foot <u>SOUTH</u> of the <u>NORTH</u> line of the claim.

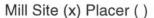
The locality of this claim with reference to some natural object or permanent monument and additional information (if any) concerning its locality are as follows:

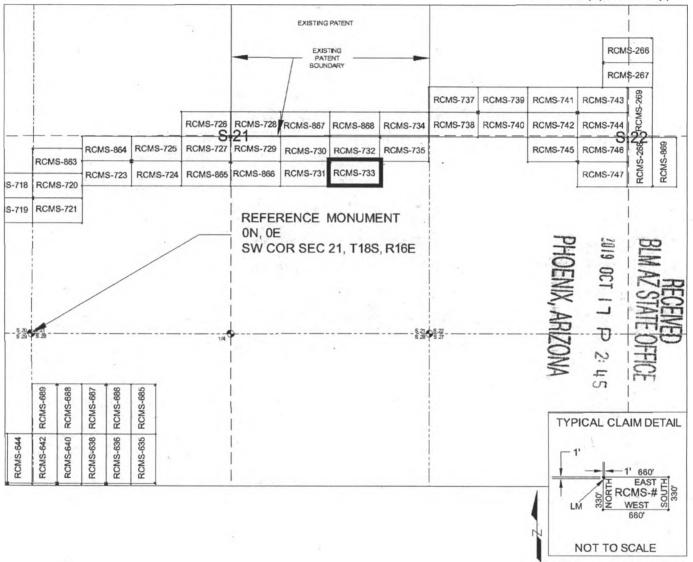
The NORTHWEST CORNER of the claim is located 2293 feet North and 3974 feet East from the Southwest Corner of Section 21, T18S, R16E, Gila & Salt River Meridian, Pima County, Arizona.

The undersigned, as agent for and on behalf of the locator, claims the ground as described above and as set forth on the attached claim map. This mill site claim is not intended to encroach on any private fee property or federal land that is not open for location. This mill site claim has been located for the purpose of appropriating nonmineral land (if any) that may lie within the boundaries of the underlying lode claim(s). This mill site claim is not intended as an abandonment of the underlying lode claim(s).

DATED AND POSTED on the ground this _	28th day of Sectember, 2019.
	By: Ricen Decking
	AGENT: Darling Geomatics

MILL SITE MAP





#### SCALE 1" = 1320 ft.

- 1. The above map depicts the <u>RCMS-733</u> mill site claim, which is located in Section(s) <u>21</u>, Township <u>18 SOUTH</u>, Range <u>16 EAST</u>, Gila & Salt River Meridian, Pima County, Arizona.
- 2. The type of corner and location monuments used are as follows: <u>2"X2"X5' WOOD POSTS</u>.
- 3. <u>The NORTHWEST CORNER of the claim is located 2293 feet North and 3974 feet East from the Southwest Corner of Section 21, T18S, R16E, Gila & Salt River Meridian, Pima County, Arizona.</u> The bearings of side lines are <u>EAST</u> and <u>WEST</u> and the bearings of the end lines are <u>NORTH</u> and <u>SOUTH</u>. Distances in feet between claim corners are 330 feet for end lines and 660 for side lines.

AMC 457925





## LOCATION NOTICE FOR MILL SITE CLAIM

NOTICE IS HEREBY GIVEN that the RCMS-734 mill site claim

has been located by:

Rosemont Copper Company 5255 East Williams Circle Suite 1065 Tucson, Arizona 85711

100	무	1019	BLI
BLM	0		
Date	E	OCT	NH H
Stamp	$\overline{\mathbf{x}}$		SIC
	N	_	- A-
	RIZ	σ	B
	0	N	
		2: 4	R
		5	C

D

N C

5

The general course of this claim is <u>WEST TO EAST</u> and it is situated in the Rosemont Mining District in <u>Pima</u> County, Arizona. This claim is <u>660</u> feet in length and <u>330</u> feet in width, comprising approximately 5 acres. This claim is marked by five monuments, one at each corner and one at the location monument of each claim.

The location monument on which this notice is posted is situated within:

Section <u>21</u>, Township <u>18 SOUTH</u>, Range <u>16 EAST</u>, Gila & Salt River Meridian, Pima County, Arizona and this claim encompasses portions of the following quarter section(s): <u>THE SE 1/4 OF SECTION 21 & THE NE 1/4 OF SECTION</u> <u>21, T18S, R16E</u>, Gila & Salt River Meridian, Pima County, Arizona.

The location monument is set inside the <u>SOUTHWEST</u> corner of the claim, approximately 1 foot <u>EAST</u> of the <u>WEST</u> line of the claim and 1 foot <u>NORTH</u> of the <u>SOUTH</u> line of the claim.

The locality of this claim with reference to some natural object or permanent monument and additional information (if any) concerning its locality are as follows:

The SOUTHWEST CORNER of the claim is located 2623 feet North and 4634 feet East from the Southwest Corner of Section 21, T18S, R16E, Gila & Salt River Meridian, Pima County, Arizona.

The undersigned, as agent for and on behalf of the locator, claims the ground as described above and as set forth on the attached claim map. This mill site claim is not intended to encroach on any private fee property or federal land that is not open for location. This mill site claim has been located for the purpose of appropriating nonmineral land (if any) that may lie within the boundaries of the underlying lode claim(s). This mill site claim is not intended as an abandonment of the underlying lode claim(s).

DATED AND POSTED on the ground this

28th day of September 2019. AGENT: Darling Geomatics

MILL SITE MAP

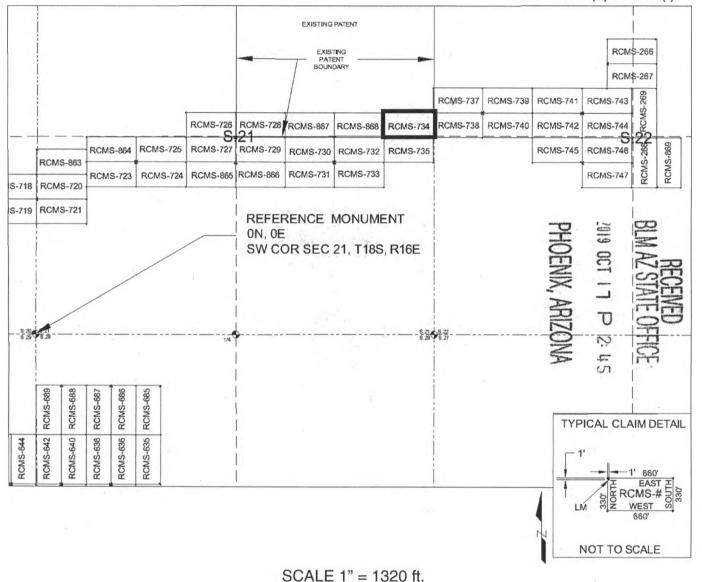
Mill Site (x) Placer ()

AM

04

З

92



- 1. The above map depicts the <u>RCMS-734</u> mill site claim, which is located in Section(s) <u>21</u>, Township <u>18 SOUTH</u>, Range <u>16 EAST</u>, Gila & Salt River Meridian, Pima County, Arizona.
- 2. The type of corner and location monuments used are as follows: <u>2"X2"X5' WOOD POSTS</u>.
- 3. <u>The SOUTHWEST CORNER of the claim is located 2623 feet North and 4634 feet East from the Southwest Corner of Section 21, T18S, R16E, Gila & Salt River Meridian, Pima County, Arizona</u>. The bearings of side lines are <u>EAST</u> and <u>WEST</u> and the bearings of the end lines are <u>NORTH</u> and <u>SOUTH</u>. Distances in feet between claim corners are 330 feet for end lines and 660 for side lines.



#### LOCATION NOTICE FOR MILL SITE CLAIM

NOTICE IS HEREBY GIVEN that the RCMS-735 mill site claim

has been located by:

Rosemont Copper Company 5255 East Williams Circle Suite 1065 Tucson, Arizona 85711

BLM Date Stamp	PHOENIX, ARIZONA	2019 OCT 17 P 2: 45	RECEIVED BLM AZ STATE OFFICE
----------------------	------------------	---------------------	---------------------------------

MC 0

5-

S

0

The general course of this claim is WEST TO EAST and it is situated in the Rosemont Mining District in Pima County, Arizona. This claim is 660 feet in length and 330 feet in width, comprising approximately 5 acres. This claim is marked by five monuments, one at each corner and one at the location monument of each claim.

The location monument on which this notice is posted is situated within:

Section 21, Township 18 SOUTH, Range 16 EAST, Gila & Salt River Meridian, Pima County, Arizona and this claim encompasses portions of the following quarter section(s): THE SE 1/4 OF SECTION 21, T18S, R16E, Gila & Salt River Meridian, Pima County, Arizona.

The location monument is set inside the NORTHWEST corner of the claim, approximately 1 foot EAST of the WEST line of the claim and 1 foot SOUTH of the NORTH line of the claim.

The locality of this claim with reference to some natural object or permanent monument and additional information (if any) concerning its locality are as follows:

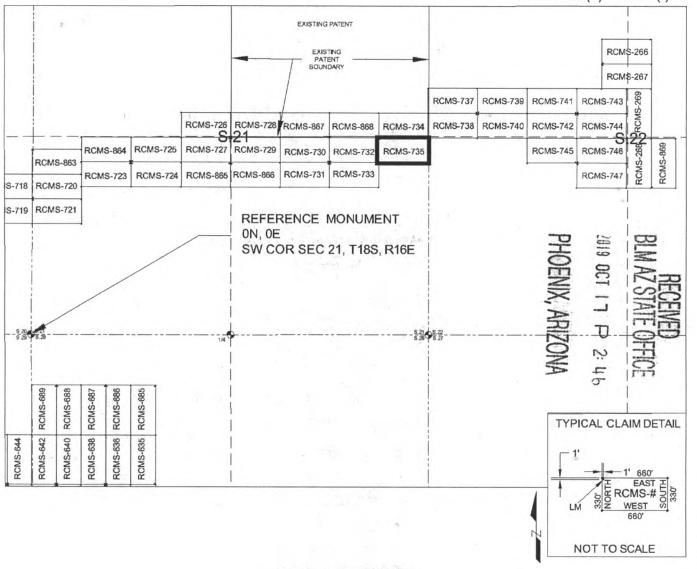
The NORTHWEST CORNER of the claim is located 2623 feet North and 4634 feet East from the Southwest Corner of Section 21, T18S, R16E, Gila & Salt River Meridian, Pima County, Arizona.

The undersigned, as agent for and on behalf of the locator, claims the ground as described above and as set forth on 3 the attached claim map. This mill site claim is not intended to encroach on any private fee property or federal land that is not open for location. This mill site claim has been located for the purpose of appropriating nonmineral land (if any) that may lie within the boundaries of the underlying lode claim(s). This mill site claim is not intended as an abandonment of the underlying lode claim(s).

DATED AND POSTED on the ground this	28th day of September, 2019.	
	By: <u>Accuid Declin</u> AGENT: Darling Geomatics	
	AGENT: Darling Geomatics	

MILL SITE MAP

Mill Site (x) Placer ()



## SCALE 1" = 1320 ft.

- 1. The above map depicts the <u>RCMS-735</u> mill site claim, which is located in Section(s) <u>21</u>, Township <u>18 SOUTH</u>, Range <u>16 EAST</u>, Gila & Salt River Meridian, Pima County, Arizona.
- 2. The type of corner and location monuments used are as follows: <u>2"X2"X5' WOOD POSTS</u>.
- 3. <u>The NORTHWEST CORNER of the claim is located 2623 feet North and 4634 feet East from the Southwest Corner of Section 21, T18S, R16E, Gila & Salt River Meridian, Pima County, Arizona.</u> The bearings of side lines are <u>EAST</u> and <u>WEST</u> and the bearings of the end lines are <u>NORTH</u> and <u>SOUTH</u>. Distances in feet between claim corners are 330 feet for end lines and 660 for side lines.

AMC457927





### LOCATION NOTICE FOR MILL SITE CLAIM

NOTICE IS HEREBY GIVEN that the RCMS-737 mill site claim

has been located by:

Rosemont Copper Company 5255 East Williams Circle Suite 1065 Tucson, Arizona 85711

	꾸	101	B
BLM	Ó	2019 OCT	
Date	P	CT	N P P
Stamp	×,	-	Sig.
	A	-	<b>A</b>
		υ	00
	0	N.	
	1>	=	

100

CH

5

0

28

The general course of this claim is <u>EAST TO WEST</u> and it is situated in the Rosemont Mining District in <u>Pima</u> County, Arizona. This claim is <u>660</u> feet in length and <u>330</u> feet in width, comprising approximately 5 acres. This claim is marked by five monuments, one at each corner and one at the location monument of each claim.

The location monument on which this notice is posted is situated within:

Section <u>22</u>, Township <u>18 SOUTH</u>, Range <u>16 EAST</u>, Gila & Salt River Meridian, Pima County, Arizona and this claim encompasses portions of the following quarter section(s): <u>THE NW 1/4 OF SECTION 22 & THE NE 1/4 OF SECTION</u> <u>21, T18S, R16E</u>, Gila & Salt River Meridian, Pima County, Arizona.

The location monument is set inside the <u>SOUTHEAST</u> corner of the claim, approximately 1 foot <u>WEST</u> of the <u>EAST</u> line of the claim and 1 foot <u>NORTH</u> of the <u>SOUTH</u> line of the claim.

The locality of this claim with reference to some natural object or permanent monument and additional information (if any) concerning its locality are as follows:

The SOUTHEAST CORNER of the claim is located 2953 feet North and 5954 feet East from the Southwest Corner of Section 21, T18S, R16E, Gila & Salt River Meridian, Pima County, Arizona.

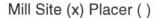
The undersigned, as agent for and on behalf of the locator, claims the ground as described above and as set forth on the attached claim map. This mill site claim is not intended to encroach on any private fee property or federal land that is not open for location. This mill site claim has been located for the purpose of appropriating nonmineral land (if any) that may lie within the boundaries of the underlying lode claim(s). This mill site claim is not intended as an abandonment of the underlying lode claim(s).

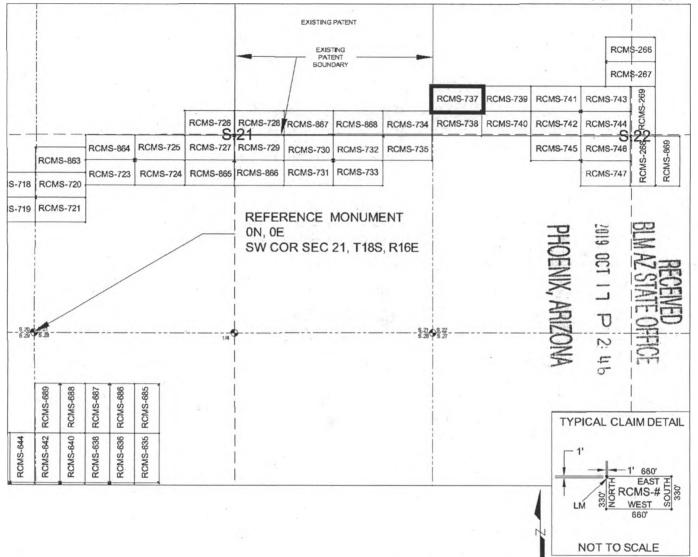
DATED AND POSTED on the ground this \_ 30th day of September , 2019.

AGENT: Darling Geomatics

•

### MILL SITE MAP





#### SCALE 1" = 1320 ft.

- 1. The above map depicts the <u>RCMS-737</u> mill site claim, which is located in Section(s) <u>21 & 22</u>, Township <u>18 SOUTH</u>, Range <u>16 EAST</u>, Gila & Salt River Meridian, Pima County, Arizona.
- 2. The type of corner and location monuments used are as follows: <u>2"X2"X5' WOOD POSTS</u>.
- 3. <u>The SOUTHEAST CORNER of the claim is located 2953 feet North and 5954 feet East from the Southwest</u> <u>Corner of Section 21, T18S, R16E, Gila & Salt River Meridian, Pima County, Arizona</u>. The bearings of side lines are <u>EAST</u> and <u>WEST</u> and the bearings of the end lines are <u>NORTH</u> and <u>SOUTH</u>. Distances in feet between claim corners are 330 feet for end lines and 660 for side lines.





#### LOCATION NOTICE FOR MILL SITE CLAIM

NOTICE IS HEREBY GIVEN that the RCMS-738 mill site claim

has been located by:

Rosemont Copper Company 5255 East Williams Circle Suite 1065 Tucson, Arizona 85711

		1-	00
BLM	王	2019	
Date	R	00	2-
Stamp	2		SE
	X. P	_	时期
	RIZ	σ	Ge
	0	2	H
	5	5	R

The general course of this claim is <u>EAST TO WEST</u> and it is situated in the Rosemont Mining District in <u>Pima</u> County, Arizona. This claim is <u>660</u> feet in length and <u>330</u> feet in width, comprising approximately 5 acres. This claim is marked by five monuments, one at each corner and one at the location monument of each claim.

The location monument on which this notice is posted is situated within:

Section <u>22</u>, Township <u>18 SOUTH</u>, Range <u>16 EAST</u>, Gila & Salt River Meridian, Pima County, Arizona and this claim encompasses portions of the following quarter section(s): <u>THE SW 1/4 OF SECTION 22</u>, <u>THE SE 1/4 OF SECTION</u> <u>21</u>, <u>THE NW 1/4 OF SECTION 22</u> & <u>THE NE 1/4 OF SECTION 21</u>, <u>T18S</u>, <u>R16E</u>, Gila & Salt River Meridian, Pima County, Arizona.

The location monument is set inside the <u>NORTHEAST</u> corner of the claim, approximately 1 foot <u>WEST</u> of the <u>EAST</u> line of the claim and 1 foot <u>SOUTH</u> of the <u>NORTH</u> line of the claim.

The locality of this claim with reference to some natural object or permanent monument and additional information (if any) concerning its locality are as follows:

The NORTHEAST CORNER of the claim is located 2953 feet North and 5954 feet East from the Southwest Corner of Section 21, T18S, R16E, Gila & Salt River Meridian, Pima County, Arizona.

The undersigned, as agent for and on behalf of the locator, claims the ground as described above and as set forth on the attached claim map. This mill site claim is not intended to encroach on any private fee property or federal land that is not open for location. This mill site claim has been located for the purpose of appropriating nonmineral land (if any) that may lie within the boundaries of the underlying lode claim(s). This mill site claim is not intended as an abandonment of the underlying lode claim(s).

DATED AND POSTED on the ground this \_\_\_\_

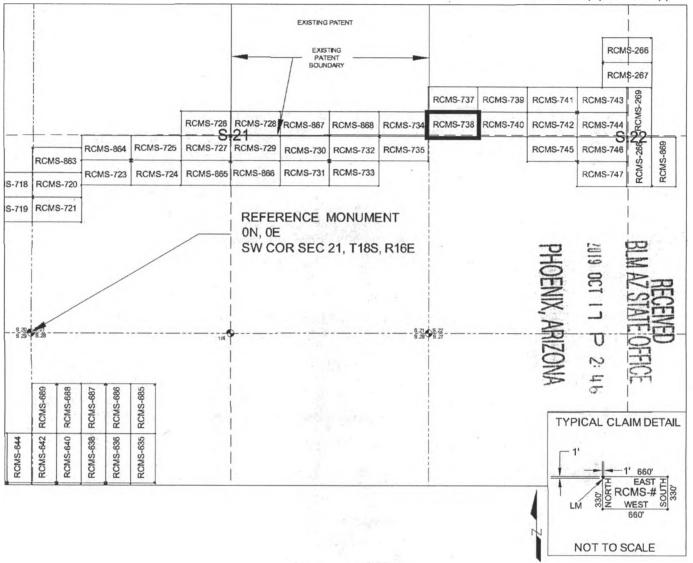
30th day of September , 2019. **GENT: Darling Geomatics** 

0 5 5 0 N 0

A



Mill Site (x) Placer ()



# SCALE 1" = 1320 ft.

- 1. The above map depicts the <u>RCMS-738</u> mill site claim, which is located in Section(s) <u>21 & 22</u>, Township <u>18 SOUTH</u>, Range <u>16 EAST</u>, Gila & Salt River Meridian, Pima County, Arizona.
- 2. The type of corner and location monuments used are as follows: <u>2"X2"X5' WOOD POSTS</u>.
- 3. <u>The NORTHEAST CORNER of the claim is located 2953 feet North and 5954 feet East from the Southwest</u> <u>Corner of Section 21, T18S, R16E, Gila & Salt River Meridian, Pima County, Arizona</u>. The bearings of side lines are <u>EAST</u> and <u>WEST</u> and the bearings of the end lines are <u>NORTH</u> and <u>SOUTH</u>. Distances in feet between claim corners are 330 feet for end lines and 660 for side lines.





#### LOCATION NOTICE FOR MILL SITE CLAIM

NOTICE IS HEREBY GIVEN that the RCMS-739 mill site claim

has been located by:

Rosemont Copper Company 5255 East Williams Circle Suite 1065 Tucson, Arizona 85711

BLM	2.	무	2019	
Date		ō	00	
Stamp		E	CT	NR
		$\geq$		SA
		P	_	=×
		R	υ	00
		0	N	
		S	=	Fri

D

0

-

S

202

 $\square$ 

The general course of this claim is <u>WEST TO EAST</u> and it is situated in the Rosemont Mining District in <u>Pima</u> County, Arizona. This claim is <u>660</u> feet in length and <u>330</u> feet in width, comprising approximately 5 acres. This claim is marked by five monuments, one at each corner and one at the location monument of each claim.

The location monument on which this notice is posted is situated within:

Section <u>22</u>, Township <u>18 SOUTH</u>, Range <u>16 EAST</u>, Gila & Salt River Meridian, Pima County, Arizona and this claim encompasses portions of the following quarter section(s): <u>THE NW 1/4 OF SECTION 22</u>, <u>T18S</u>, <u>R16E</u>, Gila & Salt River Meridian, Pima County, Arizona.

The location monument is set inside the <u>SOUTHWEST</u> corner of the claim, approximately 1 foot <u>EAST</u> of the <u>WEST</u> line of the claim and 1 foot <u>NORTH</u> of the <u>SOUTH</u> line of the claim.

The locality of this claim with reference to some natural object or permanent monument and additional information (if any) concerning its locality are as follows:

The SOUTHWEST CORNER of the claim is located 2953 feet North and 5954 feet East from the Southwest Corner of Section 21, T18S, R16E, Gila & Salt River Meridian, Pima County, Arizona.

The undersigned, as agent for and on behalf of the locator, claims the ground as described above and as set forth on the attached claim map. This mill site claim is not intended to encroach on any private fee property or federal land that is not open for location. This mill site claim has been located for the purpose of appropriating nonmineral land (if any) that may lie within the boundaries of the underlying lode claim(s). This mill site claim is not intended as an abandonment of the underlying lode claim(s).

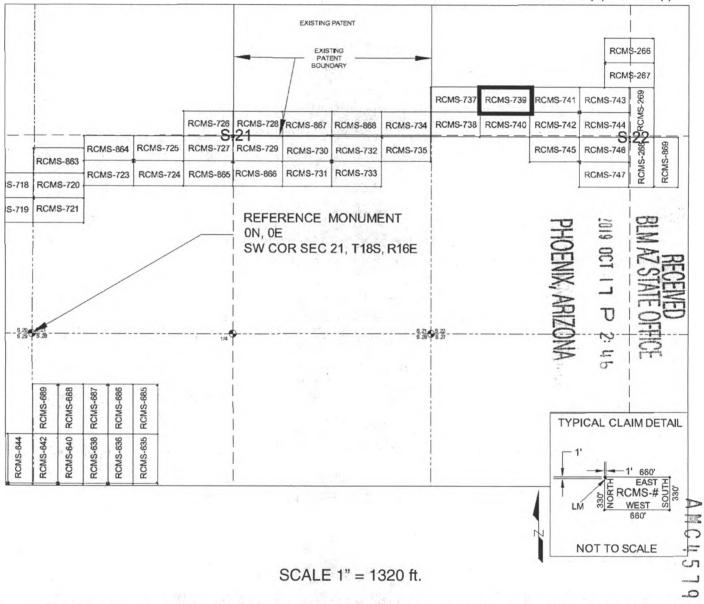
AGENT: Darling Geomatics

DATED AND POSTED on the ground this \_\_\_\_\_\_ day of Jostenher . 2019.



MILL SITE MAP

Mill Site (x) Placer ()



- 1. The above map depicts the <u>RCMS-739</u> mill site claim, which is located in Section(s) <u>22</u>, Township <u>18 SOUTH</u>, Range <u>16 EAST</u>, Gila & Salt River Meridian, Pima County, Arizona.
- 2. The type of corner and location monuments used are as follows: <u>2"X2"X5' WOOD POSTS</u>.
- 3. <u>The SOUTHWEST CORNER of the claim is located 2953 feet North and 5954 feet East from the Southwest</u> <u>Corner of Section 21, T18S, R16E, Gila & Salt River Meridian, Pima County, Arizona</u>. The bearings of side lines are <u>EAST</u> and <u>WEST</u> and the bearings of the end lines are <u>NORTH</u> and <u>SOUTH</u>. Distances in feet between claim corners are 330 feet for end lines and 660 for side lines.



### LOCATION NOTICE FOR MILL SITE CLAIM

NOTICE IS HEREBY GIVEN that the RCMS-740 mill site claim

has been located by:

Rosemont Copper Company 5255 East Williams Circle Suite 1065 Tucson, Arizona 85711

BLM	꾿	1819	
Date	R	8	2
Stamp	2		2 R R
	X	_	M
	ARIZ	σ	ED
	0	N	-11

DIE

C 4 5

0

53

The general course of this claim is <u>WEST TO EAST</u> and it is situated in the Rosemont Mining District in <u>Pima</u> County, Arizona. This claim is <u>660</u> feet in length and <u>330</u> feet in width, comprising approximately 5 acres. This claim is marked by five monuments, one at each corner and one at the location monument of each claim.

The location monument on which this notice is posted is situated within:

Section <u>22</u>, Township <u>18 SOUTH</u>, Range <u>16 EAST</u>, Gila & Salt River Meridian, Pima County, Arizona and this claim encompasses portions of the following quarter section(s): <u>THE NW 1/4 OF SECTION 22 & THE SW 1/4 OF SECTION</u> <u>22, T18S, R16E</u>, Gila & Salt River Meridian, Pima County, Arizona.

The location monument is set inside the <u>NORTHWEST</u> corner of the claim, approximately 1 foot <u>EAST</u> of the <u>WEST</u> line of the claim and 1 foot <u>SOUTH</u> of the <u>NORTH</u> line of the claim.

The locality of this claim with reference to some natural object or permanent monument and additional information (if any) concerning its locality are as follows:

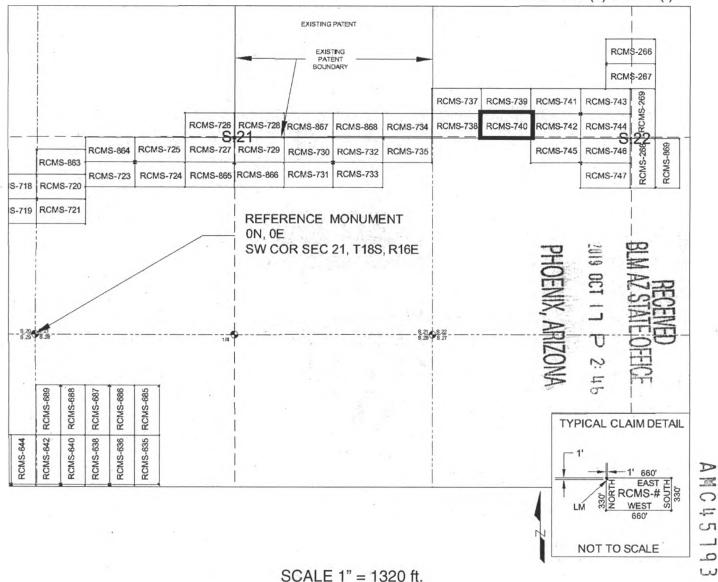
The NORTHWEST CORNER of the claim is located 2953 feet North and 5954 feet East from the Southwest Corner of Section 21, T18S, R16E, Gila & Salt River Meridian, Pima County, Arizona.

The undersigned, as agent for and on behalf of the locator, claims the ground as described above and as set forth on the attached claim map. This mill site claim is not intended to encroach on any private fee property or federal land that is not open for location. This mill site claim has been located for the purpose of appropriating nonmineral land (if any) that may lie within the boundaries of the underlying lode claim(s). This mill site claim is not intended as an abandonment of the underlying lode claim(s).

DATED AND POSTED on the ground this 30th day of September 2019. AGENT: Darling Geomatics

MILL SITE MAP

Mill Site (x) Placer ()



- 1. The above map depicts the <u>RCMS-740</u> mill site claim, which is located in Section(s) <u>22</u>, Township <u>18 SOUTH</u>, Range <u>16 EAST</u>, Gila & Salt River Meridian, Pima County, Arizona.
- 2. The type of corner and location monuments used are as follows: <u>2"X2"X5' WOOD POSTS</u>.
- 3. <u>The NORTHWEST CORNER of the claim is located 2953 feet North and 5954 feet East from the Southwest Corner of Section 21, T18S, R16E, Gila & Salt River Meridian, Pima County, Arizona.</u> The bearings of side lines are <u>EAST</u> and <u>WEST</u> and the bearings of the end lines are <u>NORTH</u> and <u>SOUTH</u>. Distances in feet between claim corners are 330 feet for end lines and 660 for side lines.





#### LOCATION NOTICE FOR MILL SITE CLAIM

NOTICE IS HEREBY GIVEN that the RCMS-741 mill site claim

has been located by:

Rosemont Copper Company 5255 East Williams Circle Suite 1065 Tucson, Arizona 85711

BLM	ž	1919	BLW
Date	m	3	P
Stamp	6		SH
	1	1	刘玉
	ARIZ	σ	FB
	0	N	
	5		2

D

0

5

The general course of this claim is <u>EAST TO WEST</u> and it is situated in the Rosemont Mining District in <u>Pima</u> County, Arizona. This claim is <u>660</u> feet in length and <u>330</u> feet in width, comprising approximately 5 acres. This claim is marked by five monuments, one at each corner and one at the location monument of each claim.

The location monument on which this notice is posted is situated within:

Section <u>22</u>, Township <u>18 SOUTH</u>, Range <u>16 EAST</u>, Gila & Salt River Meridian, Pima County, Arizona and this claim encompasses portions of the following quarter section(s): <u>THE NW 1/4 OF SECTION 22</u>, <u>T18S</u>, <u>R16E</u>, Gila & Salt River Meridian, Pima County, Arizona.

The location monument is set inside the <u>SOUTHEAST</u> corner of the claim, approximately 1 foot <u>WEST</u> of the <u>EAST</u> line of the claim and 1 foot <u>NORTH</u> of the <u>SOUTH</u> line of the claim.

The locality of this claim with reference to some natural object or permanent monument and additional information (if any) concerning its locality are as follows:

The SOUTHEAST CORNER of the claim is located 2953 feet North and 7274 feet East from the Southwest Corner of Section 21, T18S, R16E, Gila & Salt River Meridian, Pima County, Arizona.

The undersigned, as agent for and on behalf of the locator, claims the ground as described above and as set forth on the attached claim map. This mill site claim is not intended to encroach on any private fee property or federal land that is not open for location. This mill site claim has been located for the purpose of appropriating nonmineral land (if any) that may lie within the boundaries of the underlying lode claim(s). This mill site claim is not intended as an abandonment of the underlying lode claim(s).

DATED AND POSTED on the ground this \_ 30th day of September **GENT: Darling Geomatics** 

MILL SITE MAP

Mill Site (x) Placer ()

D

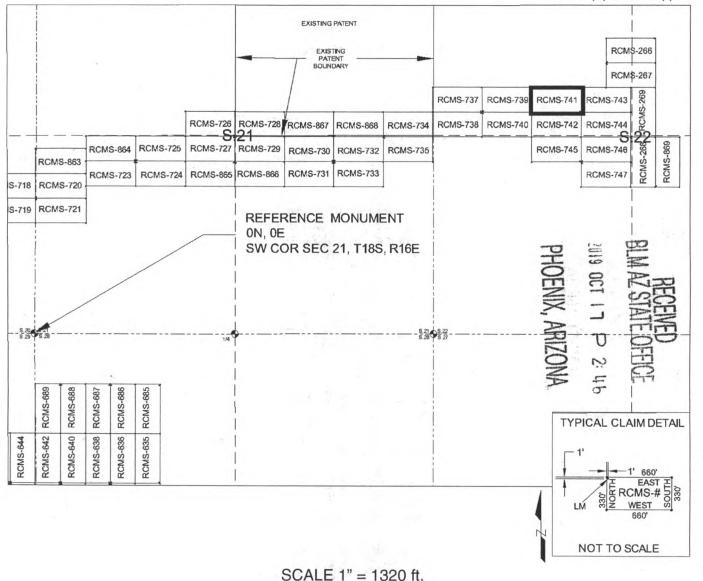
0

----

S

202

2



- 1. The above map depicts the <u>RCMS-741</u> mill site claim, which is located in Section(s) <u>22</u>, Township <u>18 SOUTH</u>, Range <u>16 EAST</u>, Gila & Salt River Meridian, Pima County, Arizona.
- 2. The type of corner and location monuments used are as follows: <u>2"X2"X5' WOOD POSTS</u>.
- 3. <u>The SOUTHEAST CORNER of the claim is located 2953 feet North and 7274 feet East from the Southwest</u> <u>Corner of Section 21, T18S, R16E, Gila & Salt River Meridian, Pima County, Arizona</u>. The bearings of side lines are <u>EAST</u> and <u>WEST</u> and the bearings of the end lines are <u>NORTH</u> and <u>SOUTH</u>. Distances in feet between claim corners are 330 feet for end lines and 660 for side lines.





#### LOCATION NOTICE FOR MILL SITE CLAIM

NOTICE IS HEREBY GIVEN that the RCMS-742 mill site claim

has been located by:

Rosemont Copper Company 5255 East Williams Circle Suite 1065 Tucson, Arizona 85711

BLM	무	1019	BIN
Date	B	OCT	AB
Stamp	N		SB
	A	_	AE
	R	υ	<u> </u>
	0	N	
	A	F	FT

D

300

Cu

S

The general course of this claim is <u>EAST TO WEST</u> and it is situated in the Rosemont Mining District in <u>Pima</u> County, Arizona. This claim is <u>660</u> feet in length and <u>330</u> feet in width, comprising approximately 5 acres. This claim is marked by five monuments, one at each corner and one at the location monument of each claim.

The location monument on which this notice is posted is situated within:

Section <u>22</u>, Township <u>18 SOUTH</u>, Range <u>16 EAST</u>, Gila & Salt River Meridian, Pima County, Arizona and this claim encompasses portions of the following quarter section(s): <u>THE NW 1/4 OF SECTION 22 & THE SW 1/4 OF SECTION</u> <u>22, T18S, R16E</u>, Gila & Salt River Meridian, Pima County, Arizona.

The location monument is set inside the <u>NORTHEAST</u> corner of the claim, approximately 1 foot <u>WEST</u> of the <u>EAST</u> line of the claim and 1 foot <u>SOUTH</u> of the <u>NORTH</u> line of the claim.

The locality of this claim with reference to some natural object or permanent monument and additional information (if any) concerning its locality are as follows:

The NORTHEAST CORNER of the claim is located 2953 feet North and 7274 feet East from the Southwest Corner of Section 21, T18S, R16E, Gila & Salt River Meridian, Pima County, Arizona.

The undersigned, as agent for and on behalf of the locator, claims the ground as described above and as set forth on the attached claim map. This mill site claim is not intended to encroach on any private fee property or federal land that will is not open for location. This mill site claim has been located for the purpose of appropriating nonmineral land (if any) that may lie within the boundaries of the underlying lode claim(s). This mill site claim is not intended as an abandonment of the underlying lode claim(s).

DATED AND POSTED on the ground this 30th day of September, 2019.

VT: Darling Geomatics



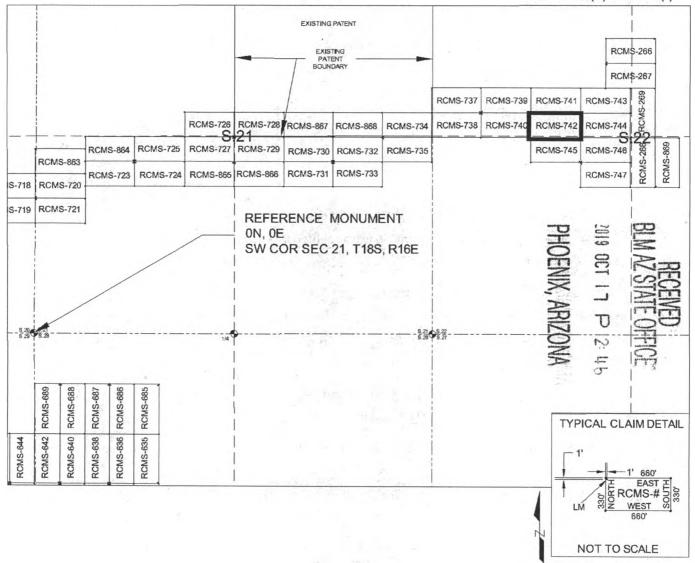
Mill Site (x) Placer ()

D

N C

5

w



# SCALE 1" = 1320 ft.

- The above map depicts the <u>RCMS-742</u> mill site claim, which is located in Section(s) <u>22</u>, Township <u>18 SOUTH</u>, ----Range <u>16 EAST</u>, Gila & Salt River Meridian, Pima County, Arizona.
- 2. The type of corner and location monuments used are as follows: <u>2"X2"X5' WOOD POSTS</u>.
- 3. <u>The NORTHEAST CORNER of the claim is located 2953 feet North and 7274 feet East from the Southwest Corner of Section 21, T18S, R16E, Gila & Salt River Meridian, Pima County, Arizona.</u> The bearings of side lines are <u>EAST</u> and <u>WEST</u> and the bearings of the end lines are <u>NORTH</u> and <u>SOUTH</u>. Distances in feet between claim corners are 330 feet for end lines and 660 for side lines.





# LOCATION NOTICE FOR MILL SITE CLAIM

NOTICE IS HEREBY GIVEN that the RCMS-743 mill site claim

has been located by:

Rosemont Copper Company 5255 East Williams Circle Suite 1065 Tucson, Arizona 85711

BLM		HOE	2019 OC	IMA
Date Stamp		XIN	1	STEO
		A		
		R	υ	SP
	-	ANC	2.4	Ś

The general course of this claim is <u>WEST TO EAST</u> and it is situated in the Rosemont Mining District in <u>Pima</u> County, Arizona. This claim is <u>660</u> feet in length and <u>330</u> feet in width, comprising approximately 5 acres. This claim is marked by five monuments, one at each corner and one at the location monument of each claim.

The location monument on which this notice is posted is situated within:

Section <u>22</u>, Township <u>18 SOUTH</u>, Range <u>16 EAST</u>, Gila & Salt River Meridian, Pima County, Arizona and this claim encompasses portions of the following quarter section(s): <u>THE NW 1/4 OF SECTION 22</u>, <u>T18S</u>, <u>R16E</u>, Gila & Salt River Meridian, Pima County, Arizona.

The location monument is set inside the <u>SOUTHWEST</u> corner of the claim, approximately 1 foot <u>EAST</u> of the <u>WEST</u> line of the claim and 1 foot <u>NORTH</u> of the <u>SOUTH</u> line of the claim.

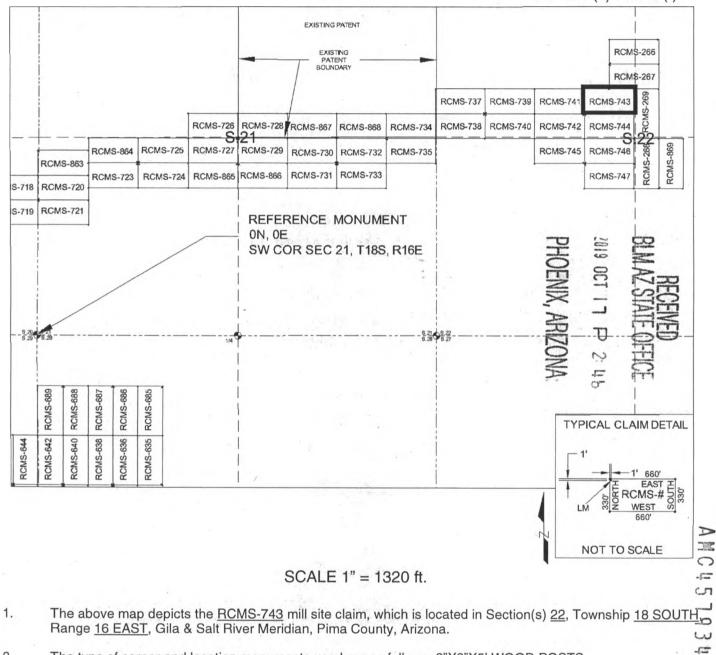
The locality of this claim with reference to some natural object or permanent monument and additional information (if any) concerning its locality are as follows:

The SOUTHWEST CORNER of the claim is located 2953 feet North and 7274 feet East from the Southwest Corner of Section 21, T18S, R16E, Gila & Salt River Meridian, Pima County, Arizona.

DATED AND POSTED on the ground this 30th day of September 2019. NT: Darling Geomatics

# MILL SITE MAP

Mill Site (x) Placer ()



- 2. The type of corner and location monuments used are as follows: <u>2"X2"X5' WOOD POSTS</u>.
- <u>The SOUTHWEST CORNER of the claim is located 2953 feet North and 7274 feet East from the Southwest</u> <u>Corner of Section 21, T18S, R16E, Gila & Salt River Meridian, Pima County, Arizona</u>. The bearings of side lines are <u>EAST</u> and <u>WEST</u> and the bearings of the end lines are <u>NORTH</u> and <u>SOUTH</u>. Distances in feet between claim corners are 330 feet for end lines and 660 for side lines.





NOTICE IS HEREBY GIVEN that the RCMS-744 mill site claim

has been located by:

Rosemont Copper Company 5255 East Williams Circle Suite 1065 Tucson, Arizona 85711

BLM Date Stamp	PHOENIX, ARIZONA	2019 OCT 17 P 2: 47	RECEIVED BLM AZ STATE OFFICE	
----------------------	------------------	---------------------	---------------------------------	--

0

с СП

The general course of this claim is <u>WEST TO EAST</u> and it is situated in the Rosemont Mining District in <u>Pima</u> County, Arizona. This claim is <u>660</u> feet in length and <u>330</u> feet in width, comprising approximately 5 acres. This claim is marked by five monuments, one at each corner and one at the location monument of each claim.

The location monument on which this notice is posted is situated within:

Section <u>22</u>, Township <u>18 SOUTH</u>, Range <u>16 EAST</u>, Gila & Salt River Meridian, Pima County, Arizona and this claim encompasses portions of the following quarter section(s): <u>THE NW 1/4 OF SECTION 22 & THE SW 1/4 OF SECTION</u> <u>22, T18S, R16E</u>, Gila & Salt River Meridian, Pima County, Arizona.

The location monument is set inside the <u>NORTHWEST</u> corner of the claim, approximately 1 foot <u>EAST</u> of the <u>WEST</u> line of the claim and 1 foot <u>SOUTH</u> of the <u>NORTH</u> line of the claim.

The locality of this claim with reference to some natural object or permanent monument and additional information (if any) concerning its locality are as follows:

<u>The NORTHWEST CORNER of the claim is located 2953 feet North and 7274 feet East from the Southwest Corner of</u> <u>Section 21, T18S, R16E</u>, Gila & Salt River Meridian, Pima County, Arizona.

The undersigned, as agent for and on behalf of the locator, claims the ground as described above and as set forth on the attached claim map. This mill site claim is not intended to encroach on any private fee property or federal land that is not open for location. This mill site claim has been located for the purpose of appropriating nonmineral land (if any) that may lie within the boundaries of the underlying lode claim(s). This mill site claim is not intended as an abandonment of the underlying lode claim(s).

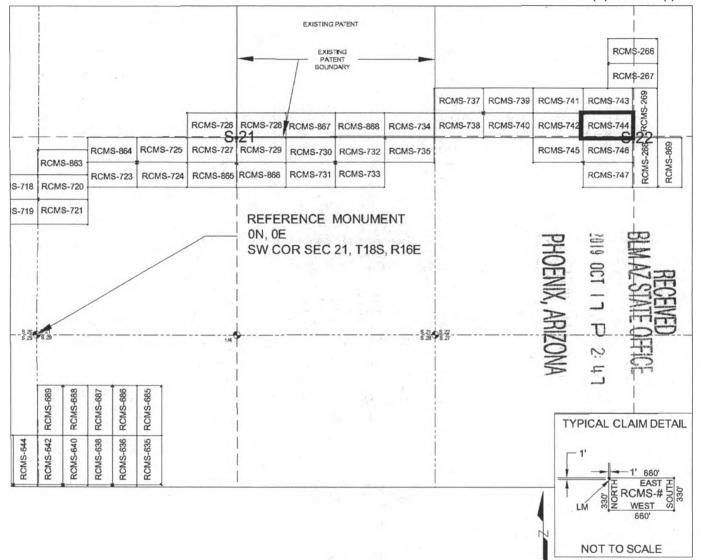
AGENT: Darling Geomatics

DATED AND POSTED on the ground this 30th day of September, 2019.



MILL SITE MAP

Mill Site (x) Placer ()



# SCALE 1" = 1320 ft.

- 1. The above map depicts the <u>RCMS-744</u> mill site claim, which is located in Section(s) <u>22</u>, Township <u>18 SOUTH</u>, Range <u>16 EAST</u>, Gila & Salt River Meridian, Pima County, Arizona.
- 2. The type of corner and location monuments used are as follows: <u>2"X2"X5' WOOD POSTS</u>.
- <u>The NORTHWEST CORNER of the claim is located 2953 feet North and 7274 feet East from the Southwest</u> <u>Corner of Section 21, T18S, R16E, Gila & Salt River Meridian, Pima County, Arizona</u>. The bearings of side lines are <u>EAST</u> and <u>WEST</u> and the bearings of the end lines are <u>NORTH</u> and <u>SOUTH</u>. Distances in feet between claim corners are 330 feet for end lines and 660 for side lines.

AMC457935



# LOCATION NOTICE FOR MILL SITE CLAIM

NOTICE IS HEREBY GIVEN that the <u>RCMS-745</u> mill site claim

has been located by:

Rosemont Copper Company 5255 East Williams Circle Suite 1065 Tucson, Arizona 85711

BLM	꾿	2019	BLM
Date	OEN	OCI	2ª
Stamp	X		SB
	A	-	AR
	RIZ	υ	OC
	9	N	当
	A	÷,	řń

D

C

5

\_

2

0

The general course of this claim is <u>EAST TO WEST</u> and it is situated in the Rosemont Mining District in <u>Pima</u> County, Arizona. This claim is <u>660</u> feet in length and <u>330</u> feet in width, comprising approximately 5 acres. This claim is marked by five monuments, one at each corner and one at the location monument of each claim.

The location monument on which this notice is posted is situated within:

Section <u>22</u>, Township <u>18 SOUTH</u>, Range <u>16 EAST</u>, Gila & Salt River Meridian, Pima County, Arizona and this claim encompasses portions of the following quarter section(s): <u>THE SW 1/4 OF SECTION 22</u>, <u>T18S</u>, <u>R16E</u>, Gila & Salt River Meridian, Pima County, Arizona.

The location monument is set inside the <u>SOUTHEAST</u> corner of the claim, approximately 1 foot <u>WEST</u> of the <u>EAST</u> line of the claim and 1 foot <u>NORTH</u> of the <u>SOUTH</u> line of the claim.

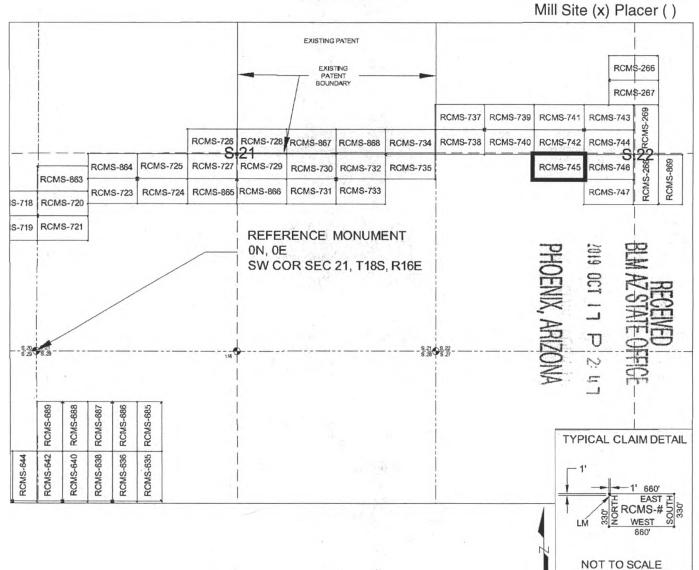
The locality of this claim with reference to some natural object or permanent monument and additional information (if any) concerning its locality are as follows:

The SOUTHEAST CORNER of the claim is located 2293 feet North and 7274 feet East from the Southwest Corner of Section 21, T18S, R16E, Gila & Salt River Meridian, Pima County, Arizona.

DATED AND POSTED on the ground this 30th day of September , 2019.

ENT: Darling Geomatics

MILL SITE MAP



### SCALE 1" = 1320 ft.

- The above map depicts the <u>RCMS-745</u> mill site claim, which is located in Section(s) <u>22</u>, Township <u>18 SOUTH</u>, Range <u>16 EAST</u>, Gila & Salt River Meridian, Pima County, Arizona.
- 2. The type of corner and location monuments used are as follows: <u>2"X2"X5' WOOD POSTS</u>.
- 3. <u>The SOUTHEAST CORNER of the claim is located 2293 feet North and 7274 feet East from the Southwest</u> <u>Corner of Section 21, T18S, R16E, Gila & Salt River Meridian, Pima County, Arizona</u>. The bearings of side lines are <u>EAST</u> and <u>WEST</u> and the bearings of the end lines are <u>NORTH</u> and <u>SOUTH</u>. Distances in feet between claim corners are 330 feet for end lines and 660 for side lines.

MC457936

D





### LOCATION NOTICE FOR MILL SITE CLAIM

NOTICE IS HEREBY GIVEN that the RCMS-746 mill site claim

has been located by:

Rosemont Copper Company 5255 East Williams Circle Suite 1065 Tucson, Arizona 85711

BLM	못	1019 OC1	BLN
Date	Ê	8	AB
Stamp	NIX N	-	SB
	P	_	AR
	B	υ	08
	0	N	
	atterion.		0

D

C

5

-03

The general course of this claim is <u>WEST TO EAST</u> and it is situated in the Rosemont Mining District in <u>Pima</u> County, Arizona. This claim is <u>660</u> feet in length and <u>330</u> feet in width, comprising approximately 5 acres. This claim is marked by five monuments, one at each corner and one at the location monument of each claim.

The location monument on which this notice is posted is situated within:

Section <u>22</u>, Township <u>18 SOUTH</u>, Range <u>16 EAST</u>, Gila & Salt River Meridian, Pima County, Arizona and this claim encompasses portions of the following quarter section(s): <u>THE SW 1/4 OF SECTION 22</u>, <u>T18S</u>, <u>R16E</u>, Gila & Salt River Meridian, Pima County, Arizona.

The location monument is set inside the <u>SOUTHWEST</u> corner of the claim, approximately 1 foot <u>EAST</u> of the <u>WEST</u> line of the claim and 1 foot <u>NORTH</u> of the <u>SOUTH</u> line of the claim.

The locality of this claim with reference to some natural object or permanent monument and additional information (if any) concerning its locality are as follows:

The SOUTHWEST CORNER of the claim is located 2293 feet North and 7274 feet East from the Southwest Corner of Section 21, T18S, R16E, Gila & Salt River Meridian, Pima County, Arizona.

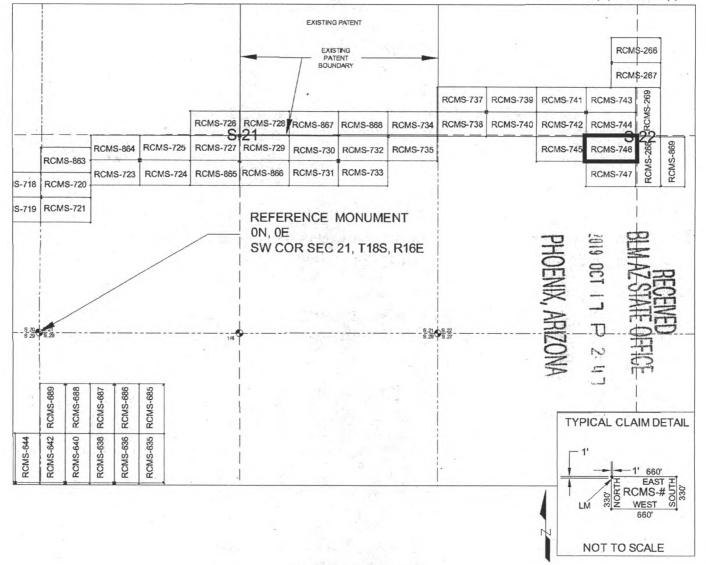
The undersigned, as agent for and on behalf of the locator, claims the ground as described above and as set forth on the attached claim map. This mill site claim is not intended to encroach on any private fee property or federal land that is not open for location. This mill site claim has been located for the purpose of appropriating nonmineral land (if any) that may lie within the boundaries of the underlying lode claim(s). This mill site claim is not intended as an abandonment of the underlying lode claim(s).

AGENT: Darling Geomatics

DATED AND POSTED on the ground this \_ 30th day of Section bey 2019.

MILL SITE MAP

Mill Site (x) Placer ()



# SCALE 1" = 1320 ft.

- 1. The above map depicts the <u>RCMS-746</u> mill site claim, which is located in Section(s) <u>22</u>, Township <u>18 SOUTH</u>, Range <u>16 EAST</u>, Gila & Salt River Meridian, Pima County, Arizona.
- 2. The type of corner and location monuments used are as follows: <u>2"X2"X5' WOOD POSTS</u>.
- 3. <u>The SOUTHWEST CORNER of the claim is located 2293 feet North and 7274 feet East from the Southwest Corner of Section 21, T18S, R16E, Gila & Salt River Meridian, Pima County, Arizona</u>. The bearings of side lines are <u>EAST</u> and <u>WEST</u> and the bearings of the end lines are <u>NORTH</u> and <u>SOUTH</u>. Distances in feet between claim corners are 330 feet for end lines and 660 for side lines.





# LOCATION NOTICE FOR MILL SITE CLAIM

NOTICE IS HEREBY GIVEN that the RCMS-747 mill site claim

has been located by:

**Rosemont Copper Company** 5255 East Williams Circle Suite 1065 Tucson, Arizona 85711

BLM Date Stamp	PHOENIX, ARIZONA	RECEIVED AZ STATE OF

D

200

The general course of this claim is WEST TO EAST and it is situated in the Rosemont Mining District in Pima County, Arizona. This claim is 660 feet in length and 330 feet in width, comprising approximately 5 acres. This claim is marked by five monuments, one at each corner and one at the location monument of each claim.

The location monument on which this notice is posted is situated within:

Section 22, Township 18 SOUTH, Range 16 EAST, Gila & Salt River Meridian, Pima County, Arizona and this claim encompasses portions of the following quarter section(s): THE SW 1/4 OF SECTION 22, T18S, R16E, Gila & Salt River Meridian, Pima County, Arizona.

The location monument is set inside the <u>NORTHWEST</u> corner of the claim, approximately 1 foot EAST of the WEST line of the claim and 1 foot SOUTH of the NORTH line of the claim.

The locality of this claim with reference to some natural object or permanent monument and additional information (if any) concerning its locality are as follows:

The NORTHWEST CORNER of the claim is located 2293 feet North and 7274 feet East from the Southwest Corner of Section 21, T18S, R16E, Gila & Salt River Meridian, Pima County, Arizona.

0 The undersigned, as agent for and on behalf of the locator, claims the ground as described above and as set forth on S the attached claim map. This mill site claim is not intended to encroach on any private fee property or federal land that is not open for location. This mill site claim has been located for the purpose of appropriating nonmineral land (if any) 0. UJ that may lie within the boundaries of the underlying lode claim(s). This mill site claim is not intended as an 00 abandonment of the underlying lode claim(s).

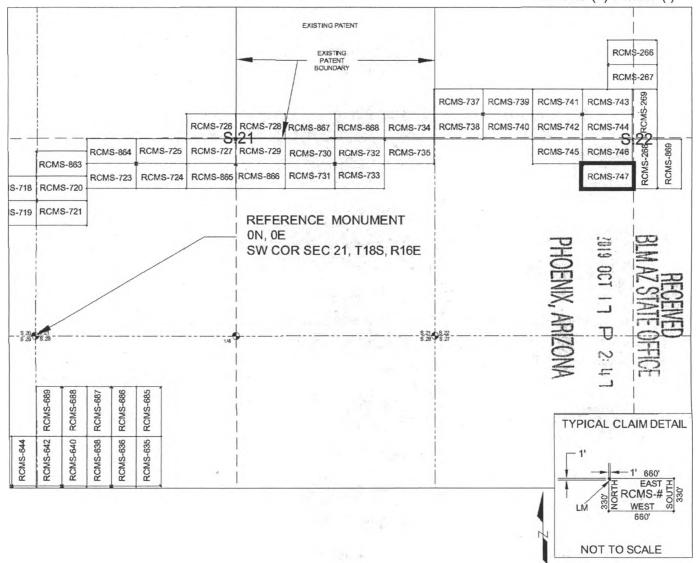
DATED AND POSTED on the ground this \_ 30th day of September 2019.

AGENT: Darling Geomatics



MILL SITE MAP

Mill Site (x) Placer ()



# SCALE 1" = 1320 ft.

- 1. The above map depicts the <u>RCMS-747</u> mill site claim, which is located in Section(s) <u>22</u>, Township <u>18 SOUTH</u>, Range <u>16 EAST</u>, Gila & Salt River Meridian, Pima County, Arizona.
- 2. The type of corner and location monuments used are as follows: <u>2"X2"X5' WOOD POSTS</u>.
- 3. <u>The NORTHWEST CORNER of the claim is located 2293 feet North and 7274 feet East from the Southwest</u> <u>Corner of Section 21, T18S, R16E, Gila & Salt River Meridian, Pima County, Arizona</u>. The bearings of side lines are <u>EAST</u> and <u>WEST</u> and the bearings of the end lines are <u>NORTH</u> and <u>SOUTH</u>. Distances in feet between claim corners are 330 feet for end lines and 660 for side lines.





## LOCATION NOTICE FOR MILL SITE CLAIM

NOTICE IS HEREBY GIVEN that the RCMS-767 mill site claim

has been located by:

Rosemont Copper Company 5255 East Williams Circle Suite 1065 Tucson, Arizona 85711

BLM Date Stamp	PHOENIX, ARIZONA	MIN OCT IN P 2: 47	RECEIVED BLM AZ STATE OFFICE	

The general course of this claim is <u>NORTH TO SOUTH</u>, and it is situated in the Rosemont Mining District in <u>Pima</u> County, Arizona. This claim is <u>660</u> feet in length and <u>330</u> feet in width, comprising approximately 5 acres. This claim is marked by five monuments, one at each corner and one at the location monument of each claim.

The location monument on which this notice is posted is situated within:

Section <u>31</u>, Township <u>18 SOUTH</u>, Range <u>16 EAST</u>, Gila & Salt River Meridian, Pima County, Arizona and this claim encompasses portions of the following quarter section(s): <u>THE SW 1/4 OF SECTION 31, T18S, R16E</u>, Gila & Salt River Meridian, Pima County, Arizona.

The location monument is set inside the <u>NORTHEAST</u> corner of the claim, approximately 1 foot <u>WEST</u> of the <u>EAST</u> line of the claim and 1 foot <u>SOUTH</u> of the <u>NORTH</u> line of the claim.

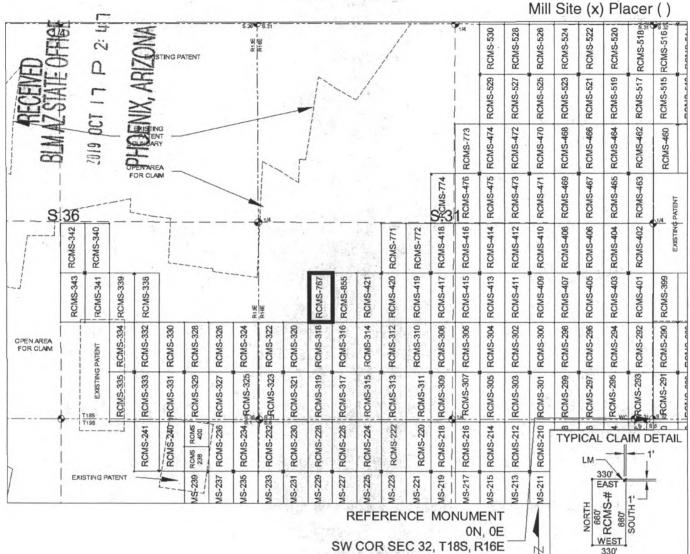
The locality of this claim with reference to some natural object or permanent monument and additional information (if any) concerning its locality are as follows:

The NORTHEAST CORNER of the claim is located 1940 feet North and 4279 feet West from the Southwest Corner of Section 32, T18S, R16E, Gila & Salt River Meridian, Pima County, Arizona.

	JOTA	~	
DATED AND POSTED on the ground this _	20 day of _	SEPT	, 2019.

By: JOEL EARTCHNER AGENT: Darling Geomatics

**MILL SITE MAP** 



SHOWN ABOVE CLAIM DETAIL

SCALE 1" = 1320 ft.

- 1. The above map depicts the <u>RCMS-767</u> mill site claim, which is located in Section(s) <u>31</u>, Township <u>18 SOUTH</u>, Range <u>16 EAST</u> Gila & Salt River Meridian, Pima County, Arizona.
- 2. The type of corner and location monuments used are as follows: <u>2"X2"X5' WOOD POSTS</u>.
- 3. <u>The NORTHEAST CORNER of the claim is located 1940 feet North and 4279 feet West from the Southwest</u> <u>Corner of Section 32, T18S, R16E, Gila & Salt River Meridian, Pima County, Arizona</u>. The bearings of side lines are <u>NORTH</u> and <u>SOUTH</u> and the bearings of the end lines are <u>EAST</u> and <u>WEST</u>. Distances in feet between claim corners are 330 feet for end lines and 660 for side lines.

MC457939

NOT TO SCALE

D





LOCATION NOTICE FOR MILL SITE (	CLAIM

NOTICE IS HEREBY GIVEN that the <u>RCMS-771</u> mill site claim

has been located by:

Rosemont Copper Company 5255 East Williams Circle Suite 1065 Tucson, Arizona 85711

			1.1
BLM	-0	12	(D)
Date	一	019	
Stamp	Ĕ	3	RI
	2		SE
	~	_	Sm
	R		TA
	R	υ	00
	0	N	
	<		22

N C

5-----

5

10

0

The general course of this claim is <u>SOUTH TO NORTH</u>, and it is situated in the Rosemont Mining District in <u>Pima</u> County, Arizona. This claim is <u>660</u> feet in length and <u>330</u> feet in width, comprising approximately 5 acres. This claim is marked by five monuments, one at each corner and one at the location monument of each claim.

The location monument on which this notice is posted is situated within:

Section <u>31</u>, Township <u>18 SOUTH</u>, Range <u>16 EAST</u>, Gila & Salt River Meridian, Pima County, Arizona and this claim encompasses portions of the following quarter section(s): <u>THE SW 1/4 OF SECTION 31, T18S, R16E</u>, Gila & Salt River Meridian, Pima County, Arizona.

The location monument is set inside the <u>SOUTHWEST</u> corner of the claim, approximately 1 foot <u>EAST</u> of the <u>WEST</u> line of the claim and 1 foot <u>NORTH</u> of the <u>SOUTH</u> line of the claim.

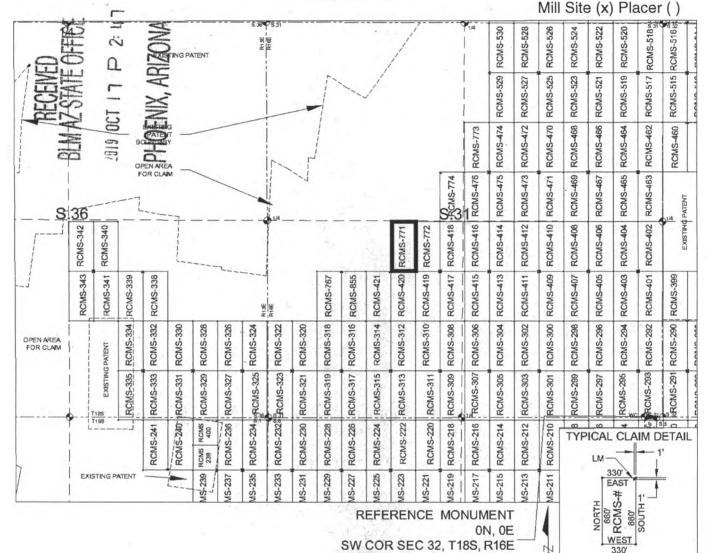
The locality of this claim with reference to some natural object or permanent monument and additional information (if any) concerning its locality are as follows:

The SOUTHWEST CORNER of the claim is located 1940 feet North and 3619 feet West from the Southwest Corner of Section 32, T18S, R16E, Gila & Salt River Meridian, Pima County, Arizona.

DATED AND POSTED on the ground this	20th day of SEPT	, 2019.
0		

BY: JOEL KAKTCHNER AGENT: Darling Geomatics

MILL SITE MAP



SCALE 1" = 1320 ft.

SHOWN ABOVE CLAIM DETAIL

- 1. The above map depicts the RCMS-771 mill site claim, which is located in Section(s) 31, Township 18 SOUTH. 0 Range 16 EAST Gila & Salt River Meridian, Pima County, Arizona.
- 2. The type of corner and location monuments used are as follows: 2"X2"X5' WOOD POSTS.
- The SOUTHWEST CORNER of the claim is located 1940 feet North and 3619 feet West from the Southwest 3. Corner of Section 32, T18S, R16E, Gila & Salt River Meridian, Pima County, Arizona. The bearings of side lines are NORTH and SOUTH and the bearings of the end lines are EAST and WEST. Distances in feet between claim corners are 330 feet for end lines and 660 for side lines.

23 0 ---S 1 0 ----

NOT TO SCALE

D









### LOCATION NOTICE FOR MILL SITE CLAIM

NOTICE IS HEREBY GIVEN that the RCMS-772 mill site claim

has been located by:

Rosemont Copper Company 5255 East Williams Circle Suite 1065 Tucson, Arizona 85711

BLM Date Stamp	PHOENIX, /	T 1 200 6107	RECEI BLM AZ STAI
	ARIZ	υ	RE

The general course of this claim is SOUTH TO NORTH, and it is situated in the Rosemont Mining District in Pima County, Arizona. This claim is 660 feet in length and 330 feet in width, comprising approximately 5 acres. This claim is marked by five monuments, one at each corner and one at the location monument of each claim.

The location monument on which this notice is posted is situated within:

Section 31, Township 18 SOUTH, Range 16 EAST, Gila & Salt River Meridian, Pima County, Arizona and this claim encompasses portions of the following quarter section(s): THE SW 1/4 OF SECTION 31, T18S, R16E, Gila & Salt River Meridian, Pima County, Arizona.

The location monument is set inside the SOUTHEAST corner of the claim, approximately 1 foot WEST of the EAST line of the claim and 1 foot NORTH of the SOUTH line of the claim.

The locality of this claim with reference to some natural object or permanent monument and additional information (if any) concerning its locality are as follows:

The SOUTHEAST CORNER of the claim is located 1940 feet North and 2959 feet West from the Southwest Corner of Section 32, T18S, R16E, Gila & Salt River Meridian, Pima County, Arizona.

The undersigned, as agent for and on behalf of the locator, claims the ground as described above and as set forth on the attached claim map. This mill site claim is not intended to encroach on any private fee property or federal land that is not open for location. This mill site claim has been located for the purpose of appropriating nonmineral land (if any) that may lie within the boundaries of the underlying lode claim(s). This mill site claim is not intended as an abandonment of the underlying lode claim(s).

DATED AND POSTED on the ground this 28th day of SEPT . 2019.

By: JOEL MARTCHNER AGENT: Darling Geomatics

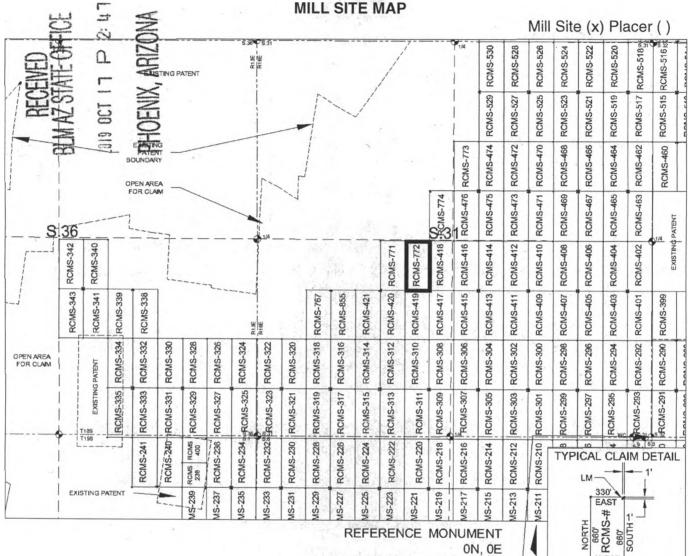
T

0

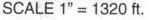
5 Э

\_

0 



0N. 0E SW COR SEC 32, T18S, R16E SHOWN ABOVE CLAIM DETAIL



- The above map depicts the RCMS-772 mill site claim, which is located in Section(s) 31, Township 18 SOUTH, 1. Range 16 EAST Gila & Salt River Meridian, Pima County, Arizona.
- 2. The type of corner and location monuments used are as follows: 2"X2"X5' WOOD POSTS.
- 3. The SOUTHEAST CORNER of the claim is located 1940 feet North and 2959 feet West from the Southwest Corner of Section 32, T18S, R16E, Gila & Salt River Meridian, Pima County, Arizona. The bearings of side lines are NORTH and SOUTH and the bearings of the end lines are EAST and WEST. Distances in feet between claim corners are 330 feet for end lines and 660 for side lines.

TR 0 -----S \_ 0 5

D

WEST

NOT TO SCALE

330



# LOCATION NOTICE FOR MILL SITE CLAIM

NOTICE IS HEREBY GIVEN that the RCMS-773 mill site claim

has been located by:

Rosemont Copper Company 5255 East Williams Circle Suite 1065 Tucson, Arizona 85711

BLM AZ STATE OFFICE Date Stamp
--------------------------------------

D

NO

5

0 4

3

The general course of this claim is <u>SOUTH TO NORTH</u>, and it is situated in the Rosemont Mining District in <u>Pima</u> County, Arizona. This claim is <u>660</u> feet in length and <u>330</u> feet in width, comprising approximately 5 acres. This claim is marked by five monuments, one at each corner and one at the location monument of each claim.

The location monument on which this notice is posted is situated within:

Section <u>31</u>, Township <u>18 SOUTH</u>, Range <u>16 EAST</u>, Gila & Salt River Meridian, Pima County, Arizona and this claim encompasses portions of the following quarter section(s): <u>THE NE 1/4 OF SECTION 31, T18S, R16E</u>, Gila & Salt River Meridian, Pima County, Arizona.

The location monument is set inside the <u>SOUTHEAST</u> corner of the claim, approximately 1 foot <u>WEST</u> of the <u>EAST</u> line of the claim and 1 foot <u>NORTH</u> of the <u>SOUTH</u> line of the claim.

The locality of this claim with reference to some natural object or permanent monument and additional information (if any) concerning its locality are as follows:

The SOUTHEAST CORNER of the claim is located 3260 feet North and 2299 feet West from the Southwest Corner of Section 32, T18S, R16E, Gila & Salt River Meridian, Pima County, Arizona.

DATED AND POSTED on the ground this _	28th day of SEPT	_, 2019.	(
	By: JOEL KARTCHNER AGENT: Darling Geor	natics	

MILL SITE MAP

Mill Site (x) Placer () RCMS-522 RCMS-520 RCMS-530 RCMS-528 RCMS-526 RCMS-524 **RCMS-518** RCMS-516 8 5 TING PATENT ŝ **RCMS-515** RCMS-529 RCMS-525 RCMS-523 **RCMS-519** RCMS-517 RCMS-527 RCMS-521 **RCMS-470 RCMS-468 RCMS-462 RCMS-474 RCMS-472 RCMS-466 RCMS-464 RCMS-460** 001 RCMS-77 618 CO.ScMS-774 RCMS-475 RCMS-473 RCMS-469 **RCMS-463 RCMS-476** RCMS-471 RCMS-467 **RCMS-465** EXISTING PATENT S.36 RCMS-402 **RCMS-418 RCMS-416 RCMS-414 RCMS-412** RCMS-410 **RCMS-408 RCMS-406 RCMS-404** RCMS-342 RCMS-340 RCMS-772 RCMS-771 **RCMS-420 RCMS-419 RCMS-415 RCMS-413 RCMS-343** RCMS-417 **RCMS-411** RCMS-409 RCMS-407 **RCMS-405 RCMS-403 RCMS-401 RCMS-341** RCMS-399 **RCMS-338** RCMS-767 RCMS-855 RCMS-339 RCMS-421 11 **RCMS-312 RCMS-314 RCMS-310 RCMS-300 RCMS-298** RCMS-332 **RCMS-318 RCMS-316 RCMS-308 RCMS-306** RCMS-304 RCMS-302 RCMS-296 RCMS-294 RCMS-292 RCMS-290 **RCMS-334** RCMS-328 RCMS-322 RCMS-330 **RCMS-326** RCMS-324 RCMS-320 OPEN AREA EXISTING PATENT RCMS-325 **RCMS-323** RCMS-315 **RCMS-313** RCMS-307 CMS-293 RCMS-291 **RCMS-335 RCMS-333 RCMS-329** RCMS-319 RCMS-309 RCMS-305 **RCMS-303** RCMS-299 RCMS-295 RCMS-327 RCMS-321 **RCMS-317 RCMS-311 RCMS-301 RCMS-297** RCMS-331 T185 T195 Sp O -RCMS-241 RCMS-240 A00 PCMS-236 RCMS-230 RCMS-228 **RCMS-226** RCMS-224 RCMS-222 RCMS-220 RCMS-218 **RCMS-216** RCMS-214 RCMS-212 RCMS-210 RCMS-234 RCMS-232 TYPICAL CLAIM DETAIL RCMS 238 LM 330 AS-217 AS-213 EXISTING PATENT VIS-239 AS-215 **MS-211** AS-237 **MS-235** AS-233 **AS-229 AS-227 MS-225 MS-223 JS-231 MS-221** AS-219 EAST 660' RCMS-# VORTH REFERENCE MONUMENT **ON. 0E** WEST

SCALE 1" = 1320 ft.

SW COR SEC 32, T18S, R16E

SHOWN ABOVE CLAIM DETAIL

- 1. The above map depicts the <u>RCMS-773</u> mill site claim, which is located in Section(s) <u>31</u>, Township <u>18 SOUTH</u>, Range <u>16 EAST</u> Gila & Salt River Meridian, Pima County, Arizona.
- 2. The type of corner and location monuments used are as follows: <u>2"X2"X5' WOOD POSTS</u>.
- 3. <u>The SOUTHEAST CORNER of the claim is located 3260 feet North and 2299 feet West from the Southwest</u> <u>Corner of Section 32, T18S, R16E, Gila & Salt River Meridian, Pima County, Arizona</u>. The bearings of side lines are <u>NORTH</u> and <u>SOUTH</u> and the bearings of the end lines are <u>EAST</u> and <u>WEST</u>. Distances in feet between claim corners are 330 feet for end lines and 660 for side lines.

MC457942

D

330

NOT TO SCALE







### LOCATION NOTICE FOR MILL SITE CLAIM

NOTICE IS HEREBY GIVEN that the RCMS-774 mill site claim

has been located by:

Rosemont Copper Company 5255 East Williams Circle Suite 1065 Tucson, Arizona 85711

BLM Date Stamp	PHOENIX, AF	2019 OCT 17	RECEIVE BLM AZ STATE
	RIZONA	P 2: 48	OFFICE

0

The general course of this claim is <u>NORTH TO SOUTH</u>, and it is situated in the Rosemont Mining District in <u>Pima</u> County, Arizona. This claim is <u>660</u> feet in length and <u>330</u> feet in width, comprising approximately 5 acres. This claim is marked by five monuments, one at each corner and one at the location monument of each claim.

The location monument on which this notice is posted is situated within:

Section <u>31</u>, Township <u>18 SOUTH</u>, Range <u>16 EAST</u>, Gila & Salt River Meridian, Pima County, Arizona and this claim encompasses portions of the following quarter section(s): <u>THE SW 1/4 OF SECTION 31</u>, <u>THE NW 1/4 OF SECTION 31</u>, <u>THE NW 1/4 OF SECTION 31</u>, <u>THE SE 1/4 OF SECTION 31 & THE NE 1/4 OF SECTION 31</u>, <u>T18S</u>, <u>R16E</u>, Gila & Salt River Meridian, Pima County, Arizona.

The location monument is set inside the <u>NORTHWEST</u> corner of the claim, approximately 1 foot <u>EAST</u> of the <u>WEST</u> line of the claim and 1 foot <u>SOUTH</u> of the <u>NORTH</u> line of the claim.

The locality of this claim with reference to some natural object or permanent monument and additional information (if any) concerning its locality are as follows:

The NORTHWEST CORNER of the claim is located 3260 feet North and 2959 feet West from the Southwest Corner of Section 32, T18S, R16E, Gila & Salt River Meridian, Pima County, Arizona.

The undersigned, as agent for and on behalf of the locator, claims the ground as described above and as set forth on the attached claim map. This mill site claim is not intended to encroach on any private fee property or federal land that is not open for location. This mill site claim has been located for the purpose of appropriating nonmineral land (if any) that may lie within the boundaries of the underlying lode claim(s). This mill site claim is not intended as an abandonment of the underlying lode claim(s).

DATED AND POSTED on the ground this \_\_\_\_\_\_ day of \_\_\_\_\_\_ day of \_\_\_\_\_\_, 2019.

BY: JOEL MARTCHNER AGENT: Darling Geomatics

MILL SITE MAP

Mill Site (x) Placer () 1/4 RCMS-530 RCMS-528 RCMS-526 RCMS-522 RCMS-520 RCMS-524 **RCMS-518 RCMS-516** 8 と思い = EXISTING PATENT ŝ RCMS-529 RCMS-527 RCMS-525 RCMS-523 RCMS-519 RCMS-515 RCMS-521 RCMS-517 0 5 **RCMS-470 RCMS-472 RCMS-468** RCMS-462 **RCMS-474 RCMS-466 RCMS-464 RCMS-773 RCMS-460** 100 0 **RCMS-476 RCMS-473 RCMS-471 RCMS-469 RCMS-463 RCMS-475** RCMS-467 **RCMS-465** 3 RCMS-77 PATENT S.36 EXISTING **RCMS-416** RCMS-412 **RCMS-410 RCMS-408** RCMS-402 **RCMS-414** RCMS-406 **RCMS-404** RCMS-342 **RCMS-340** RCMS-772 **RCMS-418** RCMS-77 RCMS-343 **3CMS-341** RCMS-420 **RCMS-419 RCMS-417 RCMS-415 RCMS-413 RCMS-411** RCMS-409 **RCMS-405** RCMS-403 **RCMS-401** RCMS-407 **RCMS-338** RCMS-339 RCMS-767 RCMS-855 RCMS-421 RCMS-399 300 **RCMS-318 RCMS-334 RCMS-332 RCMS-316 RCMS-314 RCMS-312 RCMS-310 RCMS-308** RCMS-306 **RCMS-304 RCMS-302 RCMS-300** RCMS-298 RCMS-296 RCMS-294 RCMS-292 **RCMS-330** RCMS-290 RCMS-328 RCMS-326 RCMS-324 RCMS-322 RCMS-320 OPEN AREA **EXISTING PATENT** RCMS-315 CMS-293 **RCMS-335** RCMS-333 RCMS-331 **RCMS-329** RCMS-327 RCMS-325 **RCMS-323 RCMS-319** RCMS-317 **RCMS-313** RCMS-311 **RCMS-309** FRCMS-307 **RCMS-305 RCMS-303** RCMS-301 RCMS-299 RCMS-297 RCMS-295 RCMS-291 RCMS-321 T185 550 RCMS-240 RCMS 400 **RCMS-236** RCMS-230 RCMS-222 RCMS-220 **RCMS-218 RCMS-216** RCMS-212 RCMS-210 4 RCMS-234 RCMS-232 RCMS-228 **RCMS-226** RCMS-224 RCMS-214 RCMS-241 TYPICAL CLAIM DETAIL RCMS 238 IM 330 VIS-239 EXISTING PATENT **AS-237** AS-233 AS-231 **AS-229 IS-227 AS-225** AS-223 AS-215 AS-213 **MS-211 AS-235 MS-221** AS-219 IS-217 EAST RCMS-# REFERENCE MONUMENT SOUT 660 0N, 0E

SW COR SEC 32, T18S, R16E SHOWN ABOVE CLAIM DETAIL

SCALE 1" = 1320 ft.

- 1. The above map depicts the <u>RCMS-774</u> mill site claim, which is located in Section(s) <u>31</u>, Township <u>18 SOUTH</u>, Range <u>16 EAST</u> Gila & Salt River Meridian, Pima County, Arizona.
- 2. The type of corner and location monuments used are as follows: <u>2"X2"X5' WOOD POSTS</u>.
- 3. <u>The NORTHWEST CORNER of the claim is located 3260 feet North and 2959 feet West from the Southwest Corner of Section 32, T18S, R16E, Gila & Salt River Meridian, Pima County, Arizona.</u> The bearings of side lines are <u>NORTH</u> and <u>SOUTH</u> and the bearings of the end lines are <u>EAST</u> and <u>WEST</u>. Distances in feet between claim corners are 330 feet for end lines and 660 for side lines.

MC457943

WEST

330

NOT TO SCALE

T







# LOCATION NOTICE FOR MILL SITE CLAIM

NOTICE IS HEREBY GIVEN that the RCMS-807 mill site claim

has been located by:

Rosemont Copper Company 5255 East Williams Circle Suite 1065 Tucson, Arizona 85711

BLM Date Stamp	PHOENIX, ARIZONA	2019 OCT 17 P 2: 48	BLM AZ STATE OFFICE

D

THE

The general course of this claim is <u>NORTH TO SOUTH</u> and it is situated in the Rosemont Mining District in <u>Pima</u> County, Arizona. This claim is <u>660</u> feet in length and <u>330</u> feet in width, comprising approximately 5 acres. This claim is marked by five monuments, one at each corner and one at the location monument of each claim.

The location monument on which this notice is posted is situated within:

Section <u>30</u>, Township <u>18 SOUTH</u>, Range <u>16 EAST</u>, Gila & Salt River Meridian, Pima County, Arizona and this claim encompasses portions of the following quarter section(s): <u>THE SW 1/4 OF SECTION 30 & THE SE 1/4 OF SECTION</u> <u>30, T18S, R16E</u>, Gila & Salt River Meridian, Pima County, Arizona.

The location monument is set inside the <u>NORTHWEST</u> corner of the claim, approximately 1 foot <u>EAST</u> of the <u>WEST</u> line of the claim and 1 foot <u>SOUTH</u> of the <u>NORTH</u> line of the claim.

The locality of this claim with reference to some natural object or permanent monument and additional information (if any) concerning its locality are as follows:

The NORTHWEST CORNER of the claim is located 1965 feet North and 2319 feet East from the Southwest Corner of Section 30, T18S, R16E, Gila & Salt River Meridian, Pima County, Arizona.

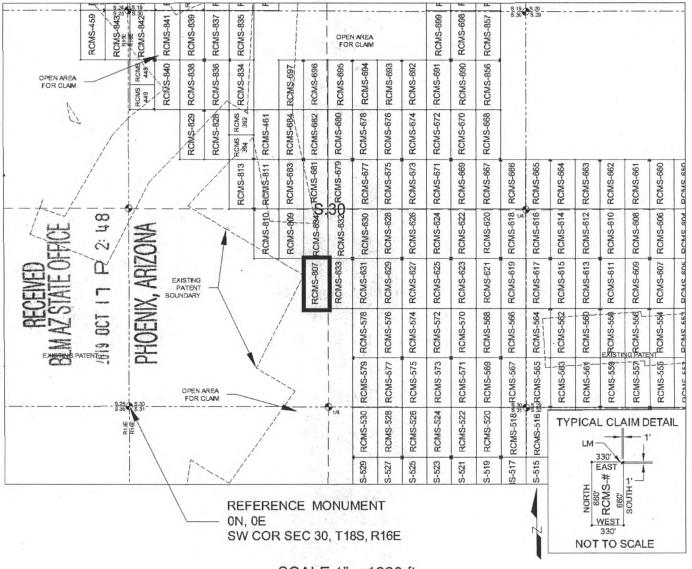
The undersigned, as agent for and on behalf of the locator, claims the ground as described above and as set forth on the attached claim map. This mill site claim is not intended to encroach on any private fee property or federal land that is not open for location. This mill site claim has been located for the purpose of appropriating nonmineral land (if any) that may lie within the boundaries of the underlying lode claim(s). This mill site claim is not intended as an abandonment of the underlying lode claim(s).

DATED AND POSTED on the ground this  $4t^{\pm}$  day of OCT, 2019.

By: JOEL KARTCHWEN AGENT: Darling Geomatics

MILL SITE MAP

Mill Site (x) Placer ()



- SCALE 1" = 1320 ft.
- 1. The above map depicts the <u>RCMS-807</u> mill site claim, which is located in Section(s) <u>30</u>, Township <u>18 SOUTH</u>, Range <u>16 EAST</u>, Gila & Salt River Meridian, Pima County, Arizona.
- 2. The type of corner and location monuments used are as follows: <u>2"X2"X5' WOOD POSTS</u>.
- 3. <u>The NORTHWEST CORNER of the claim is located 1965 feet North and 2319 feet East from the Southwest</u> <u>Corner of Section 30, T18S, R16E, Gila & Salt River Meridian, Pima County, Arizona</u>. The bearings of side lines are <u>NORTH</u> and <u>SOUTH</u> and the bearings of the end lines are <u>EAST</u> and <u>WEST</u>. Distances in feet between claim corners are 330 feet for end lines and 660 for side lines.

MC42J944

D





# LOCATION NOTICE FOR MILL SITE CLAIM

NOTICE IS HEREBY GIVEN that the RCMS-809 mill site claim

has been located by:

Rosemont Copper Company 5255 East Williams Circle Suite 1065 Tucson, Arizona 85711

BLM Date Stamp	PHOENIX, ARIZONA	119 OCT 17 P 2: 48	RECEIVED BLM AZ STATE OFFICE

AMC

5

\_\_\_\_

10

S

The general course of this claim is <u>SOUTH TO NORTH</u> and it is situated in the Rosemont Mining District in <u>Pima</u> County, Arizona. This claim is <u>660</u> feet in length and <u>330</u> feet in width, comprising approximately 5 acres. This claim is marked by five monuments, one at each corner and one at the location monument of each claim.

The location monument on which this notice is posted is situated within:

Section <u>30</u>, Township <u>18 SOUTH</u>, Range <u>16 EAST</u>, Gila & Salt River Meridian, Pima County, Arizona and this claim encompasses portions of the following quarter section(s): <u>THE SW 1/4 OF SECTION 30 & THE NW 1/4 OF SECTION</u> <u>30, T18S, R16E</u>, Gila & Salt River Meridian, Pima County, Arizona.

The location monument is set inside the <u>SOUTHEAST</u> corner of the claim, approximately 1 foot <u>WEST</u> of the <u>EAST</u> line of the claim and 1 foot <u>NORTH</u> of the <u>SOUTH</u> line of the claim.

The locality of this claim with reference to some natural object or permanent monument and additional information (if any) concerning its locality are as follows:

The SOUTHEAST CORNER of the claim is located 1965 feet North and 2319 feet East from the Southwest Corner of Section 30, T18S, R16E, Gila & Salt River Meridian, Pima County, Arizona.

The undersigned, as agent for and on behalf of the locator, claims the ground as described above and as set forth on the attached claim map. This mill site claim is not intended to encroach on any private fee property or federal land that is not open for location. This mill site claim has been located for the purpose of appropriating nonmineral land (if any) that may lie within the boundaries of the underlying lode claim(s). This mill site claim is not intended as an abandonment of the underlying lode claim(s).

DATED AND POSTED on the ground this _	4th day of	OCT	, 2019.
---------------------------------------	------------	-----	---------

By: JOEL IMARTCHMER AGENT: Darling Geomatics

# MILL SITE MAP

# Mill Site (x) Placer ()

AN

0

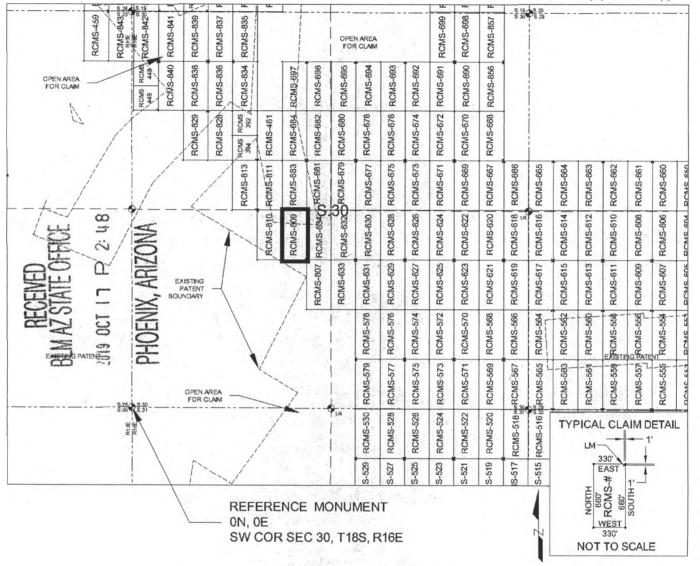
5

S

20

5

S



SCALE 1" = 1320 ft.

- 1. The above map depicts the <u>RCMS-809</u> mill site claim, which is located in Section(s) <u>30</u>, Township <u>18 SOUTH</u>, Range <u>16 EAST</u>, Gila & Salt River Meridian, Pima County, Arizona.
- 2. The type of corner and location monuments used are as follows: <u>2"X2"X5' WOOD POSTS</u>.
- 3. <u>The SOUTHEAST CORNER of the claim is located 1965 feet North and 2319 feet East from the Southwest</u> <u>Corner of Section 30, T18S, R16E, Gila & Salt River Meridian, Pima County, Arizona</u>. The bearings of side lines are <u>NORTH</u> and <u>SOUTH</u> and the bearings of the end lines are <u>EAST</u> and <u>WEST</u>. Distances in feet between claim corners are 330 feet for end lines and 660 for side lines.





# LOCATION NOTICE FOR MILL SITE CLAIM

NOTICE IS HEREBY GIVEN that the RCMS-810 mill site claim

has been located by:

Rosemont Copper Company 5255 East Williams Circle Suite 1065 Tucson, Arizona 85711

		10	0
BLM	J	19 001	
Date	E	130	AR
Stamp	,		SIG
	P	-	
	R	σ	00
	9	N	
	<b>N</b>	84	F

D I

C L

S

0

5

The general course of this claim is <u>NORTH TO SOUTH</u> and it is situated in the Rosemont Mining District in <u>Pima</u> County, Arizona. This claim is <u>660</u> feet in length and <u>330</u> feet in width, comprising approximately 5 acres. This claim is marked by five monuments, one at each corner and one at the location monument of each claim.

The location monument on which this notice is posted is situated within:

Section <u>30</u>, Township <u>18 SOUTH</u>, Range <u>16 EAST</u>, Gila & Salt River Meridian, Pima County, Arizona and this claim encompasses portions of the following quarter section(s): <u>THE SW 1/4 OF SECTION 30, T18S, R16E</u>, Gila & Salt River Meridian, Pima County, Arizona.

The location monument is set inside the <u>NORTHWEST</u> corner of the claim, approximately 1 foot <u>EAST</u> of the <u>WEST</u> line of the claim and 1 foot <u>SOUTH</u> of the <u>NORTH</u> line of the claim.

The locality of this claim with reference to some natural object or permanent monument and additional information (if any) concerning its locality are as follows:

The NORTHWEST CORNER of the claim is located 2625 feet North and 1659 feet East from the Southwest Corner of Section 30, T18S, R16E, Gila & Salt River Meridian, Pima County, Arizona.

day of October DATED AND POSTED on the ground this 2019.

NT: Darling Geomatics





Mill Site (x) Placer ()

D

THE

0

-----

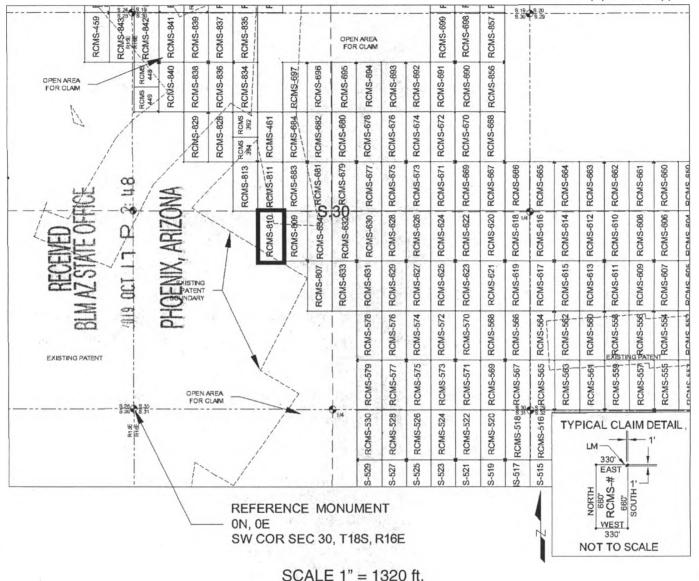
S

1

0

5

5



- 1. The above map depicts the <u>RCMS-810</u> mill site claim, which is located in Section(s) <u>30</u>, Township <u>18 SOUTH</u>, Range <u>16 EAST</u>, Gila & Salt River Meridian, Pima County, Arizona.
- 2. The type of corner and location monuments used are as follows: <u>2"X2"X5' WOOD POSTS</u>.
- 3. <u>The NORTHWEST CORNER of the claim is located 2625 feet North and 1659 feet East from the Southwest</u> <u>Corner of Section 30, T18S, R16E, Gila & Salt River Meridian, Pima County, Arizona</u>. The bearings of side lines are <u>NORTH</u> and <u>SOUTH</u> and the bearings of the end lines are <u>EAST</u> and <u>WEST</u>. Distances in feet between claim corners are 330 feet for end lines and 660 for side lines.





# LOCATION NOTICE FOR MILL SITE CLAIM

NOTICE IS HEREBY GIVEN that the <u>RCMS-811</u> mill site claim

has been located by:

Rosemont Copper Company 5255 East Williams Circle Suite 1065 Tucson, Arizona 85711

			100
BLM	무	2019	B
Date	3 S	0	
Stamp	E	C	NB
	,×		Sig
	A		=z
	武	υ	00
	9	<sup>N</sup>	当
	$\mathbf{x}$	4	P-A

M

04

S

0

5

101

The general course of this claim is <u>SOUTH TO NORTH</u> and it is situated in the Rosemont Mining District in <u>Pima</u> County, Arizona. This claim is <u>660</u> feet in length and <u>330</u> feet in width, comprising approximately 5 acres. This claim is marked by five monuments, one at each corner and one at the location monument of each claim.

The location monument on which this notice is posted is situated within:

Section <u>30</u>, Township <u>18 SOUTH</u>, Range <u>16 EAST</u>, Gila & Salt River Meridian, Pima County, Arizona and this claim encompasses portions of the following quarter section(s): <u>THE SW 1/4 OF SECTION 30 & THE NW 1/4 OF SECTION</u> <u>30, T18S, R16E</u>, Gila & Salt River Meridian, Pima County, Arizona.

The location monument is set inside the <u>SOUTHWEST</u> corner of the claim, approximately 1 foot <u>EAST</u> of the <u>WEST</u> line of the claim and 1 foot <u>NORTH</u> of the <u>SOUTH</u> line of the claim.

The locality of this claim with reference to some natural object or permanent monument and additional information (if any) concerning its locality are as follows:

The SOUTHWEST CORNER of the claim is located 2625 feet North and 1659 feet East from the Southwest Corner of Section 30, T18S, R16E, Gila & Salt River Meridian, Pima County, Arizona.

The undersigned, as agent for and on behalf of the locator, claims the ground as described above and as set forth on the attached claim map. This mill site claim is not intended to encroach on any private fee property or federal land that is not open for location. This mill site claim has been located for the purpose of appropriating nonmineral land (if any) that may lie within the boundaries of the underlying lode claim(s). This mill site claim is not intended as an abandonment of the underlying lode claim(s).

DATED AND POSTED on the ground this

day of OCTOBE, 2019.

AGENT: Darling Geomatics

# MILL SITE MAP

Mill Site (x) Placer ()

Þ

10

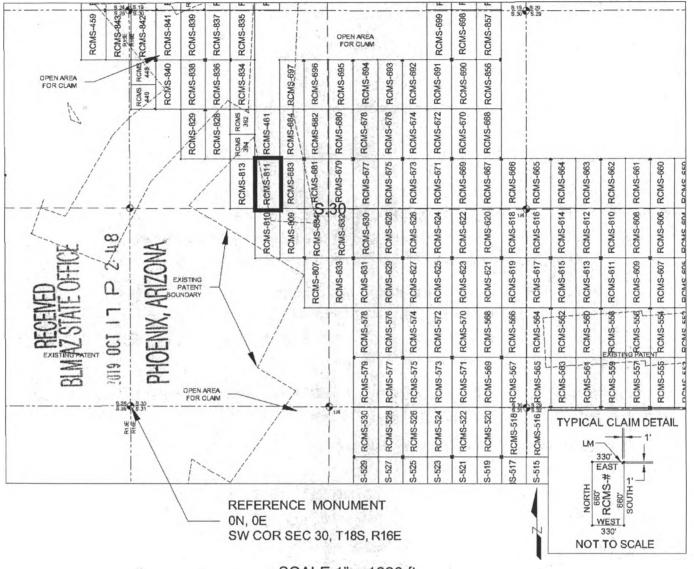
0

5

5

0

5



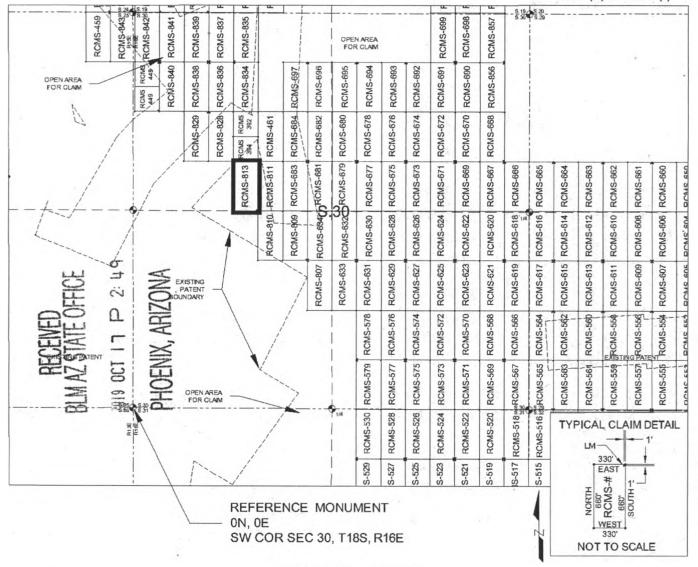
SCALE 1" = 1320 ft.

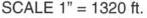
- 1. The above map depicts the <u>RCMS-811</u> mill site claim, which is located in Section(s) <u>30</u>, Township <u>18 SOUTH</u>, Range <u>16 EAST</u>, Gila & Salt River Meridian, Pima County, Arizona.
- 2. The type of corner and location monuments used are as follows: <u>2"X2"X5' WOOD POSTS</u>.
- 3. <u>The SOUTHWEST CORNER of the claim is located 2625 feet North and 1659 feet East from the Southwest</u> <u>Corner of Section 30, T18S, R16E, Gila & Salt River Meridian, Pima County, Arizona</u>. The bearings of side lines are <u>NORTH</u> and <u>SOUTH</u> and the bearings of the end lines are <u>EAST</u> and <u>WEST</u>. Distances in feet between claim corners are 330 feet for end lines and 660 for side lines.



# MILL SITE MAP

Mill Site (x) Placer ()





- 1. The above map depicts the <u>RCMS-813</u> mill site claim, which is located in Section(s) <u>30</u>, Township <u>18 SOUTH</u>, Range <u>16 EAST</u>, Gila & Salt River Meridian, Pima County, Arizona.
- 2. The type of corner and location monuments used are as follows: <u>2"X2"X5' WOOD POSTS</u>.
- 3. <u>The SOUTHEAST CORNER of the claim is located 2625 feet North and 1659 feet East from the Southwest</u> <u>Corner of Section 30, T18S, R16E, Gila & Salt River Meridian, Pima County, Arizona</u>. The bearings of side lines are <u>NORTH</u> and <u>SOUTH</u> and the bearings of the end lines are <u>EAST</u> and <u>WEST</u>. Distances in feet between claim corners are 330 feet for end lines and 660 for side lines.

MCt2Jdf

00

D





### LOCATION NOTICE FOR MILL SITE CLAIM

NOTICE IS HEREBY GIVEN that the RCMS-813 mill site claim

has been located by:

Rosemont Copper Company 5255 East Williams Circle Suite 1065 Tucson, Arizona 85711

BLM Date Stamp	PHOENIX, A	2019 OCT 17	RECEN BLM AZ STATI
	RIZONA	P 2 49	EOFFICE

A

CL

S

The general course of this claim is <u>SOUTH TO NORTH</u> and it is situated in the Rosemont Mining District in <u>Pima</u> County, Arizona. This claim is <u>660</u> feet in length and <u>330</u> feet in width, comprising approximately 5 acres. This claim is marked by five monuments, one at each corner and one at the location monument of each claim.

The location monument on which this notice is posted is situated within:

Section <u>30</u>, Township <u>18 SOUTH</u>, Range <u>16 EAST</u>, Gila & Salt River Meridian, Pima County, Arizona and this claim encompasses portions of the following quarter section(s): <u>THE SW 1/4 OF SECTION 30 & THE NW 1/4 OF SECTION</u> <u>30, T18S, R16E</u>, Gila & Salt River Meridian, Pima County, Arizona.

The location monument is set inside the <u>SOUTHEAST</u> corner of the claim, approximately 1 foot <u>WEST</u> of the <u>EAST</u> line of the claim and 1 foot <u>NORTH</u> of the <u>SOUTH</u> line of the claim.

The locality of this claim with reference to some natural object or permanent monument and additional information (if any) concerning its locality are as follows:

The undersigned, as agent for and on behalf of the locator, claims the ground as described above and as set forth on the attached claim map. This mill site claim is not intended to encroach on any private fee property or federal land that is not open for location. This mill site claim has been located for the purpose of appropriating nonmineral land (if any) that may lie within the boundaries of the underlying lode claim(s). This mill site claim is not intended as an abandonment of the underlying lode claim(s).

DATED AND POSTED on the ground this

day of OCtober 2019. AGENT: Darling Geomatics





# LOCATION NOTICE FOR MILL SITE CLAIM

NOTICE IS HEREBY GIVEN that the RCMS-828 mill site claim

has been located by:

Rosemont Copper Company 5255 East Williams Circle Suite 1065 Tucson, Arizona 85711

	구	181	
BLM	Ō	9	
Date		OCT	NH NH
Stamp 🐁	$\overline{\mathbf{x}}$	-	SIC
	A		22
	P	σ	SE
	6	N	
			52
	N/ S	0	

The general course of this claim is <u>NORTH TO SOUTH</u> and it is situated in the Rosemont Mining District in <u>Pima</u> County, Arizona. This claim is <u>660</u> feet in length and <u>330</u> feet in width, comprising approximately 5 acres. This claim is marked by five monuments, one at each corner and one at the location monument of each claim.

The location monument on which this notice is posted is situated within:

Section <u>30</u>, Township <u>18 SOUTH</u>, Range <u>16 EAST</u>, Gila & Salt River Meridian, Pima County, Arizona and this claim encompasses portions of the following quarter section(s): <u>THE NW 1/4 OF SECTION 30, T18S, R16E</u>, Gila & Salt River Meridian, Pima County, Arizona.

The location monument is set inside the <u>NORTHWEST</u> corner of the claim, approximately 1 foot <u>EAST</u> of the <u>WEST</u> line of the claim and 1 foot <u>SOUTH</u> of the <u>NORTH</u> line of the claim.

The locality of this claim with reference to some natural object or permanent monument and additional information (if any) concerning its locality are as follows:

The NORTHWEST CORNER of the claim is located 3945 feet North and 999 feet East from the Southwest Corner of Section 30, T18S, R16E, Gila & Salt River Meridian, Pima County, Arizona.

The undersigned, as agent for and on behalf of the locator, claims the ground as described above and as set forth on the attached claim map. This mill site claim is not intended to encroach on any private fee property or federal land that is not open for location. This mill site claim has been located for the purpose of appropriating nonmineral land (if any) that may lie within the boundaries of the underlying lode claim(s). This mill site claim is not intended as an abandonment of the underlying lode claim(s).

DATED AND POSTED on the ground this 2nd day of October, 2019. By: <u>Archolocentric</u> AGENT: Darling Geomatics

185 0 -1-S 0 5 0





Mill Site (x) Placer ()

D

N C

5

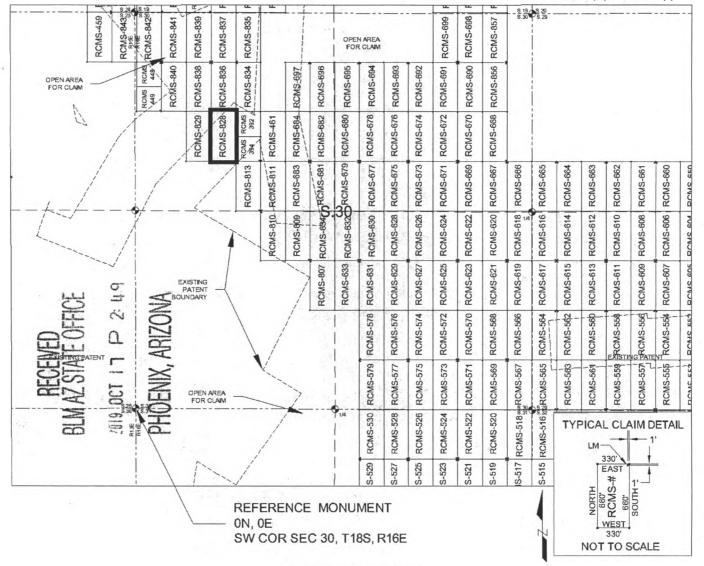
S

0

-5-

0

1



SCALE 1" = 1320 ft.

- 1. The above map depicts the <u>RCMS-828</u> mill site claim, which is located in Section(s) <u>30</u>, Township <u>18 SOUTH</u>, Range <u>16 EAST</u>, Gila & Salt River Meridian, Pima County, Arizona.
- 2. The type of corner and location monuments used are as follows: <u>2"X2"X5' WOOD POSTS</u>.
- 3. <u>The NORTHWEST CORNER of the claim is located 3945 feet North and 999 feet East from the Southwest</u> <u>Corner of Section 30, T18S, R16E, Gila & Salt River Meridian, Pima County, Arizona</u>. The bearings of side lines are <u>NORTH</u> and <u>SOUTH</u> and the bearings of the end lines are <u>EAST</u> and <u>WEST</u>. Distances in feet between claim corners are 330 feet for end lines and 660 for side lines.





# LOCATION NOTICE FOR MILL SITE CLAIM

NOTICE IS HEREBY GIVEN that the RCMS-829 mill site claim

has been located by:

Rosemont Copper Company 5255 East Williams Circle Suite 1065 Tucson, Arizona 85711

BLM	문		8
Date	õ	9 0	5
Stamp	2	5	い出
	×	-	刘王
	ARIZ	υ	E
	0	2	
	S	5	R

The general course of this claim is <u>NORTH TO SOUTH</u> and it is situated in the Rosemont Mining District in <u>Pima</u> County, Arizona. This claim is <u>660</u> feet in length and <u>330</u> feet in width, comprising approximately 5 acres. This claim is marked by five monuments, one at each corner and one at the location monument of each claim.

The location monument on which this notice is posted is situated within:

Section <u>30</u>, Township <u>18 SOUTH</u>, Range <u>16 EAST</u>, Gila & Salt River Meridian, Pima County, Arizona and this claim encompasses portions of the following quarter section(s): <u>THE NW 1/4 OF SECTION 30, T18S, R16E</u>, Gila & Salt River Meridian, Pima County, Arizona.

The location monument is set inside the <u>NORTHEAST</u> corner of the claim, approximately 1 foot <u>WEST</u> of the <u>EAST</u> line of the claim and 1 foot <u>SOUTH</u> of the <u>NORTH</u> line of the claim.

The locality of this claim with reference to some natural object or permanent monument and additional information (if any) concerning its locality are as follows:

The NORTHEAST CORNER of the claim is located 3945 feet North and 999 feet East from the Southwest Corner of Section 30, T18S, R16E, Gila & Salt River Meridian, Pima County, Arizona.

DATED AND POSTED on the ground this	24 day of October	, 2019.
	By: <u>AGENT: Darling</u>	Deerling

# MILL SITE MAP

Mill Site (x) Placer ()

A

0

----

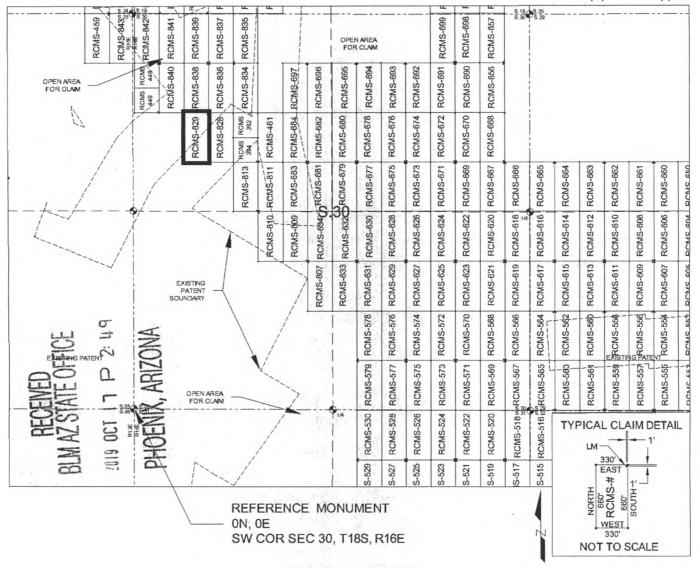
S

1

\_0

S

0



SCALE 1" = 1320 ft.

- 1. The above map depicts the <u>RCMS-829</u> mill site claim, which is located in Section(s) <u>30</u>, Township <u>18 SOUTH</u>, Range <u>16 EAST</u>, Gila & Salt River Meridian, Pima County, Arizona.
- 2. The type of corner and location monuments used are as follows: <u>2"X2"X5' WOOD POSTS</u>.
- 3. <u>The NORTHEAST CORNER of the claim is located 3945 feet North and 999 feet East from the Southwest</u> <u>Corner of Section 30, T18S, R16E, Gila & Salt River Meridian, Pima County, Arizona</u>. The bearings of side lines are <u>NORTH</u> and <u>SOUTH</u> and the bearings of the end lines are <u>EAST</u> and <u>WEST</u>. Distances in feet between claim corners are 330 feet for end lines and 660 for side lines.



# LOCATION NOTICE FOR MILL SITE CLAIM

NOTICE IS HEREBY GIVEN that the RCMS-834 mill site claim

has been located by:

Rosemont Copper Company 5255 East Williams Circle Suite 1065 Tucson, Arizona 85711

BLM Date Stamp	PHOENIX, ARIZONA	2019 OCT 17 P 2: 49	RECEIVED BLM AZ STATE OFFICE

AMC

----

S

0

S

The general course of this claim is <u>NORTH TO SOUTH</u> and it is situated in the Rosemont Mining District in <u>Pima</u> County, Arizona. This claim is <u>660</u> feet in length and <u>330</u> feet in width, comprising approximately 5 acres. This claim is marked by five monuments, one at each corner and one at the location monument of each claim.

The location monument on which this notice is posted is situated within:

Section <u>30</u>, Township <u>18 SOUTH</u>, Range <u>16 EAST</u>, Gila & Salt River Meridian, Pima County, Arizona and this claim encompasses portions of the following quarter section(s): <u>THE NW 1/4 OF SECTION 30, T18S, R16E</u>, Gila & Salt River Meridian, Pima County, Arizona.

The location monument is set inside the <u>NORTHWEST</u> corner of the claim, approximately 1 foot <u>EAST</u> of the <u>WEST</u> line of the claim and 1 foot <u>SOUTH</u> of the <u>NORTH</u> line of the claim.

The locality of this claim with reference to some natural object or permanent monument and additional information (if any) concerning its locality are as follows:

The NORTHWEST CORNER of the claim is located 4605 feet North and 1329 feet East from the Southwest Corner of Section 30, T18S, R16E, Gila & Salt River Meridian, Pima County, Arizona.

DATED AND POSTED on the ground this 2nd day of October 2019. **GENT: Darling Geomatics** 



Mill Site (x) Placer ()

D

TC

0

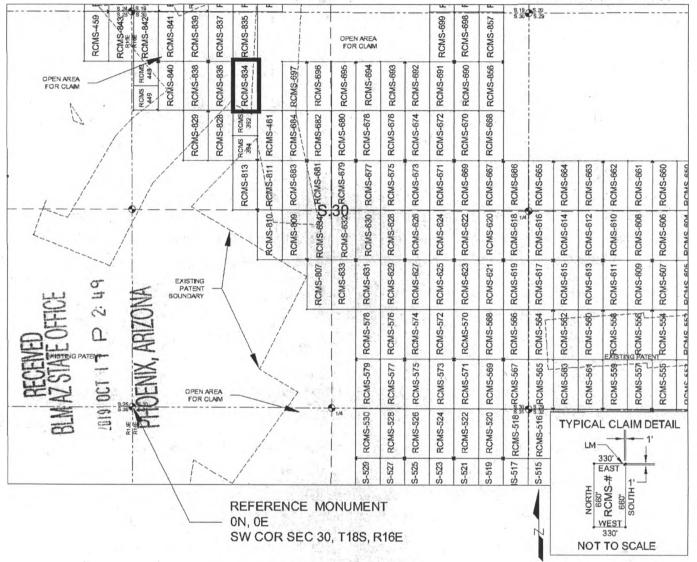
-----

S

1

0

S



- 1. The above map depicts the <u>RCMS-834</u> mill site claim, which is located in Section(s) <u>30</u>, Township <u>18 SOUTH</u>, Range <u>16 EAST</u>, Gila & Salt River Meridian, Pima County, Arizona.
- 2. The type of corner and location monuments used are as follows: <u>2"X2"X5' WOOD POSTS</u>.
- 3. <u>The NORTHWEST CORNER of the claim is located 4605 feet North and 1329 feet East from the Southwest Corner of Section 30, T18S, R16E, Gila & Salt River Meridian, Pima County, Arizona.</u> The bearings of side lines are <u>NORTH</u> and <u>SOUTH</u> and the bearings of the end lines are <u>EAST</u> and <u>WEST</u>. Distances in feet between claim corners are 330 feet for end lines and 660 for side lines.





#### LOCATION NOTICE FOR MILL SITE CLAIM

NOTICE IS HEREBY GIVEN that the RCMS-835 mill site claim

has been located by:

Rosemont Copper Company 5255 East Williams Circle Suite 1065 Tucson, Arizona 85711

BLM Date Stamp	PHOENIX, ARIZONA	2019 OCT 17 P 2: 49	RECEIVED BLM AZ STATE OFFICE	

5-

L)

The general course of this claim is <u>SOUTH TO NORTH</u> and it is situated in the Rosemont Mining District in <u>Pima</u> County, Arizona. This claim is <u>660</u> feet in length and <u>330</u> feet in width, comprising approximately 5 acres. This claim is marked by five monuments, one at each corner and one at the location monument of each claim.

The location monument on which this notice is posted is situated within:

Section <u>30</u>, Township <u>18 SOUTH</u>, Range <u>16 EAST</u>, Gila & Salt River Meridian, Pima County, Arizona and this claim encompasses portions of the following quarter section(s): <u>THE NW 1/4 OF SECTION 30 & THE SW 1/4 OF SECTION</u> <u>19, T18S, R16E</u>, Gila & Salt River Meridian, Pima County, Arizona.

The location monument is set inside the <u>SOUTHWEST</u> corner of the claim, approximately 1 foot <u>EAST</u> of the <u>WEST</u> line of the claim and 1 foot <u>NORTH</u> of the <u>SOUTH</u> line of the claim.

The locality of this claim with reference to some natural object or permanent monument and additional information (if any) concerning its locality are as follows:

The SOUTHWEST CORNER of the claim is located 4605 feet North and 1329 feet East from the Southwest Corner of Section 30, T18S, R16E, Gila & Salt River Meridian, Pima County, Arizona.

The undersigned, as agent for and on behalf of the locator, claims the ground as described above and as set forth on the attached claim map. This mill site claim is not intended to encroach on any private fee property or federal land that is not open for location. This mill site claim has been located for the purpose of appropriating nonmineral land (if any) that may lie within the boundaries of the underlying lode claim(s). This mill site claim is not intended as an abandonment of the underlying lode claim(s).

DATED AND POSTED on the ground this 2<sup>Md</sup> day of October, 2019.

GENT: Darling Geomatics



MILL SITE MAP

Mill Site (x) Placer ()

31

0

----

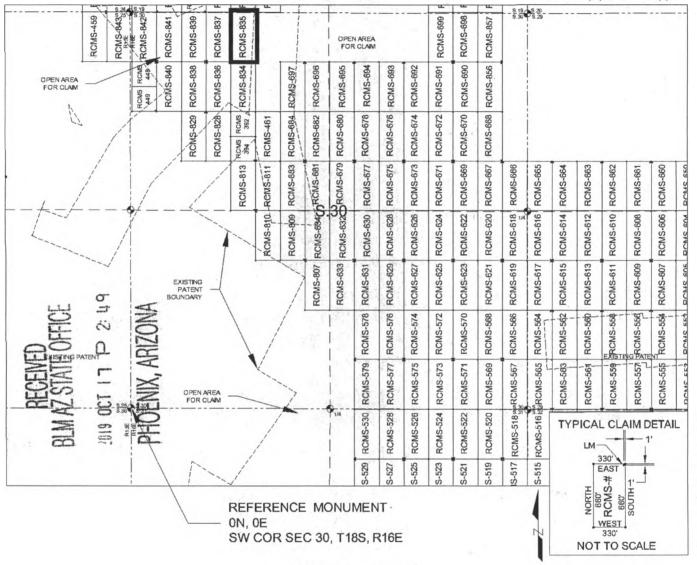
S

\_

0

S

NO



- 1. The above map depicts the <u>RCMS-835</u> mill site claim, which is located in Section(s) <u>30 & 19</u>, Township <u>18 SOUTH</u>, Range <u>16 EAST</u>, Gila & Salt River Meridian, Pima County, Arizona.
- 2. The type of corner and location monuments used are as follows: <u>2"X2"X5' WOOD POSTS</u>.
- 3. <u>The SOUTHWEST CORNER of the claim is located 4605 feet North and 1329 feet East from the Southwest</u> <u>Corner of Section 30, T18S, R16E, Gila & Salt River Meridian, Pima County, Arizona</u>. The bearings of side lines are <u>NORTH</u> and <u>SOUTH</u> and the bearings of the end lines are <u>EAST</u> and <u>WEST</u>. Distances in feet between claim corners are 330 feet for end lines and 660 for side lines.





#### LOCATION NOTICE FOR MILL SITE CLAIM

NOTICE IS HEREBY GIVEN that the <u>RCMS-836</u> mill site claim

has been located by:

Rosemont Copper Company 5255 East Williams Circle Suite 1065 Tucson, Arizona 85711

	0	12	면
BLM Date Stamp	HOENIX, ARIZONA	9 OCT 17 P 2 49	NAZ STATE OFFICE

N C

5

\_

95

w

The general course of this claim is <u>NORTH TO SOUTH</u> and it is situated in the Rosemont Mining District in <u>Pima</u> County, Arizona. This claim is <u>660</u> feet in length and <u>330</u> feet in width, comprising approximately 5 acres. This claim is marked by five monuments, one at each corner and one at the location monument of each claim.

The location monument on which this notice is posted is situated within:

Section <u>30</u>, Township <u>18 SOUTH</u>, Range <u>16 EAST</u>, Gila & Salt River Meridian, Pima County, Arizona and this claim encompasses portions of the following quarter section(s): <u>THE NW 1/4 OF SECTION 30</u>, <u>T18S</u>, <u>R16E</u>, Gila & Salt River Meridian, Pima County, Arizona.

The location monument is set inside the <u>NORTHWEST</u> corner of the claim, approximately 1 foot <u>EAST</u> of the <u>WEST</u> line of the claim and 1 foot <u>SOUTH</u> of the <u>NORTH</u> line of the claim.

The locality of this claim with reference to some natural object or permanent monument and additional information (if any) concerning its locality are as follows:

The NORTHWEST CORNER of the claim is located 4605 feet North and 999 feet East from the Southwest Corner of Section 30, T18S, R16E, Gila & Salt River Meridian, Pima County, Arizona.

DATED AND POSTED on the ground this \_2 day of October NT: Darling Geomatics





Mill Site (x) Placer ()

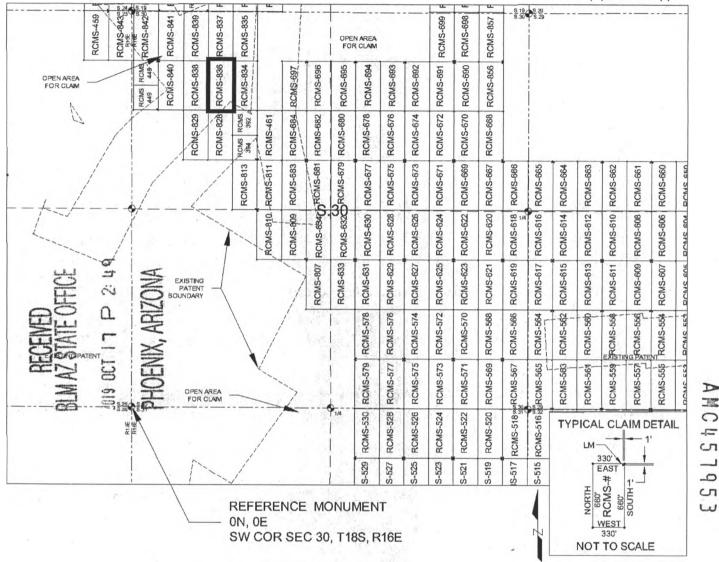
D

- HIC

0

5

\_\_\_\_\_



- 1. The above map depicts the RCMS-836 mill site claim, which is located in Section(s) 30, Township 18 SOUTH, Range 16 EAST, Gila & Salt River Meridian, Pima County, Arizona.
- 2. The type of corner and location monuments used are as follows: 2"X2"X5' WOOD POSTS.
- 3. The NORTHWEST CORNER of the claim is located 4605 feet North and 999 feet East from the Southwest Corner of Section 30, T18S, R16E, Gila & Salt River Meridian, Pima County, Arizona. The bearings of side lines are NORTH and SOUTH and the bearings of the end lines are EAST and WEST. Distances in feet between claim corners are 330 feet for end lines and 660 for side lines.





#### LOCATION NOTICE FOR MILL SITE CLAIM

NOTICE IS HEREBY GIVEN that the RCMS-837 mill site claim

has been located by:

Rosemont Copper Company 5255 East Williams Circle Suite 1065 Tucson, Arizona 85711

BLM Date Stamp	PHOENIX, ARIZONA	1019 OCT 17 P 2: 49	RECEIVED. BLW AZ STATE OFFICE
----------------------	------------------	---------------------	----------------------------------

C

=

Э

0

54

The general course of this claim is <u>SOUTH TO NORTH</u> and it is situated in the Rosemont Mining District in <u>Pima</u> County, Arizona. This claim is <u>660</u> feet in length and <u>330</u> feet in width, comprising approximately 5 acres. This claim is marked by five monuments, one at each corner and one at the location monument of each claim.

The location monument on which this notice is posted is situated within:

Section <u>30</u>, Township <u>18 SOUTH</u>, Range <u>16 EAST</u>, Gila & Salt River Meridian, Pima County, Arizona and this claim encompasses portions of the following quarter section(s): <u>THE NW 1/4 OF SECTION 30 & THE SW 1/4 OF SECTION</u> <u>19, T18S, R16E</u>, Gila & Salt River Meridian, Pima County, Arizona.

The location monument is set inside the <u>SOUTHWEST</u> corner of the claim, approximately 1 foot <u>EAST</u> of the <u>WEST</u> line of the claim and 1 foot <u>NORTH</u> of the <u>SOUTH</u> line of the claim.

The locality of this claim with reference to some natural object or permanent monument and additional information (if any) concerning its locality are as follows:

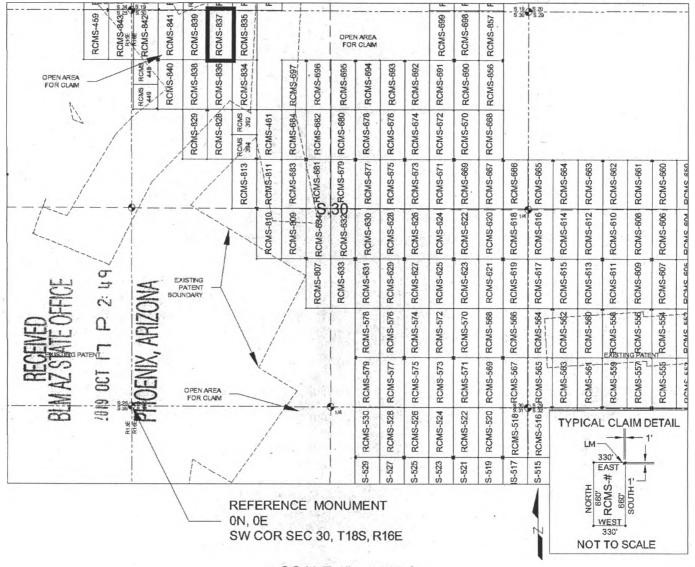
The SOUTHWEST CORNER of the claim is located 4605 feet North and 999 feet East from the Southwest Corner of Section 30, T18S, R16E, Gila & Salt River Meridian, Pima County, Arizona.

2nd day of October DATED AND POSTED on the ground this 2019. GENT: Darling Geomatics





Mill Site (x) Placer ()



SCALE 1" = 1320 ft.

- 1. The above map depicts the <u>RCMS-837</u> mill site claim, which is located in Section(s) <u>30 & 19</u>, Township <u>18 SOUTH</u>, Range <u>16 EAST</u>, Gila & Salt River Meridian, Pima County, Arizona.
- 2. The type of corner and location monuments used are as follows: <u>2"X2"X5' WOOD POSTS</u>.
- 3. <u>The SOUTHWEST CORNER of the claim is located 4605 feet North and 999 feet East from the Southwest</u> <u>Corner of Section 30, T18S, R16E, Gila & Salt River Meridian, Pima County, Arízona</u>. The bearings of side lines are <u>NORTH</u> and <u>SOUTH</u> and the bearings of the end lines are <u>EAST</u> and <u>WEST</u>. Distances in feet between claim corners are 330 feet for end lines and 660 for side lines.

#### LOCATION NOTICE FOR MILL SITE CLAIM

NOTICE IS HEREBY GIVEN that the RCMS-838 mill site claim

has been located by:

Rosemont Copper Company 5255 East Williams Circle Suite 1065 Tucson, Arizona 85711

BLM AZ STATE OFFICE Date Stamp				
	Date	 PHOENIX, ARIZONA	19 OCT IT P 2:	RECEIVED BLM AZ STATE OFFICE

P

N C

F

СЛ

S

The general course of this claim is <u>NORTH TO SOUTH</u> and it is situated in the Rosemont Mining District in <u>Pima</u> County, Arizona. This claim is <u>660</u> feet in length and <u>330</u> feet in width, comprising approximately 5 acres. This claim is marked by five monuments, one at each corner and one at the location monument of each claim.

The location monument on which this notice is posted is situated within:

Section <u>30</u>, Township <u>18 SOUTH</u>, Range <u>16 EAST</u>, Gila & Salt River Meridian, Pima County, Arizona and this claim encompasses portions of the following quarter section(s): <u>THE NW 1/4 OF SECTION 30, T18S, R16E</u>, Gila & Salt River Meridian, Pima County, Arizona.

The location monument is set inside the <u>NORTHEAST</u> corner of the claim, approximately 1 foot <u>WEST</u> of the <u>EAST</u> line of the claim and 1 foot <u>SOUTH</u> of the <u>NORTH</u> line of the claim.

The locality of this claim with reference to some natural object or permanent monument and additional information (if any) concerning its locality are as follows:

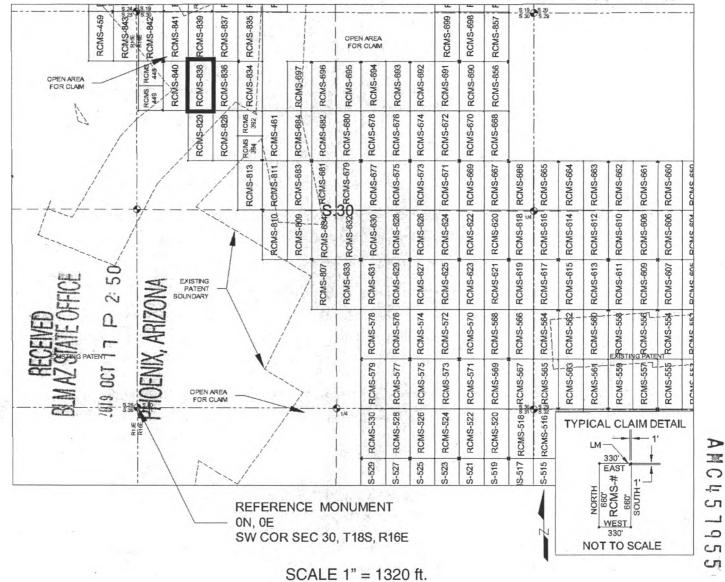
The NORTHEAST CORNER of the claim is located 4605 feet North and 999 feet East from the Southwest Corner of Section 30, T18S, R16E, Gila & Salt River Meridian, Pima County, Arizona.

2nd day of October DATED AND POSTED on the ground this 2019. AGENT: Darling Geomatics



MILL SITE MAP

Mill Site (x) Placer ()



- 1. The above map depicts the <u>RCMS-838</u> mill site claim, which is located in Section(s) <u>30</u>, Township <u>18 SOUTH</u>, Range <u>16 EAST</u>, Gila & Salt River Meridian, Pima County, Arizona.
- 2. The type of corner and location monuments used are as follows: <u>2"X2"X5' WOOD POSTS</u>.
- 3. <u>The NORTHEAST CORNER of the claim is located 4605 feet North and 999 feet East from the Southwest</u> <u>Corner of Section 30, T18S, R16E, Gila & Salt River Meridian, Pima County, Arizona</u>. The bearings of side lines are <u>NORTH</u> and <u>SOUTH</u> and the bearings of the end lines are <u>EAST</u> and <u>WEST</u>. Distances in feet between claim corners are 330 feet for end lines and 660 for side lines.





#### LOCATION NOTICE FOR MILL SITE CLAIM

NOTICE IS HEREBY GIVEN that the RCMS-839 mill site claim

has been located by:

Rosemont Copper Company 5255 East Williams Circle Suite 1065 Tucson, Arizona 85711

BLM	공	2019 OCT	BLW
Date	Ē	100	AR
Stamp	<b>X</b>	-	SAC
	AR	T	FR
		U	39
	N	2	-
	Charles and the second s	50	172

AN

C 4

S

The general course of this claim is <u>SOUTH TO NORTH</u> and it is situated in the Rosemont Mining District in <u>Pima</u> County, Arizona. This claim is <u>660</u> feet in length and <u>330</u> feet in width, comprising approximately 5 acres. This claim is marked by five monuments, one at each corner and one at the location monument of each claim.

The location monument on which this notice is posted is situated within:

Section <u>30</u>, Township <u>18 SOUTH</u>, Range <u>16 EAST</u>, Gila & Salt River Meridian, Pima County, Arizona and this claim encompasses portions of the following quarter section(s): <u>THE NW 1/4 OF SECTION 30 & THE SW 1/4 OF SECTION</u> <u>19, T18S, R16E</u>, Gila & Salt River Meridian, Pima County, Arizona.

The location monument is set inside the <u>SOUTHEAST</u> corner of the claim, approximately 1 foot <u>WEST</u> of the <u>EAST</u> line of the claim and 1 foot <u>NORTH</u> of the <u>SOUTH</u> line of the claim.

The locality of this claim with reference to some natural object or permanent monument and additional information (if any) concerning its locality are as follows:

The undersigned, as agent for and on behalf of the locator, claims the ground as described above and as set forth on the attached claim map. This mill site claim is not intended to encroach on any private fee property or federal land that is not open for location. This mill site claim has been located for the purpose of appropriating nonmineral land (if any) that may lie within the boundaries of the underlying lode claim(s). This mill site claim is not intended as an abandonment of the underlying lode claim(s).

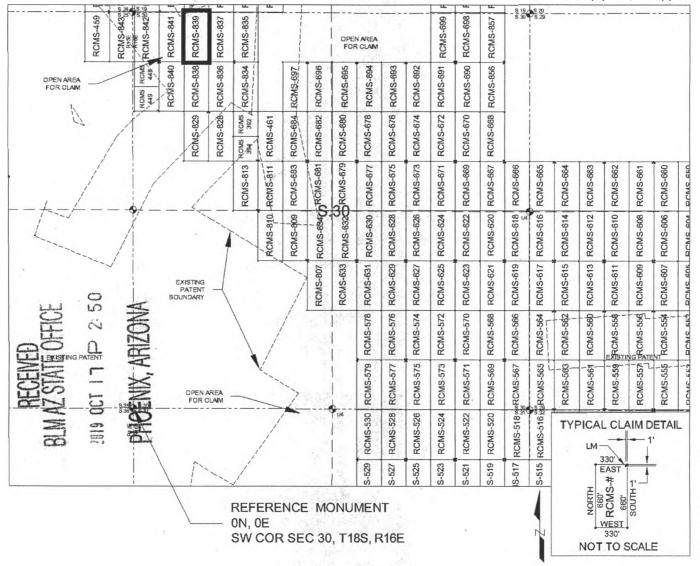
AGENT: Darling Geomatics

DATED AND POSTED on the ground this \_\_\_\_\_ day of October 2019.





Mill Site (x) Placer ()



SCALE 1" = 1320 ft.

- 1. The above map depicts the <u>RCMS-839</u> mill site claim, which is located in Section(s) <u>30 & 19</u>, Township <u>18 SOUTH</u>, Range <u>16 EAST</u>, Gila & Salt River Meridian, Pima County, Arizona.
- 2. The type of corner and location monuments used are as follows: <u>2"X2"X5' WOOD POSTS</u>.
- 3. <u>The SOUTHEAST CORNER of the claim is located 4605 feet North and 999 feet East from the Southwest</u> <u>Corner of Section 30, T18S, R16E, Gila & Salt River Meridian, Pima County, Arizona</u>. The bearings of side lines are <u>NORTH</u> and <u>SOUTH</u> and the bearings of the end lines are <u>EAST</u> and <u>WEST</u>. Distances in feet between claim corners are 330 feet for end lines and 660 for side lines.

0

D



### LOCATION NOTICE FOR MILL SITE CLAIM

NOTICE IS HEREBY GIVEN that the RCMS-840 mill site claim

has been located by:

Rosemont Copper Company 5255 East Williams Circle Suite 1065 Tucson, Arizona 85711

BLM Date Stamp

D

H C

---

S

20

The general course of this claim is <u>NORTH TO SOUTH</u> and it is situated in the Rosemont Mining District in <u>Pima</u> County, Arizona. This claim is <u>660</u> feet in length and <u>330</u> feet in width, comprising approximately 5 acres. This claim is marked by five monuments, one at each corner and one at the location monument of each claim.

The location monument on which this notice is posted is situated within:

Section <u>30</u>, Township <u>18 SOUTH</u>, Range <u>16 EAST</u>, Gila & Salt River Meridian, Pima County, Arizona and this claim encompasses portions of the following quarter section(s): <u>THE NW 1/4 OF SECTION 30</u>, <u>T18S</u>, <u>R16E</u>, Gila & Salt River Meridian, Pima County, Arizona.

The location monument is set inside the <u>NORTHWEST</u> corner of the claim, approximately 1 foot <u>EAST</u> of the <u>WEST</u> line of the claim and 1 foot <u>SOUTH</u> of the <u>NORTH</u> line of the claim.

The locality of this claim with reference to some natural object or permanent monument and additional information (if any) concerning its locality are as follows:

The NORTHWEST CORNER of the claim is located 4605 feet North and 339 feet East from the Southwest Corner of Section 30, T18S, R16E, Gila & Salt River Meridian, Pima County, Arizona.

The undersigned, as agent for and on behalf of the locator, claims the ground as described above and as set forth on the attached claim map. This mill site claim is not intended to encroach on any private fee property or federal land that is not open for location. This mill site claim has been located for the purpose of appropriating nonmineral land (if any) that may lie within the boundaries of the underlying lode claim(s). This mill site claim is not intended as an abandonment of the underlying lode claim(s).

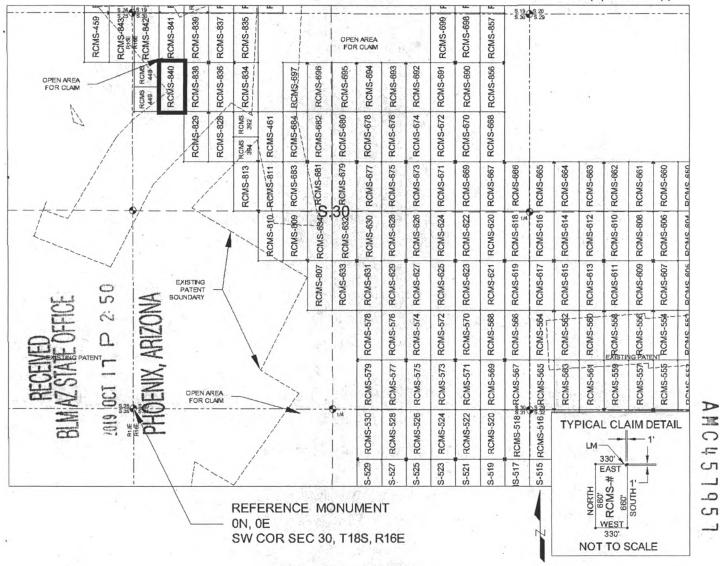
AGENT: Darling Geomatics

2nd day of October DATED AND POSTED on the ground this 2019.



## MILL SITE MAP

Mill Site (x) Placer ()



- 1. The above map depicts the <u>RCMS-840</u> mill site claim, which is located in Section(s) <u>30</u>, Township <u>18 SOUTH</u>, Range <u>16 EAST</u>, Gila & Salt River Meridian, Pima County, Arizona.
- 2. The type of corner and location monuments used are as follows: <u>2"X2"X5' WOOD POSTS</u>.
- 3. <u>The NORTHWEST CORNER of the claim is located 4605 feet North and 339 feet East from the Southwest Corner of Section 30, T18S, R16E, Gila & Salt River Meridian, Pima County, Arizona</u>. The bearings of side lines are <u>NORTH</u> and <u>SOUTH</u> and the bearings of the end lines are <u>EAST</u> and <u>WEST</u>. Distances in feet between claim corners are 330 feet for end lines and 660 for side lines.





A

10

J

0

30

LOCATION NOTICE FOR MILL SITE CLAIM		
NOTICE IS HEREBY GIVEN that the RCMS-841 mill site claim	BLM Date	HOE
has been located by:	Stamp	AECEN Z STAT
Rosemont Copper Company 5255 East Williams Circle Suite 1065 Tucson, Arizona 85711		EOFFICE P 2: 50

The general course of this claim is <u>SOUTH TO NORTH</u> and it is situated in the Rosemont Mining District in <u>Pima</u> County, Arizona. This claim is <u>660</u> feet in length and <u>330</u> feet in width, comprising approximately 5 acres. This claim is marked by five monuments, one at each corner and one at the location monument of each claim.

The location monument on which this notice is posted is situated within:

Section <u>30</u>, Township <u>18 SOUTH</u>, Range <u>16 EAST</u>, Gila & Salt River Meridian, Pima County, Arizona and this claim encompasses portions of the following quarter section(s): <u>THE NW 1/4 OF SECTION 30 & THE SW 1/4 OF SECTION</u> <u>19, T18S, R16E</u>, Gila & Salt River Meridian, Pima County, Arizona.

The location monument is set inside the <u>SOUTHWEST</u> corner of the claim, approximately 1 foot <u>EAST</u> of the <u>WEST</u> line of the claim and 1 foot <u>NORTH</u> of the <u>SOUTH</u> line of the claim.

The locality of this claim with reference to some natural object or permanent monument and additional information (if any) concerning its locality are as follows:

<u>The SOUTHWEST CORNER of the claim is located 4605 feet North and 339 feet East from the Southwest Corner of</u> <u>Section 30, T18S, R16E</u>, Gila & Salt River Meridian, Pima County, Arizona.

DATED AND POSTED on the ground this \_ 2 Hd\_ day of October AGENT: Darling Geomatics

# 0



Mill Site (x) Placer ()

D

TPSC

0

5

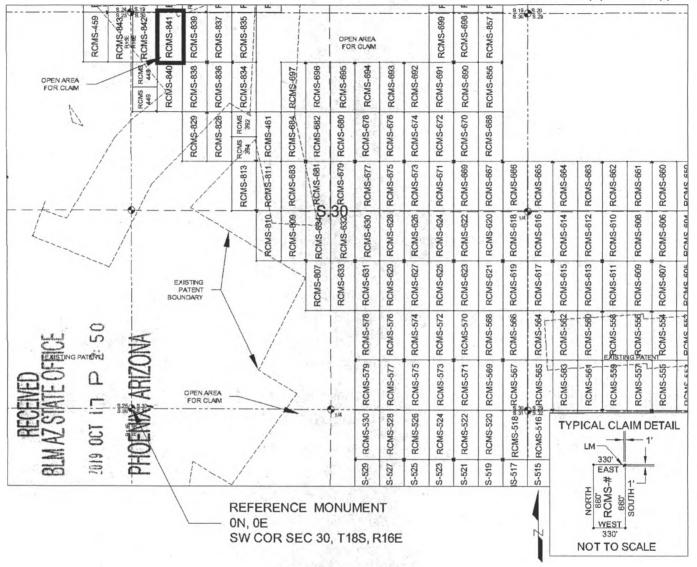
S

1

0

S

8



- 1. The above map depicts the <u>RCMS-841</u> mill site claim, which is located in Section(s) <u>30 & 19</u>, Township <u>18 SOUTH</u>, Range <u>16 EAST</u>, Gila & Salt River Meridian, Pima County, Arizona.
- 2. The type of corner and location monuments used are as follows: <u>2"X2"X5' WOOD POSTS</u>.
- 3. <u>The SOUTHWEST CORNER of the claim is located 4605 feet North and 339 feet East from the Southwest</u> <u>Corner of Section 30, T18S, R16E, Gila & Salt River Meridian, Pima County, Arizona</u>. The bearings of side lines are <u>NORTH</u> and <u>SOUTH</u> and the bearings of the end lines are <u>EAST</u> and <u>WEST</u>. Distances in feet between claim corners are 330 feet for end lines and 660 for side lines.





#### LOCATION NOTICE FOR MILL SITE CLAIM

NOTICE IS HEREBY GIVEN that the <u>RCMS-842</u> mill site claim

has been located by:

Rosemont Copper Company 5255 East Williams Circle Suite 1065 Tucson, Arizona 85711

BLM	Ř	2019	BIW BIW
Date	E	130	RB
Stamp	, N	_	SIG
	AR	T	迅到
	201	N	H H
	A	50	R

DE

0

5

0

S

0\_

The general course of this claim is <u>SOUTH TO NORTH</u> and it is situated in the Rosemont Mining District in <u>Pima</u> County, Arizona. This claim is <u>660</u> feet in length and <u>330</u> feet in width, comprising approximately 5 acres. This claim is marked by five monuments, one at each corner and one at the location monument of each claim.

The location monument on which this notice is posted is situated within:

Section <u>30</u>, Township <u>18 SOUTH</u>, Range <u>16 EAST</u>, Gila & Salt River Meridian, Pima County, Arizona and this claim encompasses portions of the following quarter section(s): <u>THE NW 1/4 OF SECTION 30 & THE SW 1/4 OF SECTION</u> <u>19, T18S, R16E</u>, Gila & Salt River Meridian, Pima County, Arizona.

The location monument is set inside the <u>SOUTHEAST</u> corner of the claim, approximately 1 foot <u>WEST</u> of the <u>EAST</u> line of the claim and 1 foot <u>NORTH</u> of the <u>SOUTH</u> line of the claim.

The locality of this claim with reference to some natural object or permanent monument and additional information (if any) concerning its locality are as follows:

The SOUTHEAST CORNER of the claim is located 4605 feet North and 339 feet East from the Southwest Corner of Section 30, T18S, R16E, Gila & Salt River Meridian, Pima County, Arizona.

The undersigned, as agent for and on behalf of the locator, claims the ground as described above and as set forth on the attached claim map. This mill site claim is not intended to encroach on any private fee property or federal land that is not open for location. This mill site claim has been located for the purpose of appropriating nonmineral land (if any) that may lie within the boundaries of the underlying lode claim(s). This mill site claim is not intended as an abandonment of the underlying lode claim(s).

AGENT: Darling Geomatics

DATED AND POSTED on the ground this \_ 2Nd day of October 2019.





Mill Site (x) Placer ()

D

M

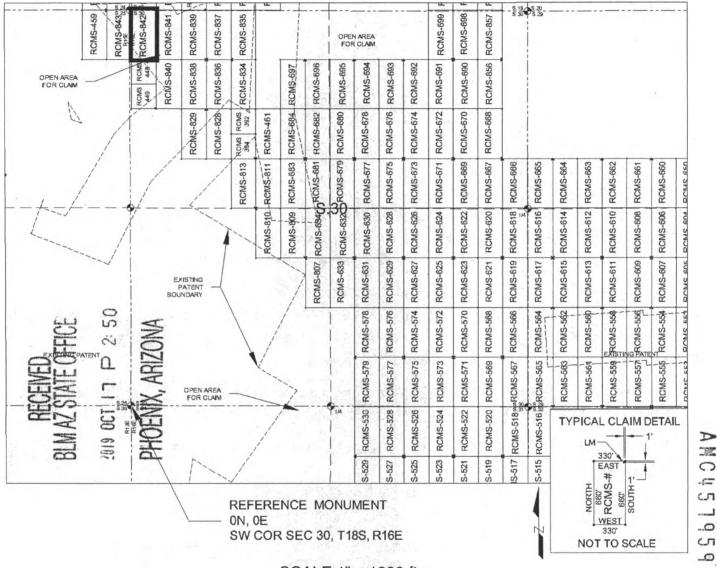
0

-5-

-----

\_0

0



- The above map depicts the RCMS-842 mill site claim, which is located in Section(s) 30 & 19, Township 1. 18 SOUTH, Range 16 EAST, Gila & Salt River Meridian, Pima County, Arizona.
- The type of corner and location monuments used are as follows: 2"X2"X5' WOOD POSTS. 2.
- 3. The SOUTHEAST CORNER of the claim is located 4605 feet North and 339 feet East from the Southwest Corner of Section 30, T18S, R16E, Gila & Salt River Meridian, Pima County, Arizona. The bearings of side lines are NORTH and SOUTH and the bearings of the end lines are EAST and WEST. Distances in feet between claim corners are 330 feet for end lines and 660 for side lines.





#### LOCATION NOTICE FOR MILL SITE CLAIM

NOTICE IS HEREBY GIVEN that the RCMS-843 mill site claim

has been located by:

Rosemont Copper Company 5255 East Williams Circle Suite 1065 Tucson, Arizona 85711

BLM Date Stamp BLM AZ STATE OFFICE Stamp
------------------------------------------------------

D

N C

----

5

0

00

The general course of this claim is <u>NORTH TO SOUTH</u> and it is situated in the Rosemont Mining District in <u>Pima</u> County, Arizona. This claim is <u>660</u> feet in length and <u>330</u> feet in width, comprising approximately 5 acres. This claim is marked by five monuments, one at each corner and one at the location monument of each claim.

The location monument on which this notice is posted is situated within:

Section <u>30</u>, Township <u>18 SOUTH</u>, Range <u>16 EAST</u>, Gila & Salt River Meridian, Pima County, Arizona and this claim encompasses portions of the following quarter section(s): <u>THE SE 1/4 OF SECTION 24 & THE NE 1/4 OF SECTION</u> <u>25, T18S, R15E, THE NW 1/4 OF SECTION 30 & THE SW 1/4 OF SECTION 19, T18S, R16E</u>, Gila & Salt River Meridian, Pima County, Arizona.

The location monument is set inside the <u>NORTHEAST</u> corner of the claim, approximately 1 foot <u>WEST</u> of the <u>EAST</u> line of the claim and 1 foot <u>SOUTH</u> of the <u>NORTH</u> line of the claim.

The locality of this claim with reference to some natural object or permanent monument and additional information (if any) concerning its locality are as follows:

The NORTHEAST CORNER of the claim is located 5265 feet North and 9 feet East from the Southwest Corner of Section 30, T18S, R16E, Gila & Salt River Meridian, Pima County, Arizona.

The undersigned, as agent for and on behalf of the locator, claims the ground as described above and as set forth on the attached claim map. This mill site claim is not intended to encroach on any private fee property or federal land that is not open for location. This mill site claim has been located for the purpose of appropriating nonmineral land (if any) that may lie within the boundaries of the underlying lode claim(s). This mill site claim is not intended as an abandonment of the underlying lode claim(s).

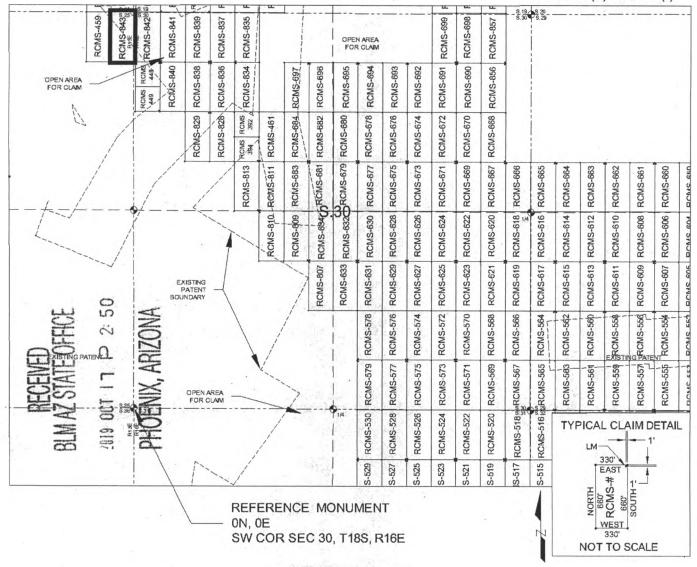
DATED AND POSTED on the ground this 151 day of October, 2019.

**GENT:** Darling Geomatics



MILL SITE MAP

Mill Site (x) Placer ()



SCALE 1" = 1320 ft.

- The above map depicts the <u>RCMS-843</u> mill site claim, which is located in Section(s) <u>30 & 19</u>, Township <u>18 SOUTH</u>, Range <u>16 EAST</u>, and Section(s) <u>24 & 25</u>, Township <u>18 SOUTH</u>, Range <u>15 EAST</u>, Gila & Salt River Meridian, Pima County, Arizona.
- 2. The type of corner and location monuments used are as follows: <u>2"X2"X5' WOOD POSTS</u>.
- 3. <u>The NORTHEAST CORNER of the claim is located 5265 feet North and 9 feet East from the Southwest</u> <u>Corner of Section 30, T18S, R16E, Gila & Salt River Meridian, Pima County, Arizona</u>. The bearings of side lines are <u>NORTH</u> and <u>SOUTH</u> and the bearings of the end lines are <u>EAST</u> and <u>WEST</u>. Distances in feet between claim corners are 330 feet for end lines and 660 for side lines.

MC457960

D





#### LOCATION NOTICE FOR MILL SITE CLAIM

NOTICE IS HEREBY GIVEN that the RCMS-844 mill site claim

has been located by:

Rosemont Copper Company 5255 East Williams Circle Suite 1065 Tucson, Arizona 85711

BLM Date Stamp	PHOENIX, ARIZONA	2019 OCT 17 P 2:50	RECEIVED BLM AZ STATE OFFICE
----------------------	------------------	--------------------	---------------------------------

C 4

S

0

0-

The general course of this claim is <u>NORTH TO SOUTH</u> and it is situated in the Rosemont Mining District in <u>Pima</u> County, Arizona. This claim is <u>660</u> feet in length and <u>330</u> feet in width, comprising approximately 5 acres. This claim is marked by five monuments, one at each corner and one at the location monument of each claim.

The location monument on which this notice is posted is situated within:

Section <u>19</u>, Township <u>18 SOUTH</u>, Range <u>16 EAST</u>, Gila & Salt River Meridian, Pima County, Arizona and this claim encompasses portions of the following quarter section(s): <u>THE SW 1/4 OF SECTION 19</u>, <u>T18S</u>, <u>R16E</u>, Gila & Salt River Meridian, Pima County, Arizona.

The location monument is set inside the <u>NORTHWEST</u> corner of the claim, approximately 1 foot <u>EAST</u> of the <u>WEST</u> line of the claim and 1 foot <u>SOUTH</u> of the <u>NORTH</u> line of the claim.

The locality of this claim with reference to some natural object or permanent monument and additional information (if any) concerning its locality are as follows:

The NORTHWEST CORNER of the claim is located 674 feet North and 3632 feet West from the Southwest Corner of Section 20, T18S, R16E, Gila & Salt River Meridian, Pima County, Arizona.

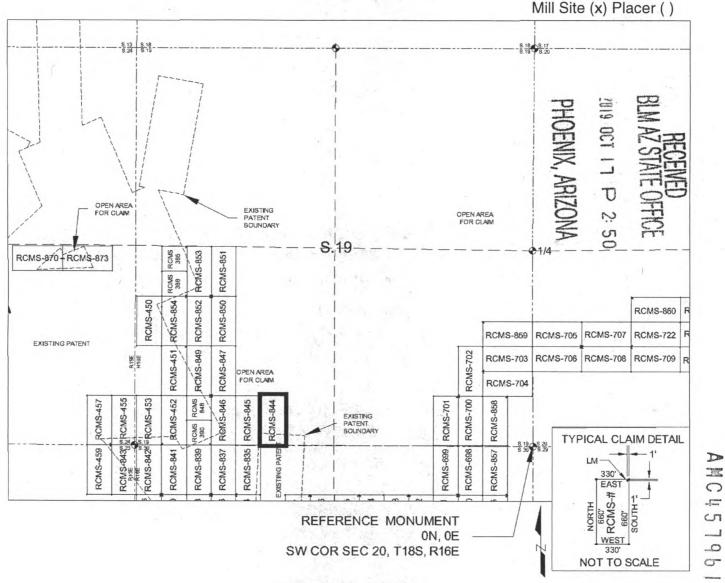
The undersigned, as agent for and on behalf of the locator, claims the ground as described above and as set forth on the attached claim map. This mill site claim is not intended to encroach on any private fee property or federal land that is not open for location. This mill site claim has been located for the purpose of appropriating nonmineral land (if any) that may lie within the boundaries of the underlying lode claim(s). This mill site claim is not intended as an abandonment of the underlying lode claim(s).

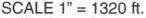
AGENT: Darling Geomatics

L day of OCtober, 2019. DATED AND POSTED on the ground this

•

MILL SITE MAP





- 1. The above map depicts the <u>RCMS-844</u> mill site claim, which is located in Section(s) <u>19</u>, Township <u>18 SOUTH</u>, Range <u>16 EAST</u>, Gila & Salt River Meridian, Pima County, Arizona.
- 2. The type of corner and location monuments used are as follows: <u>2"X2"X5' WOOD POSTS</u>.
- 3. <u>The NORTHWEST CORNER of the claim is located 674 feet North and 3632 feet West from the Southwest</u> <u>Corner of Section 20, T18S, R16E, Gila & Salt River Meridian, Pima County, Arizona</u>. The bearings of side lines are <u>NORTH</u> and <u>SOUTH</u> and the bearings of the end lines are <u>EAST</u> and <u>WEST</u>. Distances in feet between claim corners are 330 feet for end lines and 660 for side lines.





#### LOCATION NOTICE FOR MILL SITE CLAIM

NOTICE IS HEREBY GIVEN that the RCMS-845 mill site claim

has been located by:

Rosemont Copper Company 5255 East Williams Circle Suite 1065 Tucson, Arizona 85711

BLM Date	PHOEN	2019 001	BLMAZ
Stamp	IIX, ARIZON	ITP2	STATE OFFI
	NA	50	8

The general course of this claim is <u>NORTH TO SOUTH</u> and it is situated in the Rosemont Mining District in <u>Pima</u> County, Arizona. This claim is <u>660</u> feet in length and <u>330</u> feet in width, comprising approximately 5 acres. This claim is marked by five monuments, one at each corner and one at the location monument of each claim.

The location monument on which this notice is posted is situated within:

Section <u>19</u>, Township <u>18 SOUTH</u>, Range <u>16 EAST</u>, Gila & Salt River Meridian, Pima County, Arizona and this claim encompasses portions of the following quarter section(s): <u>THE SW 1/4 OF SECTION 19</u>, <u>T18S</u>, <u>R16E</u>, Gila & Salt River Meridian, Pima County, Arizona.

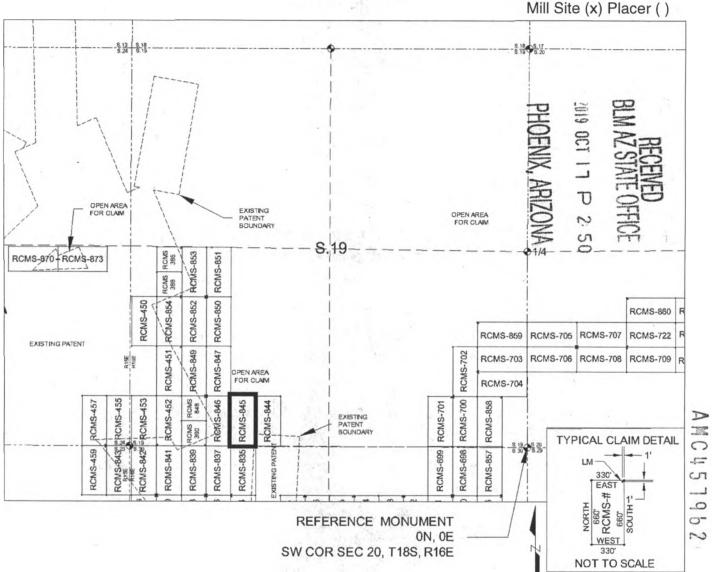
The location monument is set inside the <u>NORTHEAST</u> corner of the claim, approximately 1 foot <u>WEST</u> of the <u>EAST</u> line of the claim and 1 foot <u>SOUTH</u> of the <u>NORTH</u> line of the claim.

The locality of this claim with reference to some natural object or permanent monument and additional information (if any) concerning its locality are as follows:

The NORTHEAST CORNER of the claim is located 674 feet North and 3632 feet West from the Southwest Corner of Section 20, T18S, R16E, Gila & Salt River Meridian, Pima County, Arizona.

DATED AND POSTED on the ground this _	2	_ day of _	October	, 2019.	
		By:	AGENT: Darling G	Trunite	_

MILL SITE MAP



- 1. The above map depicts the <u>RCMS-845</u> mill site claim, which is located in Section(s) <u>19</u>, Township <u>18 SOUTH</u>, Range <u>16 EAST</u>, Gila & Salt River Meridian, Pima County, Arizona.
- 2. The type of corner and location monuments used are as follows: <u>2"X2"X5' WOOD POSTS</u>.
- 3. <u>The NORTHEAST CORNER of the claim is located 674 feet North and 3632 feet West from the Southwest</u> <u>Corner of Section 20, T18S, R16E, Gila & Salt River Meridian, Pima County, Arizona</u>. The bearings of side lines are <u>NORTH</u> and <u>SOUTH</u> and the bearings of the end lines are <u>EAST</u> and <u>WEST</u>. Distances in feet between claim corners are 330 feet for end lines and 660 for side lines.





#### LOCATION NOTICE FOR MILL SITE CLAIM

NOTICE IS HEREBY GIVEN that the RCMS-846 mill site claim

has been located by:

Rosemont Copper Company 5255 East Williams Circle Suite 1065 Tucson, Arizona 85711

문	6107	BLA
R	8	RT
N		SB
( P	_	AE
RIZ	σ	E E
0	3	世
5	n	m
	PHOENIX, ARIZON/	HOENIX, ARIZON

N

010

СЛ

0

5

The general course of this claim is <u>NORTH TO SOUTH</u> and it is situated in the Rosemont Mining District in <u>Pima</u> County, Arizona. This claim is <u>660</u> feet in length and <u>330</u> feet in width, comprising approximately 5 acres. This claim is marked by five monuments, one at each corner and one at the location monument of each claim.

The location monument on which this notice is posted is situated within:

Section <u>19</u>, Township <u>18 SOUTH</u>, Range <u>16 EAST</u>, Gila & Salt River Meridian, Pima County, Arizona and this claim, encompasses portions of the following quarter section(s): <u>THE SW 1/4 OF SECTION 19, T18S, R16E</u>, Gila & Salt River Meridian, Pima County, Arizona.

The location monument is set inside the <u>NORTHWEST</u> corner of the claim, approximately 1 foot <u>EAST</u> of the <u>WEST</u> line of the claim and 1 foot <u>SOUTH</u> of the <u>NORTH</u> line of the claim.

The locality of this claim with reference to some natural object or permanent monument and additional information (if any) concerning its locality are as follows:

The NORTHWEST CORNER of the claim is located 674 feet North and 4292 feet West from the Southwest Corner of Section 20, T18S, R16E, Gila & Salt River Meridian, Pima County, Arizona.

The undersigned, as agent for and on behalf of the locator, claims the ground as described above and as set forth on the attached claim map. This mill site claim is not intended to encroach on any private fee property or federal land that is not open for location. This mill site claim has been located for the purpose of appropriating nonmineral land (if any) that may lie within the boundaries of the underlying lode claim(s). This mill site claim is not intended as an abandonment of the underlying lode claim(s).

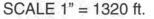
DATED AND POSTED on the ground this

2 day of OCtober, 2019.

AGENT: Darling Geomatics



Mill Site (x) Placer () 8.13 7019 OCT 17 PHOENIX, ARIZOI D OPEN AREA EXISTING OPEN AREA 3 PATENT ch ß RCMS-870 - RCMS-873 RCMS RCMS-853 RCMS-851 RCMS 388 RCMS-854 RCMS-852 RCMS-450 RCMS-850 **RCMS-860** R RCMS-859 RCMS-707 **RCMS-705 RCMS-722** EXISTING PATENT **RCMS-849** RCMS-451 RCMS-847 RCMS-702 RCMS-703 **RCMS-706 RCMS-708 RCMS-709** A LEE OPEN AREA FOR CLAIM RCMS-704 RCMS 848 RCMS-452 **RCMS-455** RCMS-453 Revis-846 RCMS-700 P RCMS-457 **RCMS-845 RCMS-858** RCMS-844 RCMS-701 EXISTING PATENT BOUNDARY MAC RCMS 390 0 TYPICAL CLAIM DETAIL S 19 S 20 S 30 S 29 ---RCMS-699 RCMS-698 **RCMS-459** RCMS-839 **RCMS-835** RCMS-843 **RCMS-842 RCMS-841** RCMS-857 RCMS-837 PATE LM S EXISTING 330 \_\_\_\_\_ EAST 660' RCMS-# -0 NORTH 5 660' REFERENCE MONUMENT L.J 0N, 0E WEST SW COR SEC 20, T18S, R16E 330 NOT TO SCALE



- 1. The above map depicts the <u>RCMS-846</u> mill site claim, which is located in Section(s) <u>19</u>, Township <u>18 SOUTH</u>, Range <u>16 EAST</u>, Gila & Salt River Meridian, Pima County, Arizona.
- 2. The type of corner and location monuments used are as follows: <u>2"X2"X5' WOOD POSTS</u>.
- 3. <u>The NORTHWEST CORNER of the claim is located 674 feet North and 4292 feet West from the Southwest</u> <u>Corner of Section 20, T18S, R16E, Gila & Salt River Meridian, Pima County, Arizona</u>. The bearings of side lines are <u>NORTH</u> and <u>SOUTH</u> and the bearings of the end lines are <u>EAST</u> and <u>WEST</u>. Distances in feet between claim corners are 330 feet for end lines and 660 for side lines.



## LOCATION NOTICE FOR MILL SITE CLAIM

NOTICE IS HEREBY GIVEN that the <u>RCMS-847</u> mill site claim

has been located by:

Rosemont Copper Company 5255 East Williams Circle Suite 1065 Tucson, Arizona 85711

BLM Date Stamp	PHOENIX, ARIZONA	2019 OCT 17 P 2: 5	RECEIVED BLM AZ STATE OFFICE
	11.4		

The general course of this claim is <u>SOUTH TO NORTH</u> and it is situated in the Rosemont Mining District in <u>Pima</u> County, Arizona. This claim is <u>660</u> feet in length and <u>330</u> feet in width, comprising approximately 5 acres. This claim is marked by five monuments, one at each corner and one at the location monument of each claim.

The location monument on which this notice is posted is situated within:

Section <u>19</u>, Township <u>18 SOUTH</u>, Range <u>16 EAST</u>, Gila & Salt River Meridian, Pima County, Arizona and this claim encompasses portions of the following quarter section(s): <u>THE SW 1/4 OF SECTION 19</u>, <u>T18S</u>, <u>R16E</u>, Gila & Salt River Meridian, Pima County, Arizona.

The location monument is set inside the <u>SOUTHWEST</u> corner of the claim, approximately 1 foot <u>EAST</u> of the <u>WEST</u> line of the claim and 1 foot <u>NORTH</u> of the <u>SOUTH</u> line of the claim.

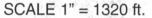
The locality of this claim with reference to some natural object or permanent monument and additional information (if any) concerning its locality are as follows:

The SOUTHWEST CORNER of the claim is located 674 feet North and 4292 feet West from the Southwest Corner of Section 20, T18S, R16E, Gila & Salt River Meridian, Pima County, Arizona.

DATED AND POSTED on the ground this _	2	_ day of _	October	_, 2019.	
	- 5.	Ву:	AGENT: Darling Geon	Truill	

MILL SITE MAP

Mill Site (x) Placer () 610 υ OPEN AREA EXISTING OPEN AREA N PATENT S S.19 RCMS 386 RCMS-853 RCMS-870 - RCMS-873 RCMS-851 RCMS 388 RCMS-854 **RCMS-852** RCMS-450 RCMS-850 RCMS-860 RCMS-859 RCMS-705 **RCMS-707** RCMS-722 EXISTING PATENT RCMS-451 **RCMS-849** RCMS-847 RCMS-702 **RCMS-703** RCMS-706 RCMS-708 RCMS-709 PEN AREA RCMS-704 RCNS 848 RCMS-452 RCMS-455 RCMS-453 RCMS-845 RCMS-700 RCMS-457 Revis-846 **RCMS-858** RCMS-844 RCMS-701 D EXISTING PATENT BOUNDARY JK 390 0 TYPICAL CLAIM DETAIL S 19 S 20 S 30 S 29 5 **RCMS-459** RCMS-839 **RCMS-835** RCMS-699 RCMS-698 RCMS-843" CMS-842 RCMS-841 RCMS-837 RCMS-857 LM S DNITSIXE 330 \_ EAS RCMS-# 0 NORTH 0 REFERENCE MONUMENT 10 0N, 0E WEST SW COR SEC 20, T18S, R16E 330 NOT TO SCALE



- 1. The above map depicts the <u>RCMS-847</u> mill site claim, which is located in Section(s) <u>19</u>, Township <u>18 SOUTH</u>, Range <u>16 EAST</u>, Gila & Salt River Meridian, Pima County, Arizona.
- 2. The type of corner and location monuments used are as follows: <u>2"X2"X5' WOOD POSTS</u>.
- 3. <u>The SOUTHWEST CORNER of the claim is located 674 feet North and 4292 feet West from the Southwest</u> <u>Corner of Section 20, T18S, R16E, Gila & Salt River Meridian, Pima County, Arizona</u>. The bearings of side lines are <u>NORTH</u> and <u>SOUTH</u> and the bearings of the end lines are <u>EAST</u> and <u>WEST</u>. Distances in feet between claim corners are 330 feet for end lines and 660 for side lines.





AM

CH

CJ

\_

		(min)	00
NOTICE IS HEREBY GIVEN that the <u>RCMS-848</u> mill site claim Dat	0	2019 OC	N A P
	amp XX		L'SIA
Rosemont Copper Company 5255 East Williams Circle Suite 1065 Tucson, Arizona 85711	ARIZONA	P 2:51	VED TE OFFICE

The general course of this claim is <u>NORTH TO SOUTH</u> and it is situated in the Rosemont Mining District in <u>Pima</u> County, Arizona. This claim is <u>330</u> feet in length and <u>330</u> feet in width, comprising approximately 2.5 acres. This claim is marked by five monuments, one at each corner and one at the location monument of each claim.

The location monument on which this notice is posted is situated within:

Section <u>19</u>, Township <u>18 SOUTH</u>, Range <u>16 EAST</u>, Gila & Salt River Meridian, Pima County, Arizona and this claim encompasses portions of the following quarter section(s): <u>THE SW 1/4 OF SECTION 19, T18S, R16E</u>, Gila & Salt River Meridian, Pima County, Arizona.

The location monument is set inside the <u>NORTHEAST</u> corner of the claim, approximately 1 foot <u>WEST</u> of the <u>EAST</u> line of the claim and 1 foot <u>SOUTH</u> of the <u>NORTH</u> line of the claim.

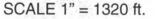
The locality of this claim with reference to some natural object or permanent monument and additional information (if any) concerning its locality are as follows:

The NORTHEAST CORNER of the claim is located 674 feet North and 4292 feet West from the Southwest Corner of Section 20, T18S, R16E, Gila & Salt River Meridian, Pima County, Arizona.

2 day of October . 2019. DATED AND POSTED on the ground this VT: Darling Geomatics

MILL SITE MAP

Mill Site (x) Placer () 610 U OPEN AREA EXISTING N OPEN AREA PATENT FOR CLAIN BOUNDARY S S RCMS-870 - RCMS-873 RCMS 386 RCMS-853 RCMS-851 RCMS 388 RCMS-450 RCMS-854 RCMS-852 **RCMS-850** RCMS-860 RCMS-859 **RCMS-705 RCMS-707** RCMS-722 EXISTING PATENT RCMS-849 RCMS-451 RCMS-847 RCMS-702 RCMS-703 RCMS-706 RCMS-708 RCMS-709 R15E OPEN AREA RCMS-704 RCMS 848 RCMS-455 RCMS-453 **RCMS-452** ReWS-846 RCMS-700 RCMS-457 RCMS-845 **RCMS-858** RCMS-844 RCMS-701 EXISTING PATENT BOUNDARY 390 RCMS-843% CLAIM DETAIL S 19 S 20 S 30 S 29 **RCMS-835** RCMS-698 RCMS-459 RCMS-839 RCMS-699 **RCMS-842** RCMS-837 **RCMS-841** EXISTING PATE RCMS-857 330' EAST RCMS 330' VORTH # REFERENCE MONUMENT 0N. 0E WEST SW COR SEC 20, T18S, R16E



TO

国 C

----

ST

\_\_\_\_\_]

0

50

- 1. The above map depicts the <u>RCMS-848</u> mill site claim, which is located in Section(s) <u>19</u>, Township <u>18 SOUTH</u>, Range <u>16 EAST</u>, Gila & Salt River Meridian, Pima County, Arizona.
- 2. The type of corner and location monuments used are as follows: <u>2"X2"X5' WOOD POSTS</u>.
- 3. <u>The NORTHEAST CORNER of the claim is located 674 feet North and 4292 feet West from the Southwest</u> <u>Corner of Section 20, T18S, R16E, Gila & Salt River Meridian, Pima County, Arizona</u>. The bearings of side lines are <u>NORTH</u> and <u>SOUTH</u> and the bearings of the end lines are <u>EAST</u> and <u>WEST</u>. Distances in feet between claim corners are 330 feet for end lines and 330 for side lines.





## LOCATION NOTICE FOR MILL SITE CLAIM

NOTICE IS HEREBY GIVEN that the RCMS-849 mill site claim

has been located by:

Rosemont Copper Company 5255 East Williams Circle Suite 1065 Tucson, Arizona 85711

	-0	1	00	
BLM	공	2019		
Date	E	30	AB	
Stamp	$\leq$		SE	
	A		22	
	RIZ	σ	00	
	0	2		
	A	(J)	Fri	

D 38

0

1000

The general course of this claim is SOUTH TO NORTH and it is situated in the Rosemont Mining District in Pima County, Arizona. This claim is 660 feet in length and 330 feet in width, comprising approximately 5 acres. This claim is marked by five monuments, one at each corner and one at the location monument of each claim.

The location monument on which this notice is posted is situated within:

Section <u>19</u>, Township <u>18 SOUTH</u>, Range <u>16 EAST</u>, Gila & Salt River Meridian, Pima County, Arizona and this claim encompasses portions of the following quarter section(s): THE SW 1/4 OF SECTION 19, T18S, R16E, Gila & Salt River Meridian, Pima County, Arizona.

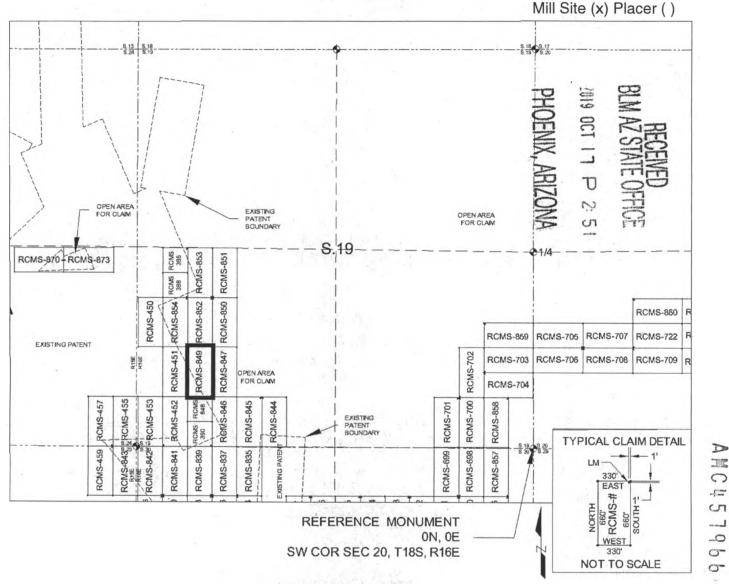
The location monument is set inside the SOUTHEAST corner of the claim, approximately 1 foot WEST of the EAST line of the claim and 1 foot NORTH of the SOUTH line of the claim.

The locality of this claim with reference to some natural object or permanent monument and additional information (if any) concerning its locality are as follows:

S The SOUTHEAST CORNER of the claim is located 674 feet North and 4292 feet West from the Southwest Corner of 1 Section 20, T18S, R16E, Gila & Salt River Meridian, Pima County, Arizona. 0 0

DATED AND POSTED on the ground this \_\_\_\_\_ day of \_\_\_\_\_ OCtober\_\_\_\_, 2019. AGENT: Darling Geomatics

MILL SITE MAP



- 1. The above map depicts the <u>RCMS-849</u> mill site claim, which is located in Section(s) <u>19</u>, Township <u>18 SOUTH</u>, Range <u>16 EAST</u>, Gila & Salt River Meridian, Pima County, Arizona.
- 2. The type of corner and location monuments used are as follows: <u>2"X2"X5' WOOD POSTS</u>.
- 3. <u>The SOUTHEAST CORNER of the claim is located 674 feet North and 4292 feet West from the Southwest Corner of Section 20, T18S, R16E, Gila & Salt River Meridian, Pima County, Arizona</u>. The bearings of side lines are <u>NORTH</u> and <u>SOUTH</u> and the bearings of the end lines are <u>EAST</u> and <u>WEST</u>. Distances in feet between claim corners are 330 feet for end lines and 660 for side lines.



#### LOCATION NOTICE FOR MILL SITE CLAIM

NOTICE IS HEREBY GIVEN that the RCMS-850 mill site claim

has been located by:

Rosemont Copper Company 5255 East Williams Circle Suite 1065 Tucson, Arizona 85711

2019	8
	- Criter
001	NB
-	SA
-	AA
υ	00
ŵ	甘
N	m
	d LI J

A

0

5

96

The general course of this claim is <u>NORTH TO SOUTH</u> and it is situated in the Rosemont Mining District in <u>Pima</u> County, Arizona. This claim is <u>660</u> feet in length and <u>330</u> feet in width, comprising approximately 5 acres. This claim is marked by five monuments, one at each corner and one at the location monument of each claim.

The location monument on which this notice is posted is situated within:

Section <u>19</u>, Township <u>18 SOUTH</u>, Range <u>16 EAST</u>, Gila & Salt River Meridian, Pima County, Arizona and this claim encompasses portions of the following quarter section(s): <u>THE SW 1/4 OF SECTION 19</u>, <u>T18S</u>, <u>R16E</u>, Gila & Salt River Meridian, Pima County, Arizona.

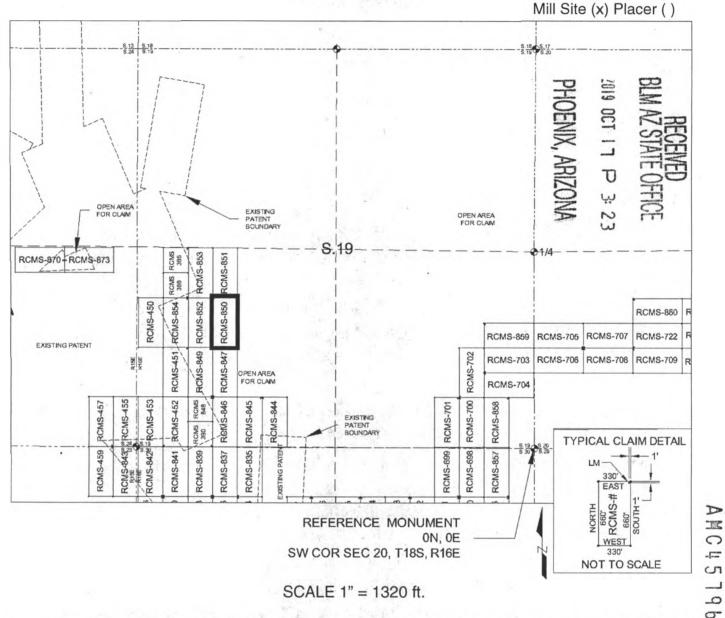
The location monument is set inside the <u>NORTHWEST</u> corner of the claim, approximately 1 foot <u>EAST</u> of the <u>WEST</u> line of the claim and 1 foot <u>SOUTH</u> of the <u>NORTH</u> line of the claim.

The locality of this claim with reference to some natural object or permanent monument and additional information (if any) concerning its locality are as follows:

The NORTHWEST CORNER of the claim is located 1994 feet North and 4292 feet West from the Southwest Corner of Section 20, T18S, R16E, Gila & Salt River Meridian, Pima County, Arizona.

day of October , 2019. DATED AND POSTED on the ground this

MILL SITE MAP



The above map depicts the RCMS-850 mill site claim, which is located in Section(s) 19, Township 18 SOUTH, 1. \_\_\_\_\_ Range 16 EAST, Gila & Salt River Meridian, Pima County, Arizona.

\_

0

- 2. The type of corner and location monuments used are as follows: 2"X2"X5' WOOD POSTS.
- 3. The NORTHWEST CORNER of the claim is located 1994 feet North and 4292 feet West from the Southwest Corner of Section 20, T18S, R16E, Gila & Salt River Meridian, Pima County, Arizona. The bearings of side lines are NORTH and SOUTH and the bearings of the end lines are EAST and WEST. Distances in feet between claim corners are 330 feet for end lines and 660 for side lines.



## OCATION NOTICE FOR MILL SITE CLAIM

NOTICE IS HEREBY GIVEN that the RCMS-851 mill site claim

has been located by:

Rosemont Copper Company 5255 East Williams Circle Suite 1065 Tucson, Arizona 85711

	무	2019	巴
BLM	ō		
Date	E	OCT	NH NH
Stamp	×,		3R
	A		<b>H</b> A
		U	00
	9	ي 23	ij
	Concerne and the second	0	22

N

0

СЛ

0

00

The general course of this claim is <u>SOUTH TO NORTH</u> and it is situated in the Rosemont Mining District in <u>Pima</u> County, Arizona. This claim is <u>660</u> feet in length and <u>330</u> feet in width, comprising approximately 5 acres. This claim is marked by five monuments, one at each corner and one at the location monument of each claim.

The location monument on which this notice is posted is situated within:

Section <u>19</u>, Township <u>18 SOUTH</u>, Range <u>16 EAST</u>, Gila & Salt River Meridian, Pima County, Arizona and this claim encompasses portions of the following quarter section(s): <u>THE SW 1/4 OF SECTION 19 & THE NW 1/4 OF SECTION</u> <u>19, T18S, R16E</u>, Gila & Salt River Meridian, Pima County, Arizona.

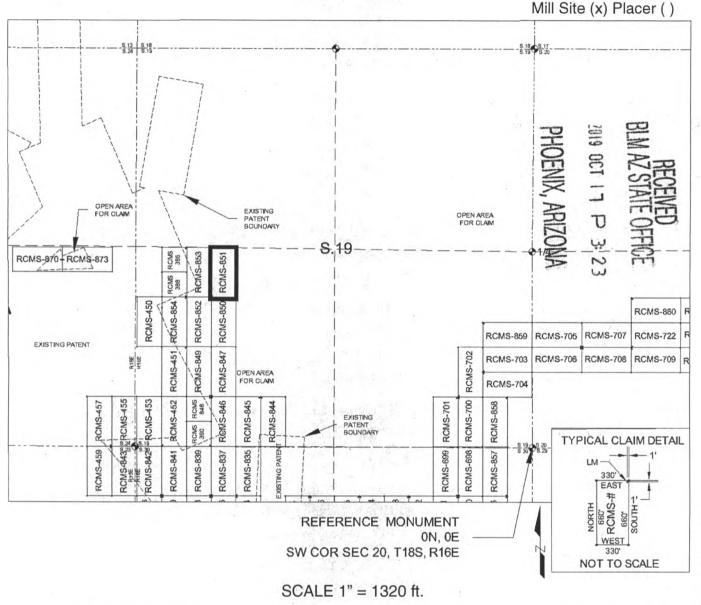
The location monument is set inside the <u>SOUTHWEST</u> corner of the claim, approximately 1 foot <u>EAST</u> of the <u>WEST</u> line of the claim and 1 foot <u>NORTH</u> of the <u>SOUTH</u> line of the claim.

The locality of this claim with reference to some natural object or permanent monument and additional information (if any) concerning its locality are as follows:

The SOUTHWEST CORNER of the claim is located 1994 feet North and 4292 feet West from the Southwest Corner of Section 20, T18S, R16E, Gila & Salt River Meridian, Pima County, Arizona.

day of October, 2019. DATED AND POSTED on the ground this 

MILL SITE MAP



- 1. The above map depicts the <u>RCMS-851</u> mill site claim, which is located in Section(s) <u>19</u>, Township <u>18 SOUTH</u>, Range <u>16 EAST</u>, Gila & Salt River Meridian, Pima County, Arizona.
- 2. The type of corner and location monuments used are as follows: <u>2"X2"X5' WOOD POSTS</u>.
- 3. <u>The SOUTHWEST CORNER of the claim is located 1994 feet North and 4292 feet West from the Southwest</u> <u>Corner of Section 20, T18S, R16E, Gila & Salt River Meridian, Pima County, Arizona</u>. The bearings of side lines are <u>NORTH</u> and <u>SOUTH</u> and the bearings of the end lines are <u>EAST</u> and <u>WEST</u>. Distances in feet between claim corners are 330 feet for end lines and 660 for side lines.

AMC457968



#### LOCATION NOTICE FOR MILL SITE CLAIM

NOTICE IS HEREBY GIVEN that the RCMS-852 mill site claim

has been located by:

Rosemont Copper Company 5255 East Williams Circle Suite 1065 Tucson, Arizona 85711

BLM Date Stamp	DUNENIY ADIZONIA	RECEIVED AZ STATE OFFICE
----------------------	------------------	-----------------------------

T

The general course of this claim is <u>NORTH TO SOUTH</u> and it is situated in the Rosemont Mining District in <u>Pima</u> County, Arizona. This claim is <u>660</u> feet in length and <u>330</u> feet in width, comprising approximately 5 acres. This claim is marked by five monuments, one at each corner and one at the location monument of each claim.

The location monument on which this notice is posted is situated within:

Section <u>19</u>, Township <u>18 SOUTH</u>, Range <u>16 EAST</u>, Gila & Salt River Meridian, Pima County, Arizona and this claim encompasses portions of the following quarter section(s): <u>THE SW 1/4 OF SECTION 19</u>, <u>T18S</u>, <u>R16E</u>, Gila & Salt River Meridian, Pima County, Arizona.

The location monument is set inside the <u>NORTHEAST</u> corner of the claim, approximately 1 foot <u>WEST</u> of the <u>EAST</u> line of the claim and 1 foot <u>SOUTH</u> of the <u>NORTH</u> line of the claim.

The locality of this claim with reference to some natural object or permanent monument and additional information (if any) concerning its locality are as follows:

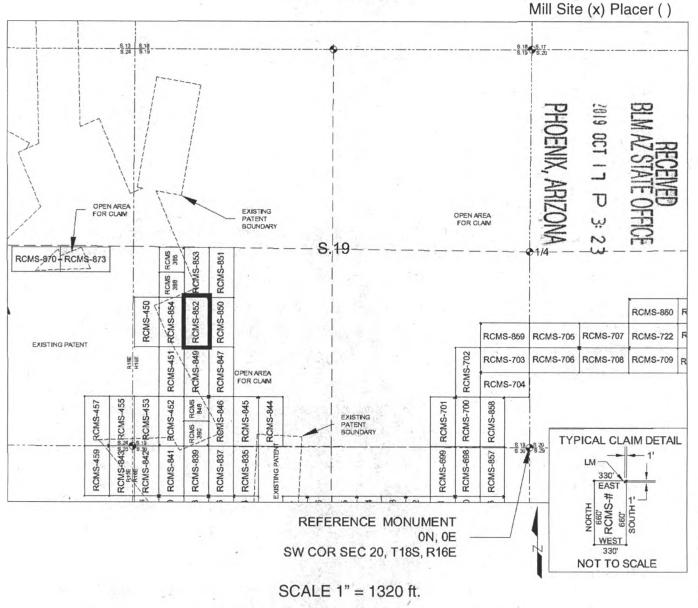
The NORTHEAST CORNER of the claim is located 1994 feet North and 4292 feet West from the Southwest Corner of Section 20, T18S, R16E, Gila & Salt River Meridian, Pima County, Arizona.

day of October, 2019. DATED AND POSTED on the ground this

By: Jasur Tuyur

•

MILL SITE MAP



1. The above map depicts the <u>RCMS-852</u> mill site claim, which is located in Section(s) <u>19</u>, Township <u>18 SOUTH</u>, Range <u>16 EAST</u>, Gila & Salt River Meridian, Pima County, Arizona.

D

C

0

100

S

- 2. The type of corner and location monuments used are as follows: <u>2"X2"X5' WOOD POSTS</u>.
- 3. <u>The NORTHEAST CORNER of the claim is located 1994 feet North and 4292 feet West from the Southwest</u> <u>Corner of Section 20, T18S, R16E, Gila & Salt River Meridian, Pima County, Arizona</u>. The bearings of side lines are <u>NORTH</u> and <u>SOUTH</u> and the bearings of the end lines are <u>EAST</u> and <u>WEST</u>. Distances in feet between claim corners are 330 feet for end lines and 660 for side lines.



#### LOCATION NOTICE FOR MILL SITE CLAIM

NOTICE IS HEREBY GIVEN that the RCMS-853 mill site claim

has been located by:

Rosemont Copper Company 5255 East Williams Circle Suite 1065 Tucson, Arizona 85711

BLM	꾿	1019	BLM
Date	R	8	P
Stamp	Z		公田
	~	_	ZY
	ARIZ	σ	FO
	0	ų	田
	A	μ 2.1	8

0

Э

0

The general course of this claim is <u>SOUTH TO NORTH</u> and it is situated in the Rosemont Mining District in <u>Pima</u> County, Arizona. This claim is <u>660</u> feet in length and <u>330</u> feet in width, comprising approximately 5 acres. This claim is marked by five monuments, one at each corner and one at the location monument of each claim.

The location monument on which this notice is posted is situated within:

Section <u>19</u>, Township <u>18 SOUTH</u>, Range <u>16 EAST</u>, Gila & Salt River Meridian, Pima County, Arizona and this claim encompasses portions of the following quarter section(s): <u>THE SW 1/4 OF SECTION 19</u>, <u>T18S</u>, <u>R16E</u>, Gila & Salt River Meridian, Pima County, Arizona.

The location monument is set inside the <u>SOUTHEAST</u> corner of the claim, approximately 1 foot <u>WEST</u> of the <u>EAST</u> line of the claim and 1 foot <u>NORTH</u> of the <u>SOUTH</u> line of the claim.

The locality of this claim with reference to some natural object or permanent monument and additional information (if any) concerning its locality are as follows:

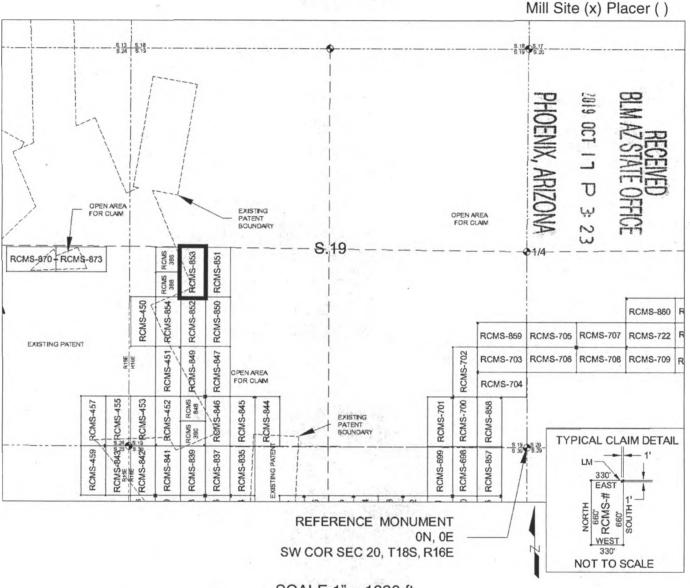
The SOUTHEAST CORNER of the claim is located 1994 feet North and 4292 feet West from the Southwest Corner of Section 20, T18S, R16E, Gila & Salt River Meridian, Pima County, Arizona.

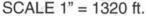
The undersigned, as agent for and on behalf of the locator, claims the ground as described above and as set forth on the attached claim map. This mill site claim is not intended to encroach on any private fee property or federal land that is not open for location. This mill site claim has been located for the purpose of appropriating nonmineral land (if any) that may lie within the boundaries of the underlying lode claim(s). This mill site claim is not intended as an abandonment of the underlying lode claim(s).

DATED AND POSTED on the ground this \_\_\_\_\_ day of \_\_\_\_\_\_ day of \_\_\_\_\_\_\_ day of \_\_\_\_\_\_\_

GENT: Darling Geomatics

MILL SITE MAP





D

THE.

0

5

СЛ

0

\_\_\_\_

- 1. The above map depicts the <u>RCMS-853</u> mill site claim, which is located in Section(s) <u>19</u>, Township <u>18 SOUTH</u>, Range <u>16 EAST</u>, Gila & Salt River Meridian, Pima County, Arizona.
- 2. The type of corner and location monuments used are as follows: <u>2"X2"X5' WOOD POSTS</u>.
- 3. <u>The SOUTHEAST CORNER of the claim is located 1994 feet North and 4292 feet West from the Southwest</u> <u>Corner of Section 20, T18S, R16E, Gila & Salt River Meridian, Pima County, Arizona</u>. The bearings of side lines are <u>NORTH</u> and <u>SOUTH</u> and the bearings of the end lines are <u>EAST</u> and <u>WEST</u>. Distances in feet between claim corners are 330 feet for end lines and 660 for side lines.





#### LOCATION NOTICE FOR MILL SITE CLAIM

NOTICE IS HEREBY GIVEN that the RCMS-854 mill site claim

has been located by:

Rosemont Copper Company 5255 East Williams Circle Suite 1065 Tucson, Arizona 85711

	무	2019 OCT	BLN
BLM	0	0	1
Date	2	5	い祖
Stamp	IX, A	Ξ	STATION
	R	σ	QB Q
	0	بي	
	-	ម្ល 23	<b>F</b> T
		w	

The general course of this claim is <u>NORTH TO SOUTH</u> and it is situated in the Rosemont Mining District in <u>Pima</u> County, Arizona. This claim is <u>660</u> feet in length and <u>330</u> feet in width, comprising approximately 5 acres. This claim is marked by five monuments, one at each corner and one at the location monument of each claim.

The location monument on which this notice is posted is situated within:

Section <u>19</u>, Township <u>18 SOUTH</u>, Range <u>16 EAST</u>, Gila & Salt River Meridian, Pima County, Arizona and this claim encompasses portions of the following quarter section(s): <u>THE SW 1/4 OF SECTION 19</u>, <u>T18S</u>, <u>R16E</u>, Gila & Salt River Meridian, Pima County, Arizona.

The location monument is set inside the <u>NORTHEAST</u> corner of the claim, approximately 1 foot <u>WEST</u> of the <u>EAST</u> line of the claim and 1 foot <u>SOUTH</u> of the <u>NORTH</u> line of the claim.

The locality of this claim with reference to some natural object or permanent monument and additional information (if any) concerning its locality are as follows:

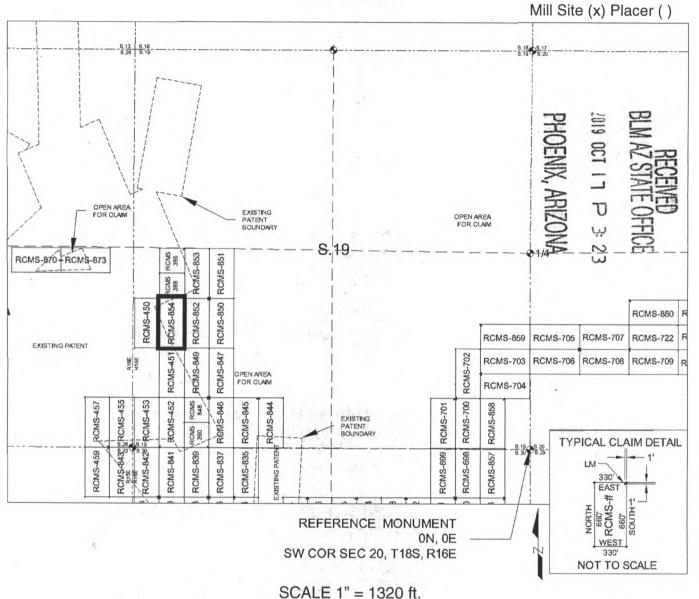
The NORTHEAST CORNER of the claim is located 1994 feet North and 4622 feet West from the Southwest Corner of Section 20, T18S, R16E, Gila & Salt River Meridian, Pima County, Arizona.

The undersigned, as agent for and on behalf of the locator, claims the ground as described above and as set forth on the attached claim map. This mill site claim is not intended to encroach on any private fee property or federal land that is not open for location. This mill site claim has been located for the purpose of appropriating nonmineral land (if any) that may lie within the boundaries of the underlying lode claim(s). This mill site claim is not intended as an abandonment of the underlying lode claim(s).

DATED AND POSTED on the ground this	/ day d	of October	, 2019.
	Ву	1: Jerr	Trujette

AGENT: Darling Geometics

MILL SITE MAP



- 1. The above map depicts the <u>RCMS-854</u> mill site claim, which is located in Section(s) <u>19</u>, Township <u>18 SOUTH</u>, Range <u>16 EAST</u>, Gila & Salt River Meridian, Pima County, Arizona.
- 2. The type of corner and location monuments used are as follows: <u>2"X2"X5' WOOD POSTS</u>.
- 3. <u>The NORTHEAST CORNER of the claim is located 1994 feet North and 4622 feet West from the Southwest</u> <u>Corner of Section 20, T18S, R16E, Gila & Salt River Meridian, Pima County, Arizona</u>. The bearings of side lines are <u>NORTH</u> and <u>SOUTH</u> and the bearings of the end lines are <u>EAST</u> and <u>WEST</u>. Distances in feet between claim corners are 330 feet for end lines and 660 for side lines.

P

TAK

0

-1-

S

\_





NOTICE IS HEREBY GIVEN that the RCMS-855 mill site claim

has been located by:

Rosemont Copper Company 5255 East Williams Circle Suite 1065 Tucson, Arizona 85711

BLM Date Stamp	PHOENIX, /	2019 OCT 1 T	BLM AZ STAT
	ARIZONA	P 3:23	EOFFICE

The general course of this claim is <u>NORTH TO SOUTH</u>, and it is situated in the Rosemont Mining District in <u>Pima</u> County, Arizona. This claim is <u>660</u> feet in length and <u>330</u> feet in width, comprising approximately 5 acres. This claim is marked by five monuments, one at each corner and one at the location monument of each claim.

The location monument on which this notice is posted is situated within:

Section <u>31</u>, Township <u>18 SOUTH</u>, Range <u>16 EAST</u>, Gila & Salt River Meridian, Pima County, Arizona and this claim encompasses portions of the following quarter section(s): <u>THE SW 1/4 OF SECTION 31, T18S, R16E</u>, Gila & Salt River Meridian, Pima County, Arizona.

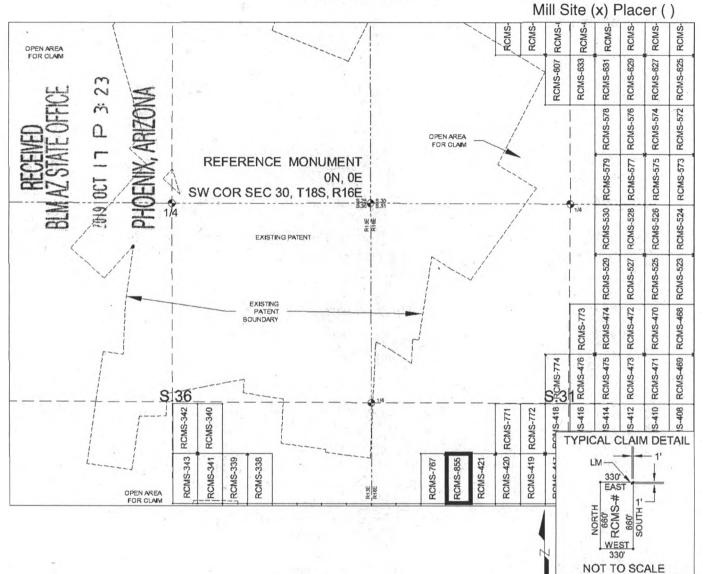
The location monument is set inside the <u>NORTHWEST</u> corner of the claim, approximately 1 foot <u>EAST</u> of the <u>WEST</u> line of the claim and 1 foot <u>SOUTH</u> of the <u>NORTH</u> line of the claim.

The locality of this claim with reference to some natural object or permanent monument and additional information (if any) concerning its locality are as follows:

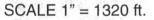
The NORTHWEST CORNER of the claim is located 3315 feet South and 999 feet East from the Southwest Corner of Section 30, T18S, R16E, Gila & Salt River Meridian, Pima County, Arizona.

The undersigned, as agent for and on behalf of the locator, claims the ground as described above and as set forth on the attached claim map. This mill site claim is not intended to encroach on any private fee property or federal land that is not open for location. This mill site claim has been located for the purpose of appropriating nonmineral land (if any) that may lie within the boundaries of the underlying lode claim(s). This mill site claim is not intended as an abandonment of the underlying lode claim(s).

day of \_ DATED AND POSTED on the ground this 2019. rling Geomatics



MILL SITE MAP



- The above map depicts the <u>RCMS-855</u> mill site claim, which is located in Section(s) <u>31</u>, Township <u>18 SOUTH</u>, Range <u>16 EAST</u>, Gila & Salt River Meridian, Pima County, Arizona.
- 2. The type of corner and location monuments used are as follows: <u>2"X2"X5' WOOD POSTS</u>.
- 3. <u>The NORTHWEST CORNER of the claim is located 3315 feet South and 999 feet East from the Southwest</u> <u>Corner of Section 30, T18S, R16E, Gila & Salt River Meridian, Pima County, Arizona</u>. The bearings of side lines are <u>NORTH</u> and <u>SOUTH</u> and the bearings of the end lines are <u>EAST</u> and <u>WEST</u>. Distances in feet between claim corners are 330 feet for end lines and 660 for side lines.

MC457972

T





#### LOCATION NOTICE FOR MILL SITE CLAIM

NOTICE IS HEREBY GIVEN that the RCMS-856 mill site claim

has been located by:

Rosemont Copper Company 5255 East Williams Circle Suite 1065 Tucson, Arizona 85711

	PH	2019 OCT	BLN
BLM	R	8	Z
Date	2		SI
Stamp	×.	_	刘玉
	ARIZ	σ	E
	0	يب	土
	5	3.23	R
		w	

The general course of this claim is <u>NORTH TO SOUTH</u> and it is situated in the Rosemont Mining District in <u>Pima</u> County, Arizona. This claim is <u>660</u> feet in length and <u>330</u> feet in width, comprising approximately 5 acres. This claim is marked by five monuments, one at each corner and one at the location monument of each claim.

The location monument on which this notice is posted is situated within:

Section <u>30</u>, Township <u>18 SOUTH</u>, Range <u>16 EAST</u>, Gila & Salt River Meridian, Pima County, Arizona and this claim encompasses portions of the following quarter section(s): <u>THE NE 1/4 OF SECTION 30, T18S, R16E</u>, Gila & Salt River Meridian, Pima County, Arizona.

The location monument is set inside the <u>NORTHEAST</u> corner of the claim, approximately 1 foot <u>WEST</u> of the <u>EAST</u> line of the claim and 1 foot <u>SOUTH</u> of the <u>NORTH</u> line of the claim.

The locality of this claim with reference to some natural object or permanent monument and additional information (if any) concerning its locality are as follows:

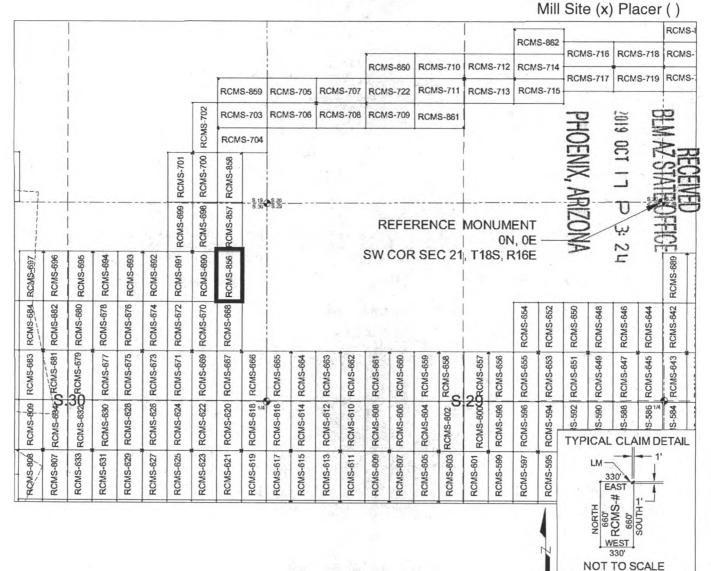
The NORTHEAST CORNER of the claim is located 677 feet South and 5596 feet West from the Southwest Corner of Section 21, T18S, R16E, Gila & Salt River Meridian, Pima County, Arizona.

The undersigned, as agent for and on behalf of the locator, claims the ground as described above and as set forth on the attached claim map. This mill site claim is not intended to encroach on any private fee property or federal land that is not open for location. This mill site claim has been located for the purpose of appropriating nonmineral land (if any) that may lie within the boundaries of the underlying lode claim(s). This mill site claim is not intended as an abandonment of the underlying lode claim(s).

DATED AND POSTED on the ground this  $23^{AD}$  day of 5EPT, 2019.

By: JOEL KARTCHNER AGENT: Darling Geomatics

MILL SITE MAP



#### SCALE 1" = 1320 ft.

- 1. The above map depicts the <u>RCMS-856</u> mill site claim, which is located in Section(s) <u>30</u>, Township <u>18 SOUTH</u>, Range <u>16 EAST</u>, Gila & Salt River Meridian, Pima County, Arizona.
- 2. The type of corner and location monuments used are as follows: <u>2"X2"X5' WOOD POSTS</u>.
- 3. <u>The NORTHEAST CORNER of the claim is located 677 feet South and 5596 feet West from the Southwest</u> <u>Corner of Section 21, T18S, R16E, Gila & Salt River Meridian, Pima County, Arizona</u>. The bearings of side lines are <u>NORTH</u> and <u>SOUTH</u> and the bearings of the end lines are <u>EAST</u> and <u>WEST</u>. Distances in feet between claim corners are 330 feet for end lines and 660 for side lines.

# MC457973

D



#### LOCATION NOTICE FOR MILL SITE CLAIM

NOTICE IS HEREBY GIVEN that the <u>RCMS-857</u> mill site claim

has been located by:

Rosemont Copper Company 5255 East Williams Circle Suite 1065 Tucson, Arizona 85711

BLM	공	2019	E S
Date	E	100	RB
Stamp	<b>X</b>	-	SE
	A	-	<b>A</b>
		υ	QU
	8	ų	Ë
	Þ	24	m

AMC457

0

The general course of this claim is <u>SOUTH TO NORTH</u> and it is situated in the Rosemont Mining District in <u>Pima</u> County, Arizona. This claim is <u>660</u> feet in length and <u>330</u> feet in width, comprising approximately 5 acres. This claim is marked by five monuments, one at each corner and one at the location monument of each claim.

The location monument on which this notice is posted is situated within:

Section <u>30</u>, Township <u>18 SOUTH</u>, Range <u>16 EAST</u>, Gila & Salt River Meridian, Pima County, Arizona and this claim encompasses portions of the following quarter section(s): <u>THE NE 1/4 OF SECTION 30 & THE SE 1/4 OF SECTION</u> <u>19, T18S, R16E</u>, Gila & Salt River Meridian, Pima County, Arizona.

The location monument is set inside the <u>SOUTHEAST</u> corner of the claim, approximately 1 foot <u>WEST</u> of the <u>EAST</u> line of the claim and 1 foot <u>NORTH</u> of the <u>SOUTH</u> line of the claim.

The locality of this claim with reference to some natural object or permanent monument and additional information (if any) concerning its locality are as follows:

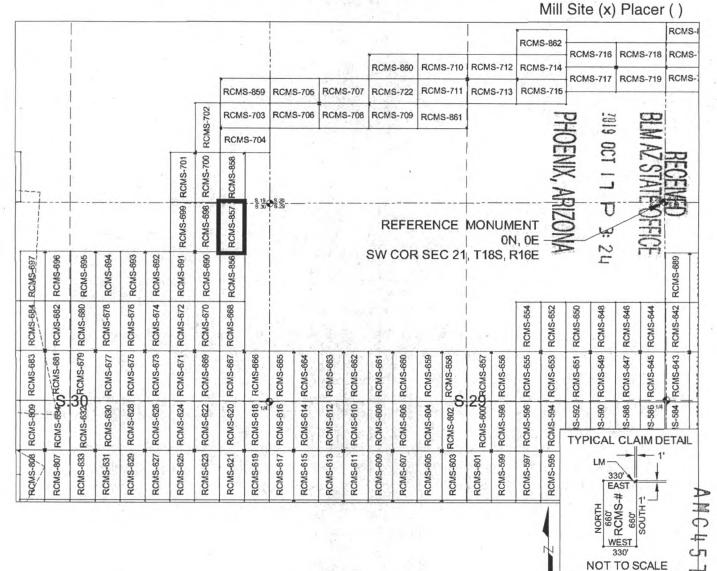
The SOUTHEAST CORNER of the claim is located 677 feet South and 5596 feet West from the Southwest Corner of Section 21, T18S, R16E, Gila & Salt River Meridian, Pima County, Arizona.

The undersigned, as agent for and on behalf of the locator, claims the ground as described above and as set forth on the attached claim map. This mill site claim is not intended to encroach on any private fee property or federal land that is not open for location. This mill site claim has been located for the purpose of appropriating nonmineral land (if any) that may lie within the boundaries of the underlying lode claim(s). This mill site claim is not intended as an abandonment of the underlying lode claim(s).

DATED AND POSTED on the ground this  $23^{\textcircled{P}}$  day of  $5 \notin PT$ , 2019.

BY: JOEL KARTCHNE, AGENT: Darling Geomatics

#### MILL SITE MAP



#### SCALE 1" = 1320 ft.

- 1. The above map depicts the <u>RCMS-857</u> mill site claim, which is located in Section(s) <u>30 & 19</u>, Township <u>18 SOUTH</u>, Range <u>16 EAST</u>, Gila & Salt River Meridian, Pima County, Arizona.
- 2. The type of corner and location monuments used are as follows: <u>2"X2"X5' WOOD POSTS</u>.
- 3. <u>The SOUTHEAST CORNER of the claim is located 677 feet South and 5596 feet West from the Southwest</u> <u>Corner of Section 21, T18S, R16E, Gila & Salt River Meridian, Pima County, Arizona</u>. The bearings of side lines are <u>NORTH</u> and <u>SOUTH</u> and the bearings of the end lines are <u>EAST</u> and <u>WEST</u>. Distances in feet between claim corners are 330 feet for end lines and 660 for side lines.





#### LOCATION NOTICE FOR MILL SITE CLAIM

NOTICE IS HEREBY GIVEN that the RCMS-858 mill site claim

has been located by:

Rosemont Copper Company 5255 East Williams Circle Suite 1065 Tucson, Arizona 85711

BLM	공	010	
Date	Ŭ IJ	OCT	AB
Stamp	$\ge$		SE
	A	-	AN
	RIZ	υ	00
	9	ι.	벌
		24	n-

AM

0

СЛ

-0-1

S

The general course of this claim is <u>NORTH TO SOUTH</u> and it is situated in the Rosemont Mining District in <u>Pima</u> County, Arizona. This claim is <u>660</u> feet in length and <u>330</u> feet in width, comprising approximately 5 acres. This claim is marked by five monuments, one at each corner and one at the location monument of each claim.

The location monument on which this notice is posted is situated within:

Section <u>19</u>, Township <u>18 SOUTH</u>, Range <u>16 EAST</u>, Gila & Salt River Meridian, Pima County, Arizona and this claim encompasses portions of the following quarter section(s): <u>THE SE 1/4 OF SECTION 19, T18S, R16E</u>, Gila & Salt River Meridian, Pima County, Arizona.

The location monument is set inside the <u>NORTHEAST</u> corner of the claim, approximately 1 foot <u>WEST</u> of the <u>EAST</u> line of the claim and 1 foot <u>SOUTH</u> of the <u>NORTH</u> line of the claim.

The locality of this claim with reference to some natural object or permanent monument and additional information (if any) concerning its locality are as follows:

The NORTHEAST CORNER of the claim is located 643 feet North and 5596 feet West from the Southwest Corner of Section 21, T18S, R16E, Gila & Salt River Meridian, Pima County, Arizona.

The undersigned, as agent for and on behalf of the locator, claims the ground as described above and as set forth on the attached claim map. This mill site claim is not intended to encroach on any private fee property or federal land that is not open for location. This mill site claim has been located for the purpose of appropriating nonmineral land (if any) that may lie within the boundaries of the underlying lode claim(s). This mill site claim is not intended as an abandonment of the underlying lode claim(s).

DATED AND POSTED on the ground this \_23th day of \_5EPT \_\_\_\_\_, 2019.

BY: JOEL KARTCHMER AGENT: Darling Geomatics

### MILL SITE MAP

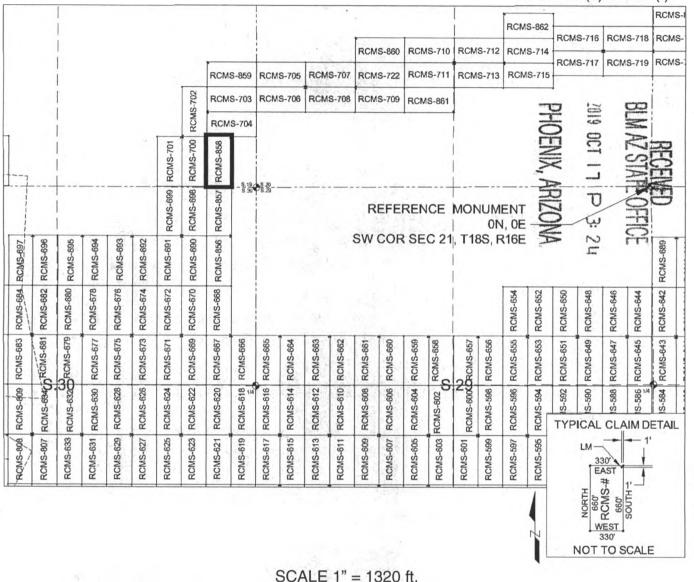
Mill Site (x) Placer ()

P

MC 4

Э

0



- 1. The above map depicts the <u>RCMS-858</u> mill site claim, which is located in Section(s) <u>19</u>, Township <u>18 SOUTH</u>, Range <u>16 EAST</u>, Gila & Salt River Meridian, Pima County, Arizona.
- 2. The type of corner and location monuments used are as follows: <u>2"X2"X5' WOOD POSTS</u>.
- 3. <u>The NORTHEAST CORNER of the claim is located 643 feet North and 5596 feet West from the Southwest</u> <u>Corner of Section 21, T18S, R16E, Gila & Salt River Meridian, Pima County, Arizona</u>. The bearings of side lines are <u>NORTH</u> and <u>SOUTH</u> and the bearings of the end lines are <u>EAST</u> and <u>WEST</u>. Distances in feet between claim corners are 330 feet for end lines and 660 for side lines.



#### LOCATION NOTICE FOR MILL SITE CLAIM

NOTICE IS HEREBY GIVEN that the RCMS-859 mill site claim

has been located by:

Rosemont Copper Company 5255 East Williams Circle Suite 1065 Tucson, Arizona 85711

BLM	끋	2010	图
Date	<b>Q</b>	019 OCT	×
Stamp	2	4	Z 況 出
	X	_	圣郎
	ARIZ	υ	EB
	9	بيا	3
	A	3:24	तिन

198

The general course of this claim is <u>WEST TO EAST</u> and it is situated in the Rosemont Mining District in <u>Pima</u> County, Arizona. This claim is <u>660</u> feet in length and <u>330</u> feet in width, comprising approximately 5 acres. This claim is marked by five monuments, one at each corner and one at the location monument of each claim.

The location monument on which this notice is posted is situated within:

Section <u>19</u>, Township <u>18 SOUTH</u>, Range <u>16 EAST</u>, Gila & Salt River Meridian, Pima County, Arizona and this claim encompasses portions of the following quarter section(s): <u>THE SE 1/4 OF SECTION 19 & THE SW 1/4 OF SECTION</u> <u>20, T18S, R16E</u>, Gila & Salt River Meridian, Pima County, Arizona.

The location monument is set inside the <u>NORTHWEST</u> corner of the claim, approximately 1 foot <u>EAST</u> of the <u>WEST</u> line of the claim and 1 foot <u>SOUTH</u> of the <u>NORTH</u> line of the claim.

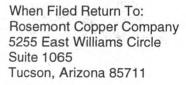
The locality of this claim with reference to some natural object or permanent monument and additional information (if any) concerning its locality are as follows:

The NORTHWEST CORNER of the claim is located 1633 feet North and 5926 feet West from the Southwest Corner of Section 21, T18S, R16E, Gila & Salt River Meridian, Pima County, Arizona.

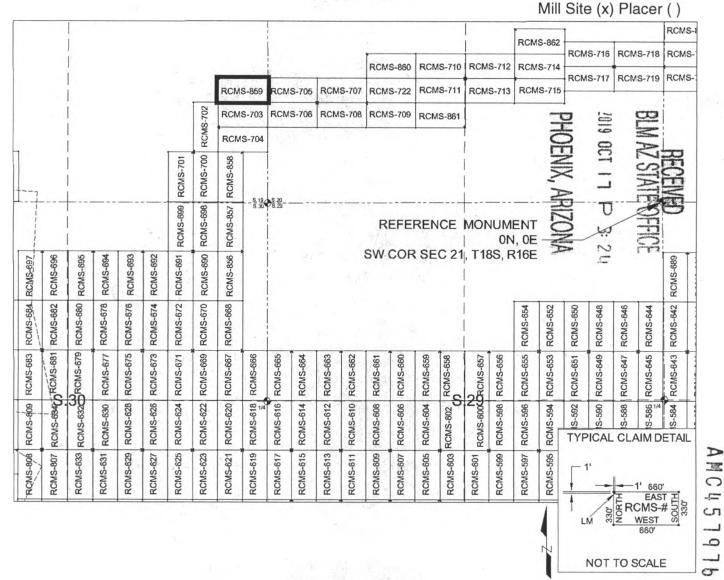
The undersigned, as agent for and on behalf of the locator, claims the ground as described above and as set forth on the attached claim map. This mill site claim is not intended to encroach on any private fee property or federal land that is not open for location. This mill site claim has been located for the purpose of appropriating nonmineral land (if any) that may lie within the boundaries of the underlying lode claim(s). This mill site claim is not intended as an abandonment of the underlying lode claim(s).

DATED AND POSTED on the ground this 23RD day of 5EPT, 2019.

BY: JOEL KARTCHNER AGENT: Darling Geomatics



MILL SITE MAP



#### SCALE 1" = 1320 ft.

- 1. The above map depicts the <u>RCMS-859</u> mill site claim, which is located in Section(s) <u>19 & 20</u>, Township <u>18 SOUTH</u>, Range <u>16 EAST</u>, Gila & Salt River Meridian, Pima County, Arizona.
- 2. The type of corner and location monuments used are as follows: <u>2"X2"X5' WOOD POSTS</u>.
- 3. <u>The NORTHWEST CORNER of the claim is located 1633 feet North and 5926 feet West from the Southwest Corner of Section 21, T18S, R16E, Gila & Salt River Meridian, Pima County, Arizona</u>. The bearings of side lines are <u>EAST</u> and <u>WEST</u> and the bearings of the end lines are <u>NORTH</u> and <u>SOUTH</u>. Distances in feet between claim corners are 330 feet for end lines and 660 for side lines.



NOTICE IS HEREBY GIVEN that the RCMS-860 mill site claim

has been located by:

Rosemont Copper Company 5255 East Williams Circle Suite 1065 Tucson, Arizona 85711

BLM Date Stamp	PHOENIX, ARIZONA	2019 OCT 17 P 3: 24	BLM AZ STATE OFFICE

0

=

The general course of this claim is <u>WEST TO EAST</u> and it is situated in the Rosemont Mining District in <u>Pima</u> County, Arizona. This claim is <u>660</u> feet in length and <u>330</u> feet in width, comprising approximately 5 acres. This claim is marked by five monuments, one at each corner and one at the location monument of each claim.

The location monument on which this notice is posted is situated within:

Section <u>20</u>, Township <u>18 SOUTH</u>, Range <u>16 EAST</u>, Gila & Salt River Meridian, Pima County, Arizona and this claim encompasses portions of the following quarter section(s): <u>THE SW 1/4 OF SECTION 20, T18S, R16E</u>, Gila & Salt River Meridian, Pima County, Arizona.

The location monument is set inside the <u>NORTHWEST</u> corner of the claim, approximately 1 foot <u>EAST</u> of the <u>WEST</u> line of the claim and 1 foot <u>SOUTH</u> of the <u>NORTH</u> line of the claim.

The locality of this claim with reference to some natural object or permanent monument and additional information (if any) concerning its locality are as follows:

The NORTHWEST CORNER of the claim is located 1963 feet North and 3946 feet West from the Southwest Corner of Section 21, T18S, R16E, Gila & Salt River Meridian, Pima County, Arizona.

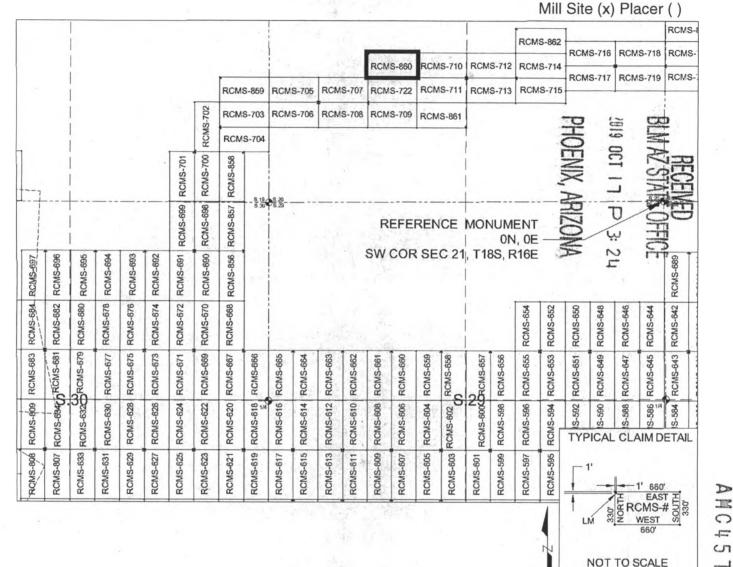
The undersigned, as agent for and on behalf of the locator, claims the ground as described above and as set forth on the attached claim map. This mill site claim is not intended to encroach on any private fee property or federal land that is not open for location. This mill site claim has been located for the purpose of appropriating nonmineral land (if any) that may lie within the boundaries of the underlying lode claim(s). This mill site claim is not intended as an abandonment of the underlying lode claim(s).

2312 day of September DATED AND POSTED on the ground this

AGENT: Darling Geomatics



MILL SITE MAP




#### SCALE 1" = 1320 ft.

D

IK 0 5

- 1. The above map depicts the RCMS-860 mill site claim, which is located in Section(s) 20, Township 18 SOUTH. Range 16 EAST, Gila & Salt River Meridian, Pima County, Arizona.
- 2. The type of corner and location monuments used are as follows: 2"X2"X5' WOOD POSTS.
- 3. The NORTHWEST CORNER of the claim is located 1963 feet North and 3946 feet West from the Southwest Corner of Section 21, T18S, R16E, Gila & Salt River Meridian, Pima County, Arizona. The bearings of side lines are EAST and WEST and the bearings of the end lines are NORTH and SOUTH. Distances in feet between claim corners are 330 feet for end lines and 660 for side lines.

Suite 1065



The general course of this claim is EAST TO WEST and it is situated in the Rosemont Mining District in Pima County, Arizona. This claim is 660 feet in length and 330 feet in width, comprising approximately 5 acres. This claim is marked by five monuments, one at each corner and one at the location monument of each claim.

The location monument on which this notice is posted is situated within:

Section 20, Township 18 SOUTH, Range 16 EAST, Gila & Salt River Meridian, Pima County, Arizona and this claim encompasses portions of the following quarter section(s): THE SW 1/4 OF SECTION 20 & THE SE 1/4 OF SECTION 20, T18S, R16E, Gila & Salt River Meridian, Pima County, Arizona.

The location monument is set inside the SOUTHEAST corner of the claim, approximately 1 foot WEST of the EAST line of the claim and 1 foot NORTH of the SOUTH line of the claim.

The locality of this claim with reference to some natural object or permanent monument and additional information (if any) concerning its locality are as follows:

The SOUTHEAST CORNER of the claim is located 973 feet North and 2626 feet West from the Southwest Corner of Section 21, T18S, R16E, Gila & Salt River Meridian, Pima County, Arizona.

The undersigned, as agent for and on behalf of the locator, claims the ground as described above and as set forth on the attached claim map. This mill site claim is not intended to encroach on any private fee property or federal land that is not open for location. This mill site claim has been located for the purpose of appropriating nonmineral land (if any) that may lie within the boundaries of the underlying lode claim(s). This mill site claim is not intended as an abandonment of the underlying lode claim(s).

DATED AND POSTED on the ground this \_23 th day of September

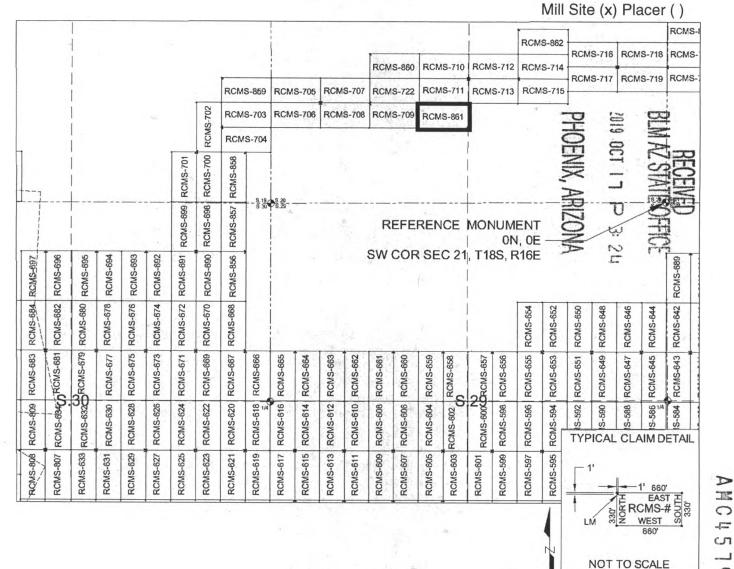
ENT: Darling Geomatics

0

5

G \_

MILL SITE MAP



SCALE 1" = 1320 ft.

THE

0

- 1. The above map depicts the RCMS-861 mill site claim, which is located in Section(s) 20, Township 18 SOUTH, Range 16 EAST, Gila & Salt River Meridian, Pima County, Arizona.
- 2. The type of corner and location monuments used are as follows: 2"X2"X5' WOOD POSTS.
- 3. The SOUTHEAST CORNER of the claim is located 973 feet North and 2626 feet West from the Southwest Corner of Section 21, T18S, R16E, Gila & Salt River Meridian, Pima County, Arizona. The bearings of side lines are EAST and WEST and the bearings of the end lines are NORTH and SOUTH. Distances in feet between claim corners are 330 feet for end lines and 660 for side lines.





#### LOCATION NOTICE FOR MILL SITE CLAIM

NOTICE IS HEREBY GIVEN that the RCMS-862 mill site claim

has been located by:

Rosemont Copper Company 5255 East Williams Circle Suite 1065 Tucson, Arizona 85711

	0	3	00
BLM	5	1019	
Date	Ĕ	00	RIP
Stamp			SE
	1	_	N
	ARIZ	υ	<b>B</b> B
	0	ني	
		24	$\leq 2$

D

The general course of this claim is <u>WEST TO EAST</u> and it is situated in the Rosemont Mining District in <u>Pima</u> County, Arizona. This claim is <u>660</u> feet in length and <u>330</u> feet in width, comprising approximately 5 acres. This claim is marked by five monuments, one at each corner and one at the location monument of each claim.

The location monument on which this notice is posted is situated within:

Section <u>20</u>, Township <u>18 SOUTH</u>, Range <u>16 EAST</u>, Gila & Salt River Meridian, Pima County, Arizona and this claim encompasses portions of the following quarter section(s): <u>THE SE 1/4 OF SECTION 20, T18S, R16E</u>, Gila & Salt River Meridian, Pima County, Arizona.

The location monument is set inside the <u>NORTHWEST</u> corner of the claim, approximately 1 foot <u>EAST</u> of the <u>WEST</u> line of the claim and 1 foot <u>SOUTH</u> of the <u>NORTH</u> line of the claim.

The locality of this claim with reference to some natural object or permanent monument and additional information (if any) concerning its locality are as follows:

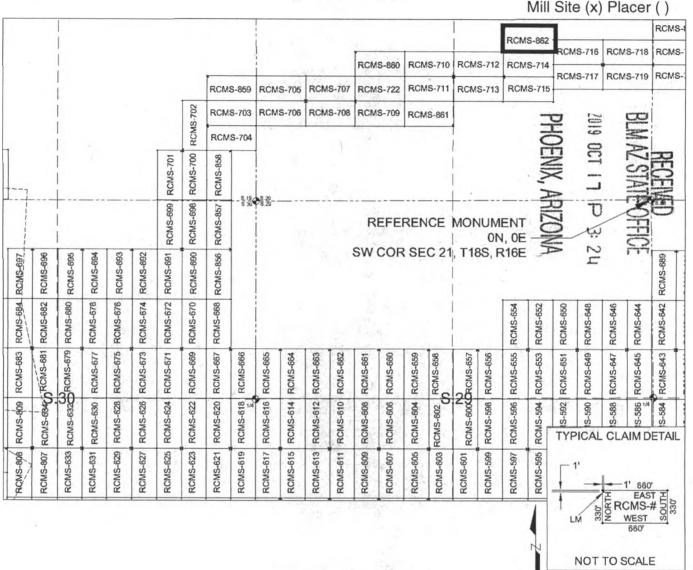
The NORTHWEST CORNER of the claim is located 2293 feet North and 1966 feet West from the Southwest Corner of Section 21, T18S, R16E, Gila & Salt River Meridian, Pima County, Arizona.

The undersigned, as agent for and on behalf of the locator, claims the ground as described above and as set forth on the attached claim map. This mill site claim is not intended to encroach on any private fee property or federal land that is not open for location. This mill site claim has been located for the purpose of appropriating nonmineral land (if any) that may lie within the boundaries of the underlying lode claim(s). This mill site claim is not intended as an abandonment of the underlying lode claim(s).

DATED AND POSTED on the ground this \_23 rd day of September, 2019.

AGENT: Darling Geomatics

#### MILL SITE MAP



SCALE 1" = 1320 ft.

- 1. The above map depicts the <u>RCMS-862</u> mill site claim, which is located in Section(s) <u>20</u>, Township <u>18 SOUTH</u>, Range <u>16 EAST</u>, Gila & Salt River Meridian, Pima County, Arizona.
- 2. The type of corner and location monuments used are as follows: <u>2"X2"X5' WOOD POSTS</u>.
- 3. <u>The NORTHWEST CORNER of the claim is located 2293 feet North and 1966 feet West from the Southwest</u> <u>Corner of Section 21, T18S, R16E, Gila & Salt River Meridian, Pima County, Arizona</u>. The bearings of side lines are <u>EAST</u> and <u>WEST</u> and the bearings of the end lines are <u>NORTH</u> and <u>SOUTH</u>. Distances in feet between claim corners are 330 feet for end lines and 660 for side lines.

AMC457979



OCATION NOTICE FOR MILL SITE CLAIM			*
NOTICE IS HEREBY GIVEN that the <u>RCMS-863</u> mill site claim	BLM Date	PHOEN	Sant I I . Mars
has been located by:	Stamp	× -	~
Rosemont Copper Company 5255 East Williams Circle Suite 1065 Tucson, Arizona 85711		ARIZONA	The CLIPPING

The general course of this claim is WEST TO EAST and it is situated in the Rosemont Mining District in Pima County, Arizona. This claim is 660 feet in length and 330 feet in width, comprising approximately 5 acres. This claim is marked by five monuments, one at each corner and one at the location monument of each claim.

The location monument on which this notice is posted is situated within:

Section 21, Township 18 SOUTH, Range 16 EAST, Gila & Salt River Meridian, Pima County, Arizona and this claim encompasses portions of the following quarter section(s): THE SE 1/4 OF SECTION 20 & THE SW 1/4 OF SECTION 21, T18S, R16E, Gila & Salt River Meridian, Pima County, Arizona.

The location monument is set inside the NORTHWEST corner of the claim, approximately 1 foot EAST of the WEST line of the claim and 1 foot SOUTH of the NORTH line of the claim.

The locality of this claim with reference to some natural object or permanent monument and additional information (if any) concerning its locality are as follows:

The NORTHWEST CORNER of the claim is located 2458 feet North and 14 feet East from the Southwest Corner of Section 21, T18S, R16E, Gila & Salt River Meridian, Pima County, Arizona.

The undersigned, as agent for and on behalf of the locator, claims the ground as described above and as set forth on the attached claim map. This mill site claim is not intended to encroach on any private fee property or federal land that is not open for location. This mill site claim has been located for the purpose of appropriating nonmineral land (if any) that may lie within the boundaries of the underlying lode claim(s). This mill site claim is not intended as an abandonment of the underlying lode claim(s).

23rd day of September DATED AND POSTED on the ground this 2019.

ENT: Darling Geomatics

300

0

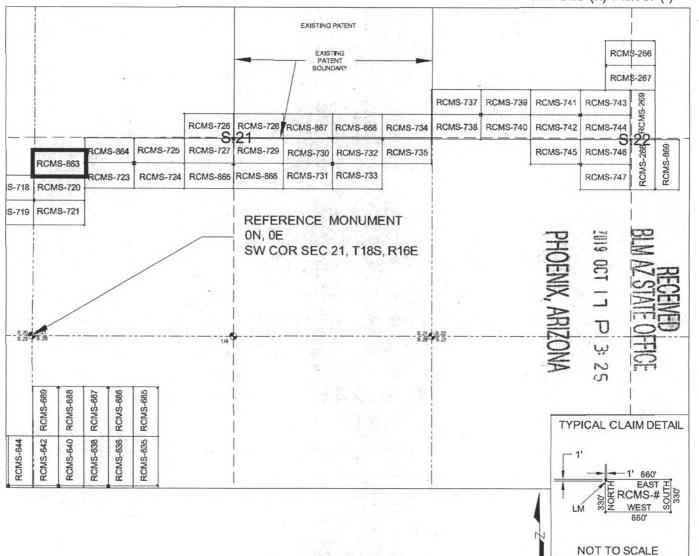
5 S

> 1 0



MILL SITE MAP

Mill Site (x) Placer ()



#### SCALE 1" = 1320 ft.

- 1. The above map depicts the <u>RCMS-863</u> mill site claim, which is located in Section(s) <u>20 & 21</u>, Township <u>18 SOUTH</u>, Range <u>16 EAST</u>, Gila & Salt River Meridian, Pima County, Arizona.
- 2. The type of corner and location monuments used are as follows: <u>2"X2"X5' WOOD POSTS</u>.
- <u>The NORTHWEST CORNER of the claim is located 2458 feet North and 14 feet East from the Southwest</u> <u>Corner of Section 21, T18S, R16E, Gila & Salt River Meridian, Pima County, Arizona</u>. The bearings of side lines are <u>EAST</u> and <u>WEST</u> and the bearings of the end lines are <u>NORTH</u> and <u>SOUTH</u>. Distances in feet between claim corners are 330 feet for end lines and 660 for side lines.

MC457980

D





#### LOCATION NOTICE FOR MILL SITE CLAIM

NOTICE IS HEREBY GIVEN that the RCMS-864 mill site claim

has been located by:

Rosemont Copper Company 5255 East Williams Circle Suite 1065 Tucson, Arizona 85711

BLM		1	pp
Date	5	9	Sector State
Stamp	E	001	AR
	$\leq$		SE
	Þ	_	<b>N</b>
	RIZ	υ	GE
	0	w	H
	5	N	SA

AM

40

S

10

8

The general course of this claim is <u>EAST TO WEST</u> and it is situated in the Rosemont Mining District in <u>Pima</u> County, Arizona. This claim is <u>660</u> feet in length and <u>330</u> feet in width, comprising approximately 5 acres. This claim is marked by five monuments, one at each corner and one at the location monument of each claim.

The location monument on which this notice is posted is situated within:

Section <u>21</u>, Township <u>18 SOUTH</u>, Range <u>16 EAST</u>, Gila & Salt River Meridian, Pima County, Arizona and this claim encompasses portions of the following quarter section(s): <u>THE SW 1/4 OF SECTION 21, T18S, R16E</u>, Gila & Salt River Meridian, Pima County, Arizona.

The location monument is set inside the <u>SOUTHEAST</u> corner of the claim, approximately 1 foot <u>WEST</u> of the <u>EAST</u> line of the claim and 1 foot <u>NORTH</u> of the <u>SOUTH</u> line of the claim.

The locality of this claim with reference to some natural object or permanent monument and additional information (if any) concerning its locality are as follows:

The SOUTHEAST CORNER of the claim is located 2293 feet North and 1334 feet East from the Southwest Corner of Section 21, T18S, R16E, Gila & Salt River Meridian, Pima County, Arizona.

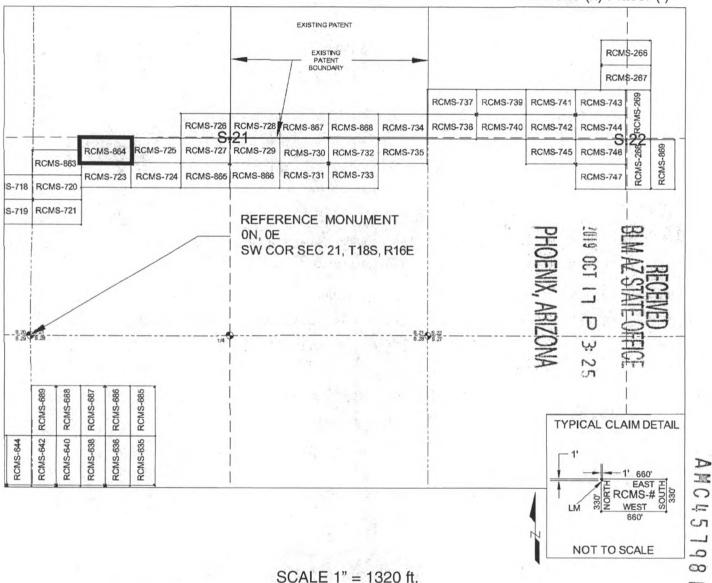
The undersigned, as agent for and on behalf of the locator, claims the ground as described above and as set forth on the attached claim map. This mill site claim is not intended to encroach on any private fee property or federal land that is not open for location. This mill site claim has been located for the purpose of appropriating nonmineral land (if any) that may lie within the boundaries of the underlying lode claim(s). This mill site claim is not intended as an abandonment of the underlying lode claim(s).

210th day of September DATED AND POSTED on the ground this 2019.

AGENT: Darling Geomatics

MILL SITE MAP

Mill Site (x) Placer ()



- 1. The above map depicts the <u>RCMS-864</u> mill site claim, which is located in Section(s) <u>21</u>, Township <u>18 SOUTH</u>, Range <u>16 EAST</u>, Gila & Salt River Meridian, Pima County, Arizona.
- 2. The type of corner and location monuments used are as follows: <u>2"X2"X5' WOOD POSTS</u>.
- 3. <u>The SOUTHEAST CORNER of the claim is located 2293 feet North and 1334 feet East from the Southwest</u> <u>Corner of Section 21, T18S, R16E, Gila & Salt River Meridian, Pima County, Arizona</u>. The bearings of side lines are <u>EAST</u> and <u>WEST</u> and the bearings of the end lines are <u>NORTH</u> and <u>SOUTH</u>. Distances in feet between claim corners are 330 feet for end lines and 660 for side lines.





#### LOCATION NOTICE FOR MILL SITE CLAIM

NOTICE IS HEREBY GIVEN that the RCMS-865 mill site claim

has been located by:

Rosemont Copper Company 5255 East Williams Circle Suite 1065 Tucson, Arizona 85711

BLM Date Stamp	PHOENIX, A	2019 OCT 17	RECEIV BLM AZ STATI
	RIZONA	P 3:25	EOFFICE

D

C

S

The general course of this claim is <u>EAST TO WEST</u> and it is situated in the Rosemont Mining District in <u>Pima</u> County, Arizona. This claim is <u>660</u> feet in length and <u>330</u> feet in width, comprising approximately 5 acres. This claim is marked by five monuments, one at each corner and one at the location monument of each claim.

The location monument on which this notice is posted is situated within:

Section <u>21</u>, Township <u>18 SOUTH</u>, Range <u>16 EAST</u>, Gila & Salt River Meridian, Pima County, Arizona and this claim encompasses portions of the following quarter section(s): <u>THE SW 1/4 OF SECTION 21, T18S, R16E</u>, Gila & Salt River Meridian, Pima County, Arizona.

The location monument is set inside the <u>NORTHEAST</u> corner of the claim, approximately 1 foot <u>WEST</u> of the <u>EAST</u> line of the claim and 1 foot <u>SOUTH</u> of the <u>NORTH</u> line of the claim.

The locality of this claim with reference to some natural object or permanent monument and additional information (if any) concerning its locality are as follows:

The NORTHEAST CORNER of the claim is located 2293 feet North and 2654 feet East from the Southwest Corner of Section 21, T18S, R16E, Gila & Salt River Meridian, Pima County, Arizona.

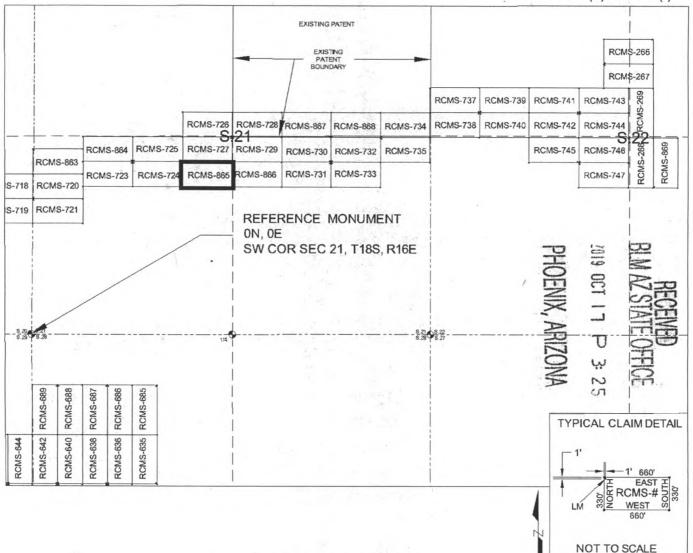
The undersigned, as agent for and on behalf of the locator, claims the ground as described above and as set forth on the attached claim map. This mill site claim is not intended to encroach on any private fee property or federal land that is not open for location. This mill site claim has been located for the purpose of appropriating nonmineral land (if any) that may lie within the boundaries of the underlying lode claim(s). This mill site claim is not intended as an abandonment of the underlying lode claim(s).

27th day of September DATED AND POSTED on the ground this

**ENT: Darling Geomatics** 



Mill Site (x) Placer ()



#### SCALE 1" = 1320 ft.

- 1. The above map depicts the <u>RCMS-865</u> mill site claim, which is located in Section(s) <u>21</u>, Township <u>18 SOUTH</u>, Range <u>16 EAST</u>, Gila & Salt River Meridian, Pima County, Arizona.
- 2. The type of corner and location monuments used are as follows: <u>2"X2"X5' WOOD POSTS</u>.
- 3. <u>The NORTHEAST CORNER of the claim is located 2293 feet North and 2654 feet East from the Southwest Corner of Section 21, T18S, R16E, Gila & Salt River Meridian, Pima County, Arizona.</u> The bearings of side lines are <u>EAST</u> and <u>WEST</u> and the bearings of the end lines are <u>NORTH</u> and <u>SOUTH</u>. Distances in feet between claim corners are 330 feet for end lines and 660 for side lines.

D



## LOCATION NOTICE FOR MILL SITE CLAIM

NOTICE IS HEREBY GIVEN that the <u>RCMS-866</u> mill site claim

has been located by:

Rosemont Copper Company 5255 East Williams Circle Suite 1065 Tucson, Arizona 85711

BLM Date Stamp	PHOENIX, ARIZONA	2019 OCT 17 P 3: 2	RECEIVED BLM AZ STATE OFFICE
	- and	5	1-1-1

12

Ó

The general course of this claim is <u>WEST TO EAST</u> and it is situated in the Rosemont Mining District in <u>Pima</u> County, Arizona. This claim is <u>660</u> feet in length and <u>330</u> feet in width, comprising approximately 5 acres. This claim is marked by five monuments, one at each corner and one at the location monument of each claim.

The location monument on which this notice is posted is situated within:

Section <u>21</u>, Township <u>18 SOUTH</u>, Range <u>16 EAST</u>, Gila & Salt River Meridian, Pima County, Arizona and this claim encompasses portions of the following quarter section(s): <u>THE SW 1/4 OF SECTION 21 & THE SE 1/4 OF SECTION</u> <u>21 , T18S, R16E</u>, Gila & Salt River Meridian, Pima County, Arizona.

The location monument is set inside the <u>NORTHWEST</u> corner of the claim, approximately 1 foot <u>EAST</u> of the <u>WEST</u> line of the claim and 1 foot <u>SOUTH</u> of the <u>NORTH</u> line of the claim.

The locality of this claim with reference to some natural object or permanent monument and additional information (if any) concerning its locality are as follows:

The NORTHWEST CORNER of the claim is located 2293 feet North and 2654 feet East from the Southwest Corner of Section 21, T18S, R16E, Gila & Salt River Meridian, Pima County, Arizona.

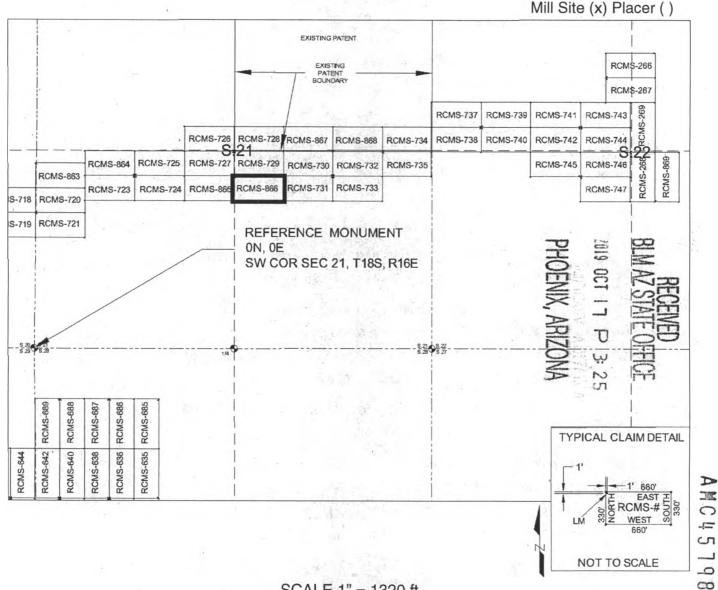
The undersigned, as agent for and on behalf of the locator, claims the ground as described above and as set forth on the attached claim map. This mill site claim is not intended to encroach on any private fee property or federal land that is not open for location. This mill site claim has been located for the purpose of appropriating nonmineral land (if any) that may lie within the boundaries of the underlying lode claim(s). This mill site claim is not intended as an abandonment of the underlying lode claim(s).

DATED AND POSTED on the ground this \_27th day of <u>September</u>, 2019.

T: Darling Geomatics

•

MILL SITE MAP



#### SCALE 1" = 1320 ft.

w

- The above map depicts the <u>RCMS-866</u> mill site claim, which is located in Section(s) <u>21</u>, Township <u>18 SOUTH</u>, Range <u>16 EAST</u>, Gila & Salt River Meridian, Pima County, Arizona.
- 2. The type of corner and location monuments used are as follows: <u>2"X2"X5' WOOD POSTS</u>.
- 3. <u>The NORTHWEST CORNER of the claim is located 2293 feet North and 2654 feet East from the Southwest Corner of Section 21, T18S, R16E, Gila & Salt River Meridian, Pima County, Arizona.</u> The bearings of side lines are <u>EAST</u> and <u>WEST</u> and the bearings of the end lines are <u>NORTH</u> and <u>SOUTH</u>. Distances in feet between claim corners are 330 feet for end lines and 660 for side lines.



#### LOCATION NOTICE FOR MILL SITE CLAIM

NOTICE IS HEREBY GIVEN that the RCMS-867 mill site claim

has been located by:

Rosemont Copper Company 5255 East Williams Circle Suite 1065 Tucson, Arizona 85711

무	2019	BUN
R	39	RE
N	-	SB
( P	_	NE
RIZ	σ	<u>S</u> e
0	w	世
5	N	m
	PHOENIX, ARIZONA	IT I IIX, AF

10

S

0

8

The general course of this claim is <u>EAST TO WEST</u> and it is situated in the Rosemont Mining District in <u>Pima</u> County, Arizona. This claim is <u>660</u> feet in length and <u>330</u> feet in width, comprising approximately 5 acres. This claim is marked by five monuments, one at each corner and one at the location monument of each claim.

The location monument on which this notice is posted is situated within:

Section <u>21</u>, Township <u>18 SOUTH</u>, Range <u>16 EAST</u>, Gila & Salt River Meridian, Pima County, Arizona and this claim encompasses portions of the following quarter section(s): <u>THE SE 1/4 OF SECTION 21 & THE NE 1/4 OF SECTION</u> <u>21, T18S, R16E</u>, Gila & Salt River Meridian, Pima County, Arizona.

The location monument is set inside the <u>SOUTHEAST</u> corner of the claim, approximately 1 foot <u>WEST</u> of the <u>EAST</u> line of the claim and 1 foot <u>NORTH</u> of the <u>SOUTH</u> line of the claim.

The locality of this claim with reference to some natural object or permanent monument and additional information (if any) concerning its locality are as follows:

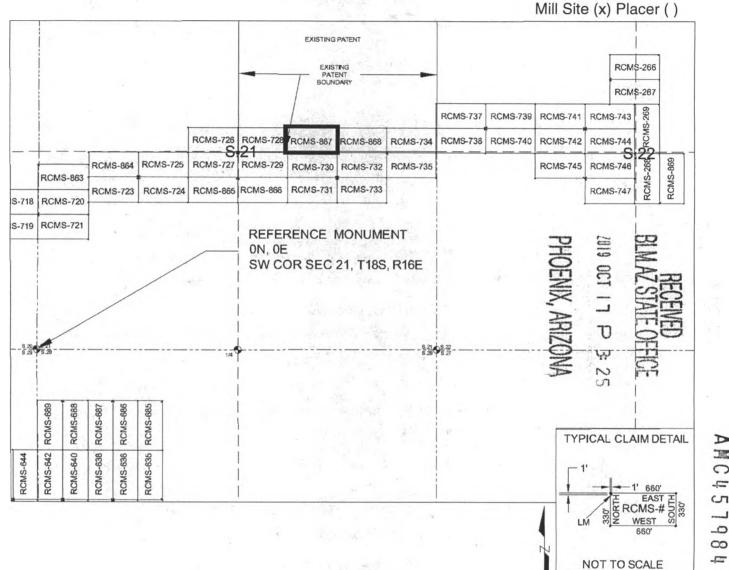
The SOUTHEAST CORNER of the claim is located 2623 feet North and 3974 feet East from the Southwest Corner of Section 21, T18S, R16E, Gila & Salt River Meridian, Pima County, Arizona.

The undersigned, as agent for and on behalf of the locator, claims the ground as described above and as set forth on the attached claim map. This mill site claim is not intended to encroach on any private fee property or federal land that is not open for location. This mill site claim has been located for the purpose of appropriating nonmineral land (if any) that may lie within the boundaries of the underlying lode claim(s). This mill site claim is not intended as an abandonment of the underlying lode claim(s).

DATED AND POSTED on the ground this \_28th day of September 2019.

Darling Geomatics

MILL SITE MAP



#### SCALE 1" = 1320 ft.

Tak

0 5

S

\_\_\_\_

0

- 1. The above map depicts the RCMS-867 mill site claim, which is located in Section(s) 21, Township 18 SOUTH, Range 16 EAST, Gila & Salt River Meridian, Pima County, Arizona.
- 2. The type of corner and location monuments used are as follows: 2"X2"X5' WOOD POSTS.
- 3. The SOUTHEAST CORNER of the claim is located 2623 feet North and 3974 feet East from the Southwest Corner of Section 21, T18S, R16E, Gila & Salt River Meridian, Pima County, Arizona. The bearings of side lines are EAST and WEST and the bearings of the end lines are NORTH and SOUTH. Distances in feet between claim corners are 330 feet for end lines and 660 for side lines.





#### LOCATION NOTICE FOR MILL SITE CLAIM

NOTICE IS HEREBY GIVEN that the RCMS-868 mill site claim

has been located by:

Rosemont Copper Company 5255 East Williams Circle Suite 1065 Tucson, Arizona 85711

BLM Date Stamp	PHOENIX, ARIZON	2019 OCT IT P 3	RECEIVED BLM AZ STATE OFFI	
	VA	25	R	

TO

N C

5

The general course of this claim is <u>WEST TO EAST</u> and it is situated in the Rosemont Mining District in <u>Pima</u> County, Arizona. This claim is <u>660</u> feet in length and <u>330</u> feet in width, comprising approximately 5 acres. This claim is marked by five monuments, one at each corner and one at the location monument of each claim.

The location monument on which this notice is posted is situated within:

Section <u>21</u>, Township <u>18 SOUTH</u>, Range <u>16 EAST</u>, Gila & Salt River Meridian, Pima County, Arizona and this claim encompasses portions of the following quarter section(s): <u>THE SE 1/4 OF SECTION 21 & THE NE 1/4 OF SECTION</u> <u>21, T18S, R16E</u>, Gila & Salt River Meridian, Pima County, Arizona.

The location monument is set inside the <u>SOUTHWEST</u> corner of the claim, approximately 1 foot <u>EAST</u> of the <u>WEST</u> line of the claim and 1 foot <u>NORTH</u> of the <u>SOUTH</u> line of the claim.

The locality of this claim with reference to some natural object or permanent monument and additional information (if any) concerning its locality are as follows:

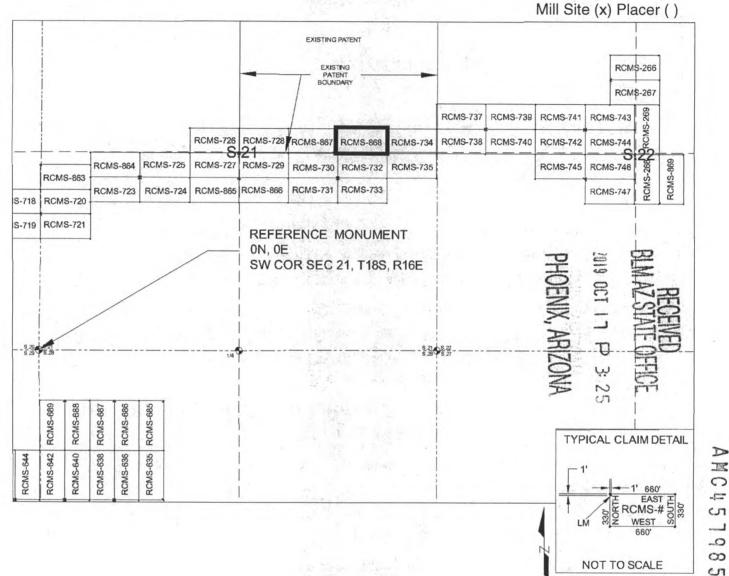
The SOUTHWEST CORNER of the claim is located 2623 feet North and 3974 feet East from the Southwest Corner of \_\_\_\_\_\_ Section 21, T18S, R16E, Gila & Salt River Meridian, Pima County, Arizona.

The undersigned, as agent for and on behalf of the locator, claims the ground as described above and as set forth on the attached claim map. This mill site claim is not intended to encroach on any private fee property or federal land that is not open for location. This mill site claim has been located for the purpose of appropriating nonmineral land (if any) that may lie within the boundaries of the underlying lode claim(s). This mill site claim is not intended as an abandonment of the underlying lode claim(s).

DATED AND POSTED on the ground this \_28th day of September AGENT: Darling Geomatics



MILL SITE MAP



SCALE 1" = 1320 ft.

- 1. The above map depicts the <u>RCMS-868</u> mill site claim, which is located in Section(s) <u>21</u>, Township <u>18 SOUTH</u>, Range <u>16 EAST</u>, Gila & Salt River Meridian, Pima County, Arizona.
- 2. The type of corner and location monuments used are as follows: <u>2"X2"X5' WOOD POSTS</u>.
- 3. <u>The SOUTHWEST CORNER of the claim is located 2623 feet North and 3974 feet East from the Southwest</u> <u>Corner of Section 21, T18S, R16E, Gila & Salt River Meridian, Pima County, Arizona</u>. The bearings of side lines are <u>EAST</u> and <u>WEST</u> and the bearings of the end lines are <u>NORTH</u> and <u>SOUTH</u>. Distances in feet between claim corners are 330 feet for end lines and 660 for side lines.





#### LOCATION NOTICE FOR MILL SITE CLAIM

NOTICE IS HEREBY GIVEN that the RCMS-869 mill site claim

has been located by:

Rosemont Copper Company 5255 East Williams Circle Suite 1065 Tucson, Arizona 85711

	공	919	K
BLM	Ě	OCT	RB
Date	2		SB
Stamp		_	NU
	ARIZ	σ	E E E
	0	ų	H
	A	3:25	R

D

N C

545

1

The general course of this claim is <u>SOUTH TO NORTH</u> and it is situated in the Rosemont Mining District in <u>Pima</u> County, Arizona. This claim is <u>660</u> feet in length and <u>330</u> feet in width, comprising approximately 5 acres. This claim is marked by five monuments, one at each corner and one at the location monument of each claim.

The location monument on which this notice is posted is situated within:

Section <u>22</u>, Township <u>18 SOUTH</u>, Range <u>16 EAST</u>, Gila & Salt River Meridian, Pima County, Arizona and this claim encompasses portions of the following quarter section(s): <u>THE SE 1/4 OF SECTION 22, T18S, R16E</u>, Gila & Salt River Meridian, Pima County, Arizona.

The location monument is set inside the <u>SOUTHWEST</u> corner of the claim, approximately 1 foot <u>EAST</u> of the <u>WEST</u> line of the claim and 1 foot <u>NORTH</u> of the <u>SOUTH</u> line of the claim.

The locality of this claim with reference to some natural object or permanent monument and additional information (if any) concerning its locality are as follows:

The SOUTHWEST CORNER of the claim is located 1963 feet North and 8264 feet East from the Southwest Corner of Section 21, T18S, R16E, Gila & Salt River Meridian, Pima County, Arizona.

The undersigned, as agent for and on behalf of the locator, claims the ground as described above and as set forth on the attached claim map. This mill site claim is not intended to encroach on any private fee property or federal land that is not open for location. This mill site claim has been located for the purpose of appropriating nonmineral land (if any) that may lie within the boundaries of the underlying lode claim(s). This mill site claim is not intended as an abandonment of the underlying lode claim(s).

DATED AND POSTED on the ground this <u>30<sup>Th</sup></u> day of <u>September</u>, 2019.

**NT: Darling Geomatics** 





### **MILL SITE MAP**

Mill Site (x) Placer ()

D

THE

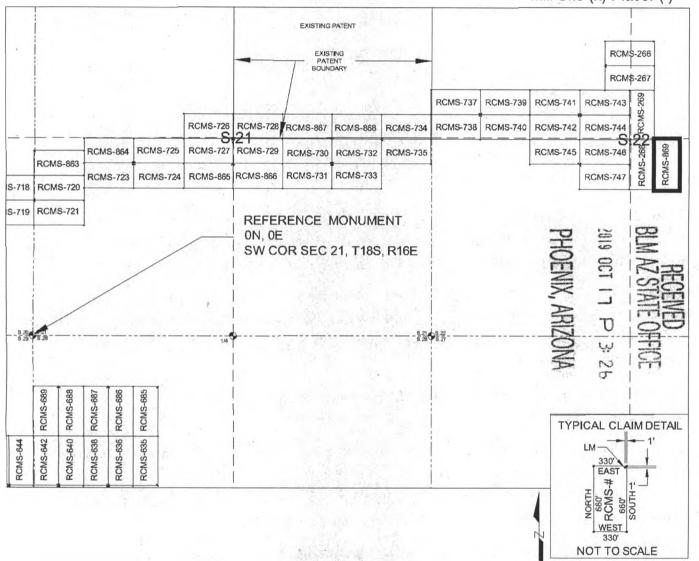
0

5

\_

8 0

5



#### SCALE 1" = 1320 ft.

- 1. The above map depicts the <u>RCMS-869</u> mill site claim, which is located in Section(s) <u>22</u>, Township <u>18 SOUTH</u>, Range <u>16 EAST</u>, Gila & Salt River Meridian, Pima County, Arizona.
- 2. The type of corner and location monuments used are as follows: <u>2"X2"X5' WOOD POSTS</u>.
- 3. <u>The SOUTHWEST CORNER of the claim is located 1963 feet North and 8264 feet East from the Southwest</u> <u>Corner of Section 21, T18S, R16E, Gila & Salt River Meridian, Pima County, Arizona</u>. The bearings of side lines are <u>NORTH</u> and <u>SOUTH</u> and the bearings of the end lines are <u>EAST</u> and <u>WEST</u>. Distances in feet between claim corners are 330 feet for end lines and 660 for side lines.





#### LOCATION NOTICE FOR MILL SITE CLAIM

NOTICE IS HEREBY GIVEN that the RCMS-870 mill site claim

has been located by:

Rosemont Copper Company 5255 East Williams Circle Suite 1065 Tucson, Arizona 85711

	동	2019 OCT	5
BLM Date	B	OCT	NB
	$\geq$		SE
Stamp	T		20
	P	σ	四四
	8		Ť
		5	25
	and the second	5	1.1.1

D

3

5

The general course of this claim is <u>EAST TO WEST</u> and it is situated in the Rosemont Mining District in <u>Pima</u> County, Arizona. This claim is <u>660</u> feet in length and <u>330</u> feet in width, comprising approximately 5 acres. This claim is marked by five monuments, one at each corner and one at the location monument of each claim.

The location monument on which this notice is posted is situated within:

Section <u>24</u>, Township <u>18 SOUTH</u>, Range <u>15 EAST</u>, Gila & Salt River Meridian, Pima County, Arizona and this claim encompasses portions of the following quarter section(s): <u>THE SE 1/4 OF SECTION 24, T18S, R15E</u>, Gila & Salt River Meridian, Pima County, Arizona.

The location monument is set inside the <u>NORTHEAST</u> corner of the claim, approximately 1 foot <u>WEST</u> of the <u>EAST</u> line of the claim and 165 foot <u>SOUTH</u> of the <u>NORTH</u> line of the claim.

The locality of this claim with reference to some natural object or permanent monument and additional information (if any) concerning its locality are as follows:

The NORTHEAST CORNER of the claim is located 2654 feet North and 6272 feet West from the Southwest Corner of <u>Section 20, T18S, R16E</u>, Gila & Salt River Meridian, Pima County, Arizona.

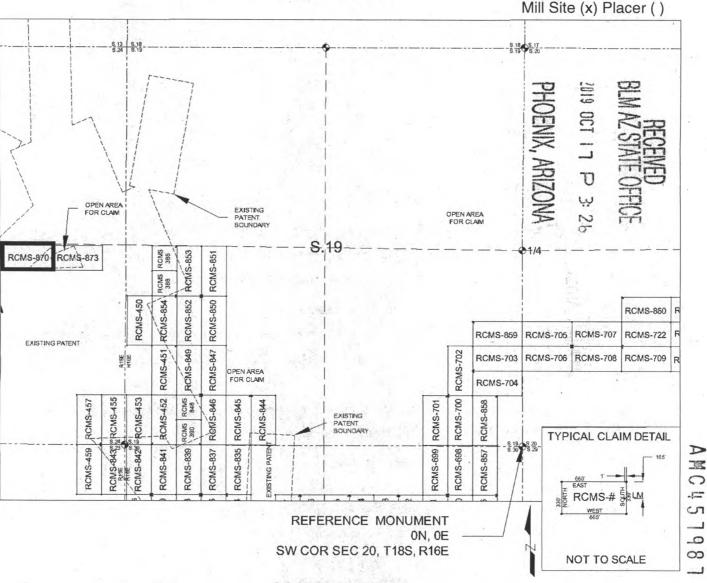
The undersigned, as agent for and on behalf of the locator, claims the ground as described above and as set forth on the attached claim map. This mill site claim is not intended to encroach on any private fee property or federal land that is not open for location. This mill site claim has been located for the purpose of appropriating nonmineral land (if any) that may lie within the boundaries of the underlying lode claim(s). This mill site claim is not intended as an abandonment of the underlying lode claim(s).

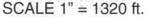
DATED AND POSTED on the ground this \_\_\_\_\_ day of \_\_\_\_\_\_ day of \_\_\_\_\_\_\_, 2019.

GENT: Darling Geomatics

When Filed Return To: Rosemont Copper Company 5255 East Williams Circle Suite 1065 Tucson, Arizona 85711

MILL SITE MAP





- 1. The above map depicts the <u>RCMS-870</u> mill site claim, which is located in Section(s) <u>24</u>, Township <u>18 SOUTH</u>, Range <u>15 EAST</u>, Gila & Salt River Meridian, Pima County, Arizona.
- 2. The type of corner and location monuments used are as follows: <u>2"X2"X5' WOOD POSTS</u>.
- 3. <u>The NORTHEAST CORNER of the claim is located 2654 feet North and 6272 feet West from the Southwest</u> <u>Corner of Section 20, T18S, R16E, Gila & Salt River Meridian, Pima County, Arizona</u>. The bearings of side lines are <u>EAST</u> and <u>WEST</u> and the bearings of the end lines are <u>NORTH</u> and <u>SOUTH</u>. Distances in feet between claim corners are 330 feet for end lines and 660 for side lines.

When Filed Return To: Rosemont Copper Company 5255 East Williams Circle Suite 1065 Tucson, Arizona 85711



# LOCATION NOTICE FOR MILL SITE CLAIM

NOTICE IS HEREBY GIVEN that the RCMS-873 mill site claim

has been located by:

Rosemont Copper Company 5255 East Williams Circle Suite 1065 Tucson, Arizona 85711

Stamp X, ARIZONA 26	BLM Date Stamp	PHOENIX, ARIZONA	-	RECEIVED BLM AZ STATE OFFICE
---------------------	----------------------	------------------	---	---------------------------------

D

NC NC

5

S

00

The general course of this claim is <u>WEST TO EAST</u> and it is situated in the Rosemont Mining District in <u>Pima</u> County, Arizona. This claim is <u>660</u> feet in length and <u>330</u> feet in width, comprising approximately 5 acres. This claim is marked by five monuments, one at each corner and one at the location monument of each claim.

The location monument on which this notice is posted is situated within:

Section <u>24</u>, Township <u>18 SOUTH</u>, Range <u>15 EAST</u>, Gila & Salt River Meridian, Pima County, Arizona and this claim encompasses portions of the following quarter section(s): <u>THE SE 1/4 OF SECTION 24, T18S, R15E</u>, Gila & Salt River Meridian, Pima County, Arizona.

The location monument is set inside the <u>NORTHWEST</u> corner of the claim, approximately 1 foot <u>EAST</u> of the <u>WEST</u> line of the claim and 165 foot <u>SOUTH</u> of the <u>NORTH</u> line of the claim.

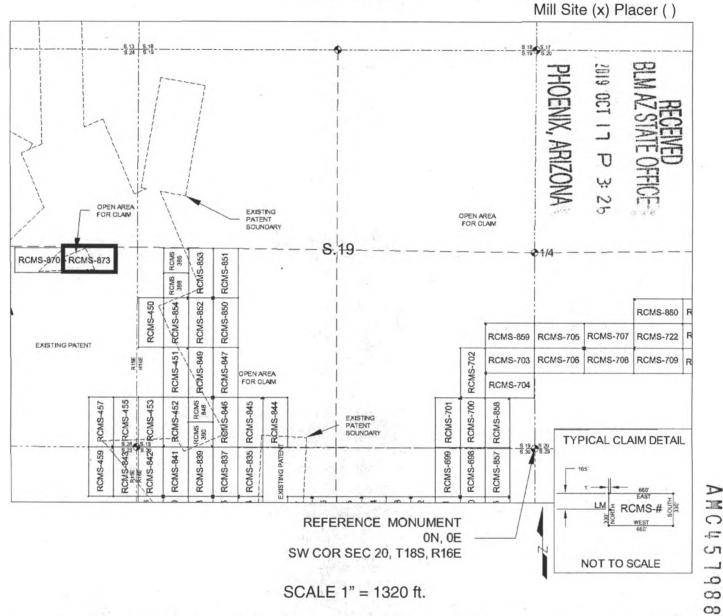
The locality of this claim with reference to some natural object or permanent monument and additional information (if any) concerning its locality are as follows:

The undersigned, as agent for and on behalf of the locator, claims the ground as described above and as set forth on the attached claim map. This mill site claim is not intended to encroach on any private fee property or federal land that is not open for location. This mill site claim has been located for the purpose of appropriating nonmineral land (if any) that may lie within the boundaries of the underlying lode claim(s). This mill site claim is not intended as an abandonment of the underlying lode claim(s).

day of October DATED AND POSTED on the ground this AGENT: Darling Geometics

When Filed Return To: Rosemont Copper Company 5255 East Williams Circle Suite 1065 Tucson, Arizona 85711

MILL SITE MAP



- 1. The above map depicts the <u>RCMS-873</u> mill site claim, which is located in Section(s) <u>24</u>, Township <u>18 SOUTH</u>, Range <u>15 EAST</u>, Gila & Salt River Meridian, Pima County, Arizona.
- 2. The type of corner and location monuments used are as follows: <u>2"X2"X5' WOOD POSTS</u>.
- 3. <u>The NORTHWEST CORNER of the claim is located 2654 feet North and 6272 feet West from the Southwest Corner of Section 20, T18S, R16E, Gila & Salt River Meridian, Pima County, Arizona.</u> The bearings of side lines are <u>EAST</u> and <u>WEST</u> and the bearings of the end lines are <u>NORTH</u> and <u>SOUTH</u>. Distances in feet between claim corners are 330 feet for end lines and 660 for side lines.

#### DEPARTMENT OF THE INTERIOR BUREAU OF LAND MANAGEMENT Case Recordation Geographic Report with Land

Disposition is equal to AUTHORIZED , CANCELLED , EXPIRED , PENDING , REJECTED , RELINQUISHED , WITHDRAWN

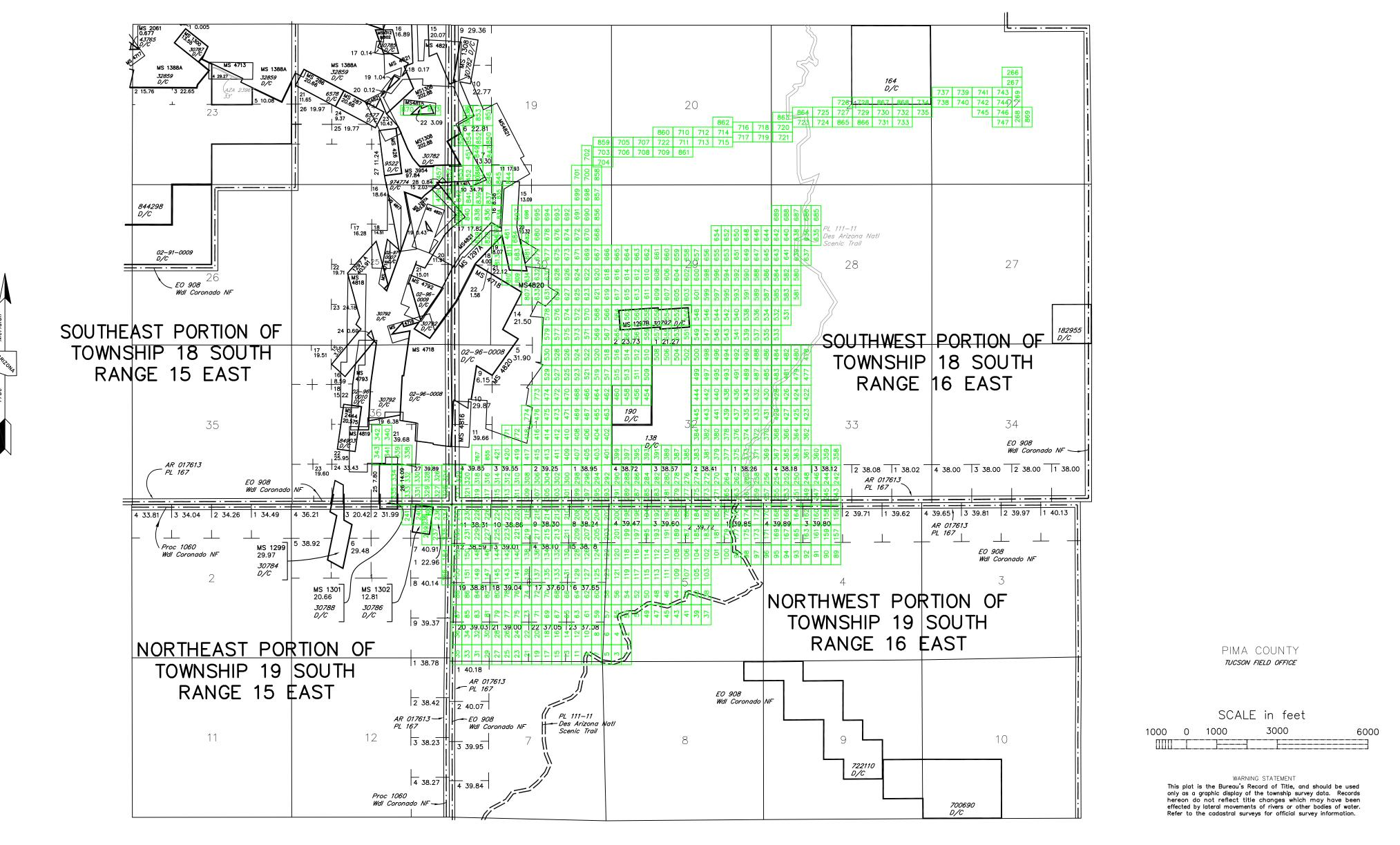
and Meridian Township Range Section is equal to 14 0180S 0150E 024 , 14 0180S 0150E 025 , 14 0180S 0150E 036 , 14 0180S 0160E 019 , 14 0180S 0160E 020 , 14 0180S 0160E 021 , 14 0180S 0160E 022 , 14 0180S 0160E 028 , 14 0180S 0160E 029 , 14 0180S 0160E 030 , 14 0180S 0160E 031 , 14 0180S 0160E 032 , 14 0180S 0160E 033 , 14 0190S 0150E 001 , 14 0190S 0160E 004 , 14 0190S 0160E 005 , 14 0190S 0160E 006 , 14 0190S 0160E 007 , 14 0190S 0160E 008

and Admin State is equal to AZ

#### DEPARTMENT OF THE INTERIOR BUREAU OF LAND MANAGEMENT Case Recordation Geographic Report with Land

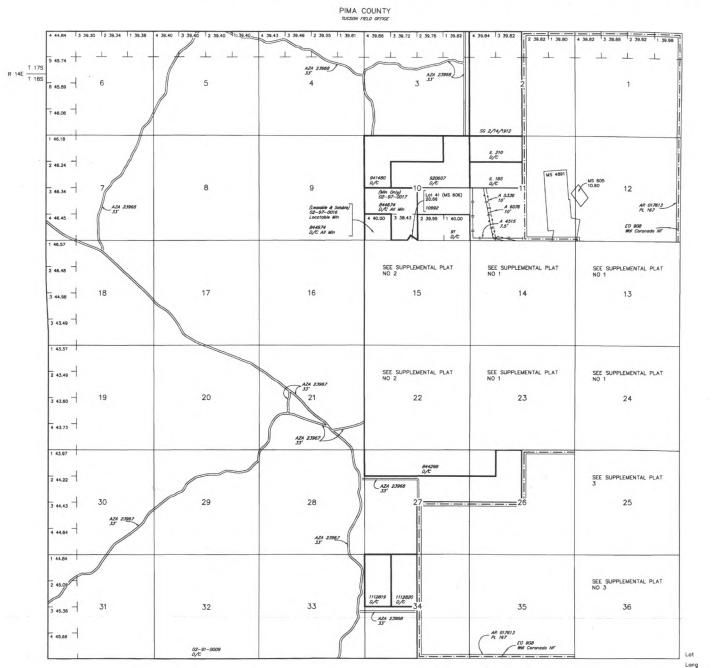
Admin State: Geo State:	AZ AZ											
erial Number	Total Case Acres:	Casetype	Case Disp	Mer	Тwp	Rng	Sec	Sur Type	Sur Nr	Suf	Subdivision	Act Pend
ZA 026477	11.043	386202	AUTHORIZED	14	01805	0150E	025	MS	4716	01	SWNE,NWSE;	
ZA 026478	287.409		AUTHORIZED					MS	4718	01	S2SE;	
ZA 026479	18.001	386202	AUTHORIZED					MS	4792	1		
ZA 026481	30.857	386202	AUTHORIZED					MS	4793	01		
erial Number	Total Case Acres:	Casetype	Case Disp	Mer	Twp	Rng	Sec	Sur Type	Sur Nr	Suf	Subdivision	Act Pend
ZA 026478	287.409	386202	AUTHORIZED	14	01805	0150E	036	MS	4718	01	NE,NESE;	
ZA 026481	30.857	a second line of the second seco	AUTHORIZED				-	MS	4793	01		
erial Number	Total Case Acres:	Casetype	Case Disp	Mer	Тwp	Rng	Sec	Sur Type	Sur Nr	Suf	Subdivision	Act Pend
AZA 035149	1.000	835002	AUTHORIZED	14	01808	0160E	021	FF			PART W2;	
Serial Number	Total Case Acres:	Casetype	Case Disp	Mer	Тwp	Rng	Sec	Sur Type	Sur Nr	Suf	Subdivision	Act Pend
AZA 035149	E. S.	835002	AUTHORIZED	14	01805	0160E	028	FF			PART N2NW,SWNW, SW;	
Serial Number	Total Case Acres:	Casetype	Case Disp	Mer	Тмр	Rng	Sec	Sur Type	Sur Nr	Suf	Subdivision	Act Pend
AZA 026478	287.409	386202	AUTHORIZED	14	01805	0160E	030	MS	4718	01	SWNW,SW;	1910 2 C200 3 C40 4 2 00
Serial Number	Total Case Acres:	Casetype	Case Disp	Mer	Тwp	Rng	Sec	Sur Type	Sur Nr	Suf	Subdivision	Act Pend
AZA 026478	287.409	386202	AUTHORIZED	14	01805	0160E	031	MS	4718	01	SWNW;	
erial Number	Total Case	Casetype	Case Disp	Mer	Тwp	Rng	Sec	Sur Type	Sur Nr	Suf	Subdivision	Act Pend
	Acres:	025002	AUTHORIZED	14	0180S	0160E	000	FF			DADTI OT 4	
AZA 035149	1.000	835002	AUTHORIZED	14	01805	UTODE	032	FF			PART LOT 1; PART SENE,NESE;	
erial Number	Total Case	Casetype	Case Disp	Mer	Twp	Rng	Sec	Sur Type	Sur Nr	Suf	Subdivision	Act Pend
	Acres:			14				FF				
AZA 035149	1.000	835002	AUTHORIZED	14	01805	0160E	033	FF			PART N2NW,SWNW, NWSW;	
erial Number	Total Case Acres:	Casetype	Case Disp	Mər	Twp	Rng	Sec	Sur Type	Sur Nr	Suf	Subdivision	Act Pend
AZA 035149	1.000	835002	AUTHORIZED	14	0190S	0160E	005	FF			M&B	
erial Number	Total Case Acres:	Casetype	Case Disp	Mer	Twp	Rng	Sec	Sur Type	Sur Nr	Suf	Subdivision	Act Pend
AZA 035149	1.000	835002	AUTHORIZED	14	01905	0160E	006	FF			M&B	
erial Number	Total Case Acres:	Casetype	Case Disp	Mer	Тмр	Rng	Sec	Sur Type	Sur Nr	Suf	Subdivision	Act Pend
ZA 035149		835002	AUTHORIZED	14	01905	0160E	007	FF			M&B	
Serial Number	Total Case Acres:	Casetype	Case Disp	Mer	Twp	Rng	Sec	Sur Type	Sur Nr	Suf	Subdivision	Act Pend
AZA 035149		835002	AUTHORIZED	14	01905	0160E	008	FF		7.005-000-005-00-00-00-00-00-00-00-00-00-0	M&B	1000 100 100 100 100 100 100 100 100 10

PORTIONS OF TOWNSHIPS T18SR15E, T18SR16E, T19SR15E and T19SR16E, GILA AND SALT RIVER MERIDIAN, ARIZONA DISPLAY OF THE OVERLAY OF AMC 457217 - AMC 457988 ONTO BLM AZSO MTPs (Mill Site claims RCMS-1 thru RCMS-873)





# TOWNSHIP 18 SOUTH RANGE 15 EAST OF THE GILA AND SALT RIVER MERIDIAN, ARIZONA




STATUS OF PUBLIC DOMAIN LAND AND MINERAL TITLES

RESURVEY	_	ORIGINAL SURVEY					
TRACT NO	Ŧ	R	SEC	SUBDIVISION			
	_						
-	_	-					
-	-	-					
	-	-					
	-						
	-	-					

UNIDENTIFIED LANDS WITHORAMN FOR CLASSFICATIN MIRERALS, MALTER AND/OR OTHER PUBLIC PURPOSE REFER TO INDEX OF MISCELLANEOUS DOCUMENTS. MDS 681 NE 682 SE A 6274 R/W Power Transmission Line 10' Sec 22: Lot 4
REFER TO INDEX OF MISCELLANEOUS DOCUMENTS. MDS 681 NE 682 SE A 6274 R/W Power Transmission Line 10' Sec 22: Lot 4
WDS 681 NE 682 SE A 6274 R/W Power Transmission Line 10' Sec 22: Lot 4
682 SE A 6274 R/W Power Transmission Line 10' Sec 22: Lot 4
682 SE A 6274 R/W Power Transmission Line 10' Sec 22: Lot 4
A 6274 R/W Power Transmission Line 10' Sec 22: Lot 4
Sec 22: Lot 4
Sec 22: Lot 4

31'48'37"N

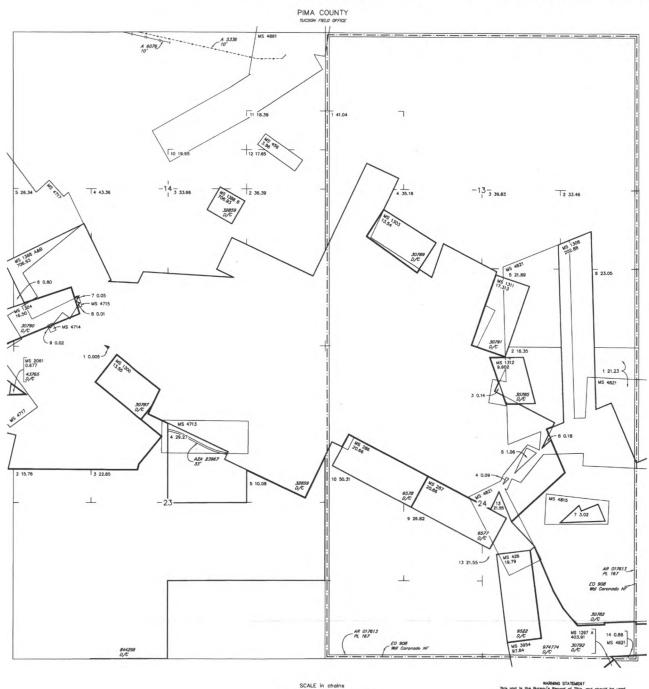
110'44'49"W



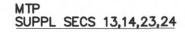
SCALE in chains

This plot is the Bureou's Record of Title, and should be used only de a graphic display of the temship survey data. Records heredo do not reflect title change which may have been effected by lateral movements of rivers or other bodies of water. Refer to the codostria surveys for official survey information.

# TOWNSHIP 18 SOUTH RANGE 15 EAST OF THE GILA AND SALT RIVER MERIDIAN, ARIZONA



STATUS OF PUBLIC DOMAIN LAND AND MINERAL TITLES



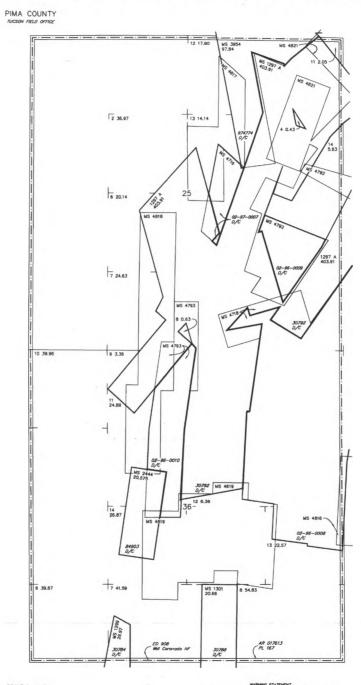


FOR ORDERS AFFECTIVE DISPOSIL DR USE OF UNDENTIFIED LANDS WITHOMAMI FOR CLASSIFICATION, MINERALS, MER AND/OR OTHER PUBLIC PURPOSES. REFER TO INDEX OF MISCELLANEOUS DOCUMENTS MOS 681 NE 682 SE

			NO	1
CURRENT TO	JK	GSR	Me	r
8-24-2011	ACAD	T	18	S
0-24-2011		R	15	Ε

 WARNING STATEMENT This plot is the device's Record of Titls, and should be used only as a problem cours's Record of Titls, and should be used only and the statement of the statement of the statement effected by lateral movements of rivers or other bodies of water. Refer to the codotartil surveys for difficult survey, information.

# TOWNSHIP 18 SOUTH RANGE 15 EAST OF THE GILA AND SALT RIVER MERIDIAN, ARIZONA



SCALE in chains

WARNING STATEMENT plot is the Bureou's Record of Title, and should be used as graphic display of the township survey data. Rechereon do not reflect title shanges which may have been record to the disclosed should be the state of the rol but codomical surveys for afficial survey information. STATUS OF PUBLIC DOMAIN LAND AND MINERAL TITLES

MTP SUPPL SECS 25,36

 INDEX TO SECREGATED TRACTS

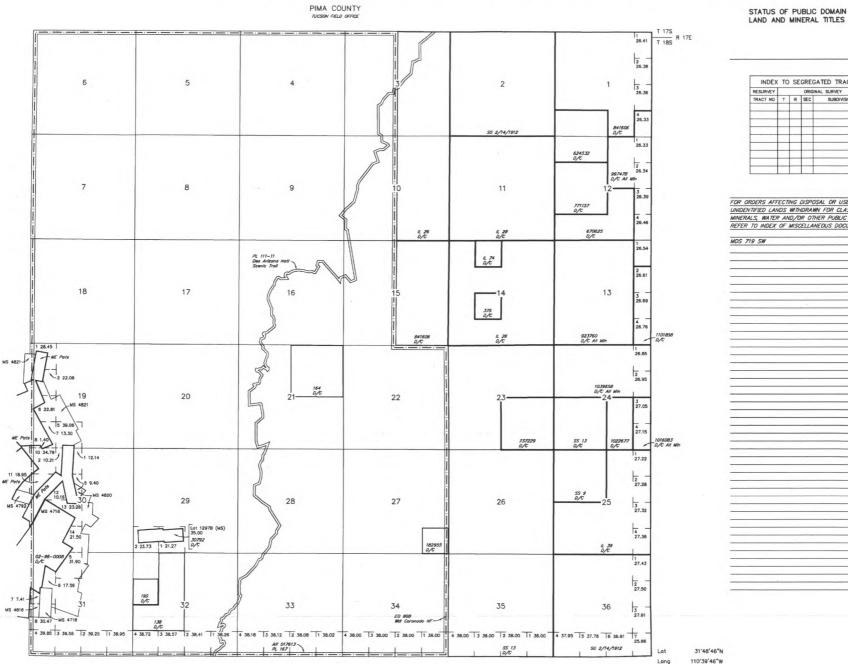
 RESURVEY
 ORIONAL SURVEY

 TRACT NO
 T
 R
 SEC
 SUBDIVISION



			NO 3
Г	CURRENT TO	JK	GSR Mer
Γ	8-24-2011	ACAD	T18_S
L	8-24-2011		R 15 E

#### TOWNSHIP 18 SOUTH RANGE 16 EAST OF THE GILA AND SALT RIVER MERIDIAN. ARIZONA



LAND AND MINERAL TITLES

INDEX TO SEGREGATED TRACTS RESURVEY ORIGINAL SURVEY R SEC TRACT NO SUBDIVISION 

FOR ORDERS AFFECTING DISPOSAL OR USE OF UNIDENTIFIED LANDS WITHDRAWN FOR CLASSIFICATION, MINERALS, WATER AND/OR OTHER PUBLIC PURPOSES, REFER TO INDEX OF MISCELLANEOUS DOCUMENTS

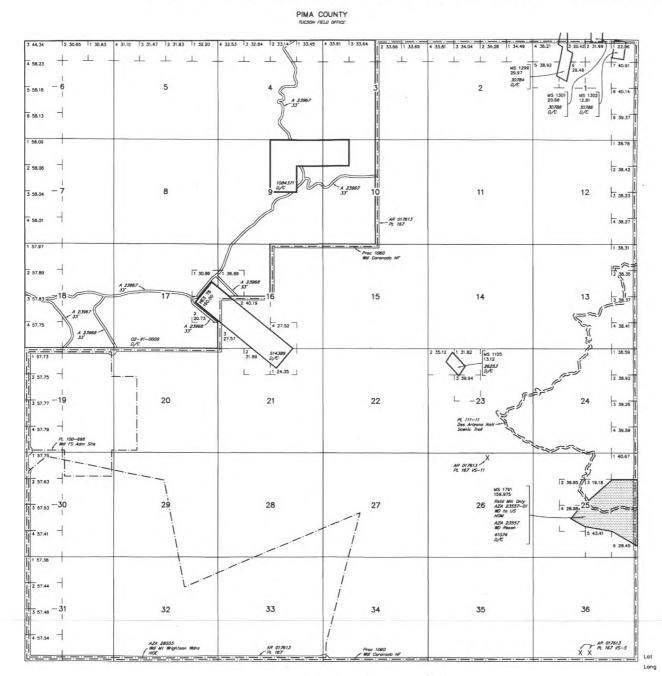
CURRENT TO

SCALE in choins

WARNING STATEMENT Interpret to the MARGING STATEMENT This plot to the Bureau's Record of Tills, and should be used only as a graphic display of the Ioanship survey data. Rec-ords heredo do not reflect tills change which may have been effected by lateral movements of rivers or other baddes of veter Refer to the codistral surveys for afficial and the second states.

GSR Mer NW T\_\_\_\_18\_S ACAD 8-24-2010 R\_ 16 E

# TOWNSHIP 19 SOUTH RANGE 15 EAST OF THE GILA AND SALT RIVER MERIDIAN, ARIZONA



STATUS OF PUBLIC DOMAIN LAND AND MINERAL TITLES AND ACQUIRED LANDS

RESURVEY		ORIGINAL SURVEY				
TRACT NO	T	R	SEC	SUBDIVISION		
	_	-				
	-	-	++			
	-	-	++			

NIDENTIFIED LANDS WITHDRAWN FOR CLASSIF			
MINERALS, WATER AND/OR OTHER PUBLIC PURPOSES,			
REFER TO INDEX OF MISCELLANEOUS DOCUMENTS.			
DS 683 NE			
684 SE			
001 02			
	_		
	_		
	_		
	_		
	-		

31'43'54"N

This plot is the Bureau's Record of This plot is the Bureau's Record of This, and anould be used only as a graphic display of the toenship survey data. Reords hareon do not reflect tills changes which may have been effected by lateral movements of rivers or other bodies of wal Refer to the codatril survey for afflatt. 110'45'00"W

 CURRENT TO
 NW
 GSR Mer

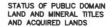
 4-12-2016
 ACAD
 T
 19 S

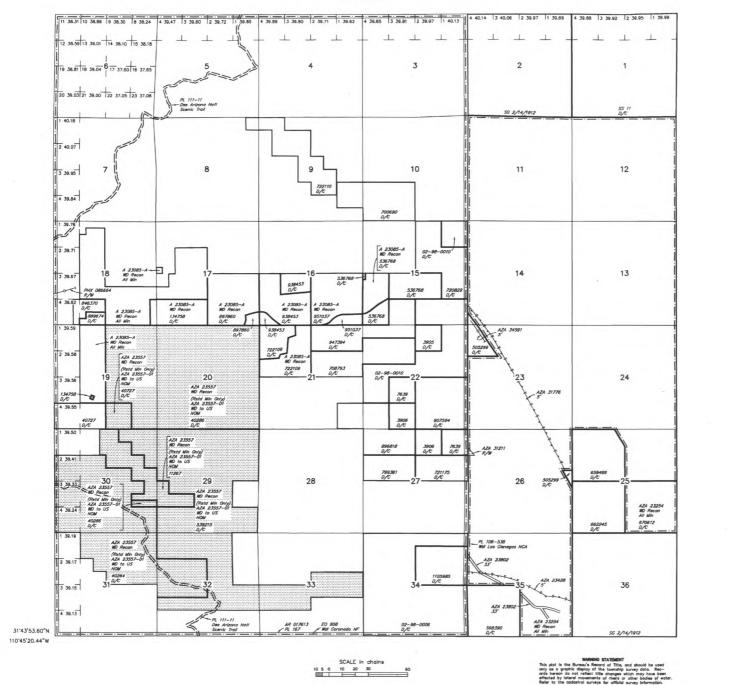
 R
 15 E

SCALE in chains 

# TOWNSHIP 19 SOUTH RANGE 16 EAST OF THE GILA AND SALT RIVER MERIDIAN, ARIZONA

PIMA COUNTY





Lat

Long

INDEX TO SEGREGATED TRACTS

RESURVEY			ORIGINA	AL SURVEY
RACT NO	T	R	SEC	SUBDIVISION
_				
	-	-		
	-	-	++	
-	-	-		

FOR ORDERS AFFECTING DISPOSAL OR USE OF UNIDENTIFIED LANDS WITHORAWN FOR CLASSIFICATION, MINERALS, WATER AND/OR OTHER PUBLIC PURPOSES, REFER TO INDEX OF MISCELLANEOUS DOCUMENTS.

